

THE REPUBLIC OF THE UNION OF MYANMAR

The 2014 Myanmar Population and Housing Census

Rakhine State

Census Report Volume 3 - K





Department of Population

Ministry of Immigration and Population

May 2015



The 2014 Myanmar Population and Housing Census

Rakhine State Report

Census Report Volume 3 – K

For more information contact:

Department of Population

Ministry of Immigration and Population

Office No. 48

Nay Pyi Taw

Tel: +95 67 431 062

www.dop.gov.mm

May, 2015

Figure 1: Map of Myanmar by States, Regions and Districts

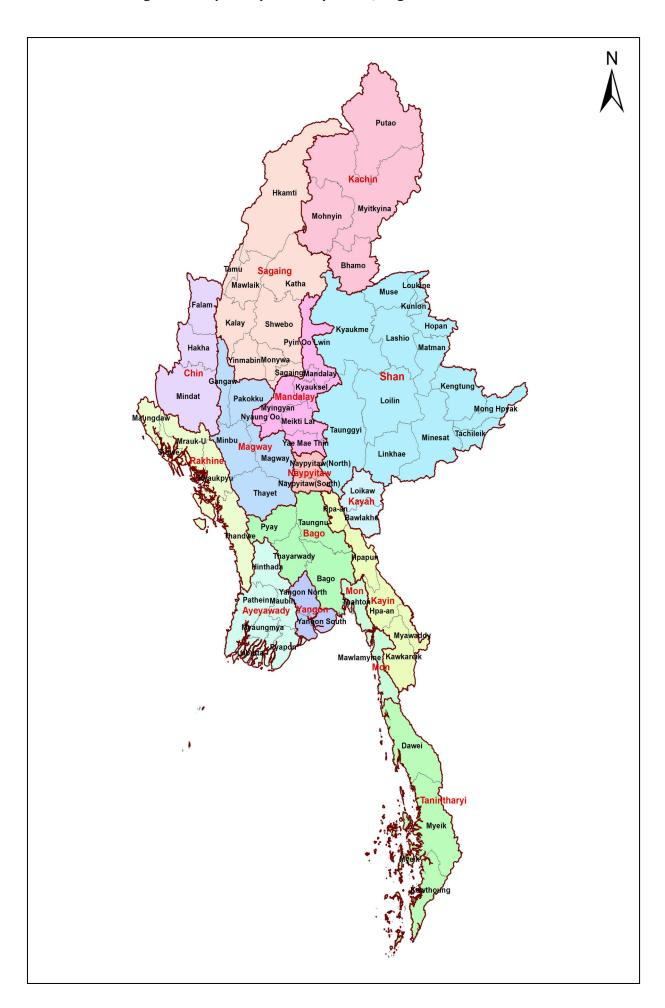


Figure 2: Map of Rakhine State by Districts and Townships



Foreword

The 2014 Myanmar Population and Housing Census (2014 MPHC) was conducted from 29th March to 10th April 2014 on a *de facto* basis. The successful planning and implementation of the census activities, followed by the timely release of the provisional results in August 2014, and now the main results in May 2015, is a clear testimony of the Government's resolve to publish all information collected from respondents in accordance with the Population and Housing Census Law No. 19 of 2013. It is now my hope that the main results, both Union and each of the State and Region reports, will be interpreted correctly and will effectively inform the planning and decision-making processes in our quest for national and sub-national development.

The census structures put in place, including the Central Census Commission, Census Committees and officers at the State/Region, District and Township Levels, and the International Technical Advisory Board (ITAB), a group of 15 experts from different countries and institutions involved in censuses and statistics internationally, provided the requisite administrative and technical inputs for the implementation of the census. The technical support and our strong desire to follow international standards affirmed our commitment to strict adherence to the guidelines and recommendations, which form part of international best practices for census taking.

This Main Census Report – Rakhine State Report (Census Report Volume 3-K) is one of the 15 publications which fall under the third series of census reports to be released from the 2014 MPHC. It contains detailed information for Rakhine State on demographic and socio-economic characteristics of the population and households at the State/Region, District and Township level. The Union information is presented in Census Volume 2, while data for the 15 States and Regions are in their respective reports, all under Census Volume 3. The initial analysis indicates that generally the 2014 MPHC data are complete and accurate at the Union level. However, census enumeration did not cover some population groups in the northern parts of Rakhine State and in a few areas of Kachin State. In parts of Hpa Pun Township in Kayin State, only the total number of households and population by sex were submitted to the Census Office. This non-enumeration affected the Union report and the reports of the three respective States, in particular Rakhine State. The Government, with support from UNFPA, minimised the impact of these incidences as much as possible and estimated the population missed in these areas. The estimates and the methodology used for estimation of the population not counted in Rakhine State are provided in section 1.3 of this report.

On behalf of the Government, I express our gratitude to UNFPA and the development partners, namely Australia, Finland, Germany, Italy, Norway, Sweden, Switzerland, the United Kingdom and the United States of America, for their generous contributions. Their financial, technical and logistical support was critical to the success of our census. They provided useful advice and contributed immensely to various activities, including technical assistance, equipment and materials, printing of questionnaires, training of trainers and enumerators/supervisors, publicity materials and scanning of questionnaires, amongst other activities.

We are greatly indebted to the President of the Republic of the Union of Myanmar, H.E. U Thein Sein, and the Patron of the Central Census Commission, the Vice President of the Republic of the Union of Myanmar, H.E. Dr. Sai Mauk Kham, for their valuable guidance in the census process. Also to be acknowledged are the Chief Ministers in each State and Region who steered the census operations in their areas together with State/Region Directors of Immigration and National Registration, and members

of the Central Census Commission and Census Committees at every administrative level who worked tirelessly to support the census process. Our gratitude also goes to the technical teams at the Department of Population and UNFPA who worked around the clock to ensure that the census was implemented according to the planned timeline, and that all the reports and guidelines were produced and delivered on time. Special appreciation goes to the enumerators, supervisors and trainers who were mainly from the various ministries and other institutions.

Finally, I would like to thank all Myanmar people for their cooperation during the enumeration in particular, and support to the census process in general. I would like to reiterate our promise that the census records are strictly confidential and are being handled with the utmost care, and that they will be used for purposes of statistical compilation only.

H.E. U Khin Yi,

Minister of Immigration and Population

The Republic of the Union of Myanmar

Table of Contents

| Forew | ord | iii |
|---------|---|------|
| List of | Statistical Tables | vi |
| List of | Figures | viii |
| List of | Acronyms and Abbreviations | ix |
| Rakhir | ne State Figures at a Glance | 1 |
| 1. | Introduction | 5 |
| 1.1. | Preamble | 5 |
| 1.2. | The 2014 Population and Housing Census | 5 |
| 1.2.1. | The Management and Planning | 5 |
| 1.2.2. | Enumeration Area Mapping | 6 |
| 1.2.3. | Development of Questionnaires and Manuals | 6 |
| 1.2.4. | Recruitment and Training | 6 |
| 1.2.5. | Census Enumeration | 7 |
| 1.2.6. | Data Processing | 7 |
| 1.2.7. | Independent Observation Mission | 7 |
| 1.2.8. | Provisional Results | 8 |
| 1.3. | Estimation of the population not counted in Rakhine State | 8 |
| 1.4. | Quality Assurances to improve data quality | 9 |
| 2. | Summary of the Main Results | 11 |
| 2.1. | Population of Myanmar and Rakhine State | 11 |
| 2.2. | Size and Change of Population in Rakhine State | 12 |
| 2.3. | Population Density | 12 |
| 2.4. | Population by Urban and Rural area | 13 |
| 2.5. | Population by Sex | 13 |
| 2.6. | Population Age-sex Pyramid for Rakhine State | 13 |
| 2.7. | Births and Childhood Deaths | 14 |
| 3. | Statistical Tables | 15 |
| Annex | 1: Questionnaire | 155 |
| Annex | c 2: Definitions and Concepts | 160 |
| Refere | ences | 165 |

List of Statistical Tables

| Table Number | Description |
|-----------------|--|
| | SERIES A: DEMOGRAPHIC CHARACTERISTICS |
| A-1 | Population by household type, sex and sex ratio by urban and rural (State, District, Township) |
| A-2 | Conventional households by sex of the head, percent of female headed households, population by type of household and mean household size (State, District, Township) |
| A-3 | Population by urban/rural and sex; sex ratio and percent of population urban (State, District, Township) |
| A-4 | Population by urban/rural, sex and single years of age (State) |
| A-5 | Population by urban/rural, sex and 5-year age groups (State, District) |
| A-6 | Population by selected age-groups and dependency ratios by urban and rural (State, District, Township) |
| A-7 | Conventional households by size of the household (State, District, Township) |
| | SERIES B: SOCIAL CHARACTERISTICS |
| B-1 | Population in conventional households by relationship to the head of household and sex (State, District) |
| B-2 | Population in conventional households and institutions aged 10 years and over by marital status, 5-year age group and sex (State) |
| B-3 | Population aged 15 years and over by marital status, district, township and sex (State, District, Township) |
| | SERIES C: MIGRATION |
| C-1 | Former conventional household members living abroad by country of residence, District of reporting household and sex (State, District) |
| C-2 | Former conventional household members living abroad by country of residence, sex and duration of residence abroad (State) |
| | SERIES D: EDUCATION |
| D-1 | Population in conventional households 5 years and over, by sex, literacy and age group (State, District) |
| D-2 | Population in conventional households 15 years and over, by sex, literacy and urban/rural (State, District, Township) |
| D-3 | Population in conventional households 5 years and over by sex, school/college attendance and age (State, District) |
| D-4 | Population in conventional households 5 - 29 years, by sex, school/college attendance (State, District, Township) |
| D-5a | Population 5 years and over (including institutions) by highest level of education completed, sex and special age group - urban and rural (State) |
| D-5b | Population 5 years and over (including institutions) by highest level of education completed, sex and special age group – urban (State) |
| D-5c | Population 5 years and over (including institutions) by highest level of education completed, sex and special age group – rural (State) |

| Table Number | Description |
|-----------------|---|
| D-6a | Population 25 years and over by highest level of education completed and sex (both households and institutions) (State, District, Township) |
| D-6b | Population 25 years and over in conventional households by highest level of education completed and sex (State, District, Township) |
| D-6c | Population 25 years and over in institutions by highest level of education completed and sex (State, District, Township) |
| | SERIES E: ECONOMIC ACTIVITY |
| E-1a | Population 10 years and over by usual activity status, labour force participation rate, unemployment rate and employment to population ratio by sex and age group (State) |
| E-1b | Population 10 years and over by usual activity status, labour force participation rate, unemployment rate and employment to population ratio by sex and age group - urban (State) |
| E-1c | Population 10 years and over by usual activity status, labour force participation rate, unemployment rate and employment to population ratio by sex and age group - rural (State) |
| E-2 | Population 10 years and over by usual activity status and sex (State, District, Township) |
| | SERIES F: BIRTHS AND CHILDHOOD DEATHS |
| F-1 | Women in conventional households aged 15 - 54 by children ever born to ever-married women and children dead, by age of mother (State, District) |
| F-2 | Women in conventional households aged 15 - 49 by number of live births in the last 12 months for ever-married women and number of those newly borns who have died, by age of mother (State, District) |
| | SERIES G: IDENTITY CARDS |
| G-1 | Population 10 years and over by type of identity card and age group (State) |
| G-2 | Population 10 years and over by type of identity card and Urban/Rural (State, District, Township) |
| | SERIES H: DISABILITY |
| H-1 | Population in conventional households and institutions by disability prevalence rate, type of disability, sex and age group (State) |
| H-2 | Population (conventional households and institutions) by disability prevalence rate, type of disability and sex (State, District, Township) |
| | SERIES I: HOUSING CONDITIONS |
| I-1 | Conventional households by type of housing unit (State, District, Township) |
| I-2 | Conventional households by type of ownership of housing unit (State, District, Township) |
| I-3 | Conventional households by type of toilet (State, District, Township) |
| I-4a | Conventional households by main construction material for the roof (State, District, Township) |
| I-4b | Conventional households by main construction material for the external walls (State, District, Township) |

| Table Number | Description |
|-----------------|--|
| I-4c | Conventional households by main construction material for the floors (State, District, Township) |
| | SERIES J: HOUSEHOLD AMENITIES |
| J-1 | Conventional households by main source of lighting (State, District, Township) |
| J-2 | Conventional households by source of water for drinking (State, District, Township) |
| J-3 | Conventional households by source of water for non-drinking use (State, District, Township) |
| J-4 | Conventional households by main type of cooking fuel (State, District, Township) |
| J-5 | Conventional households by availability of communication and related amenities (State, District, Township) |
| J-6 | Conventional households by availability of transportation items (State, District, Township) |

List of Figures

Figure 1: Map of Myanmar by States, Regions and Districts

Figure 2: Map of Rakhine State by Districts and Townships

Figure 3: Proportion of the population of each State/Region as a percent of the country

Figure 4: Population Pyramid, Rakhine State, 2014

Figure 5: Population Pyramid, Myanmar, 2014

List of Acronyms and Abbreviations

ASEAN Association of Southeast Asian Nations

DOP Department of Population

EA Enumeration Area

GAD General Administration Department

ICPD International Conference on Population and Development

ICR Intelligent Character Recognition

ILO International Labour Organization

IMR Infant Mortality Rate

KFI Key-in From Image

KIO Kachin Independence Organisation

MDG Millennium Development Goals

MPHC Myanmar Population and Housing Census

NGO Non-governmental Organisations

OMR Optical Mark Recognition/Readers

TFR Total Fertility Rate

UNFPA United Nations Population Fund

The 2014 Myanmar Population and Housing Census

Rakhine State Figures at a Glance¹

| Number of Districts | 5 |
|--|--------------------------|
| Number of Townships/Sub-townships | 20 |
| | |
| Total Population | 3,188,807 ² |
| Population Male | 1,526,402 (47.87%) |
| Population Female | 1,662,405 (52.13%) |
| Percentage of urban population | 17.0% |
| Area (Km2) | 36,778.1 |
| Population density (per Km2) | 86.7 |
| Median age | 26.0 |
| | |
| Number of private households | 459,772 |
| Percentage of households urban | 15.8% |
| Percentage of female headed households | 23.2% |
| Mean household size | 4.4 |
| | |
| Percentage of population by age group | |
| Children (0 – 14 years) | 31.1% |
| Economically productive (15 – 64 years) | 62.2% |
| Elderly population (65+ years) | 6.7% |
| | |
| Dependency ratios | |
| Total dependency ratio | 60.7 |
| Child dependency ratio | 50.0 |
| Old dependency ratio | 10.7 |
| | |
| Ageing index | 21.4 |
| | |
| Sex ratio | 92 males per 100 females |
| | |
| Literacy rate (persons aged 15 years and over) | 84.7% |
| Male | 92.2% |
| Female | 78.7% |
| | |

¹The total population figures and population density presented in this report include the population that is estimated not to have been counted in the census. However, the other indicators are based on information collected from households that were enumerated during the census.

² The total population includes both the enumerated population and the estimated population that was not counted during the Census. The estimated population is presented in Table 1.

| People with disability | Number | Number Percent | | | |
|--|------------|----------------|------------|--|--|
| Any form of disability | 112,179 | 5.3 | | | |
| Walking | 49,980 | 2.4 | | | |
| Seeing | 65,576 3.1 | | | | |
| Hearing | 40,660 | 1.9 | | | |
| Intellectual/mental | 54,550 | 2.6 | | | |
| | | | | | |
| Type of Identity Card (persons aged 10 years and over) | Number | Percent | | | |
| Citizenship Scrutiny | 1,018,963 | 60.3 | | | |
| Associate Scrutiny | 576 | Less tha | n 0.1% | | |
| Naturalised Scrutiny | 4,500 | 0.3 | | | |
| National Registration | 9,895 | 0.6 | | | |
| Religious | 7,543 | 0.4 | | | |
| Temporary Registration | 10,351 | 0.6 | | | |
| Foreign Registration | 170 | Less tha | n 0.1% | | |
| Foreign Passport | 1,968 | 0.1 | . 1 | | |
| None | 637,026 | 37.7 | | | |
| | | | | | |
| Labour force participation | Both sexes | Male | Female | | |
| Age 10 and over | 48.7% | 68.3% | 31.7% | | |
| Age 15 and over | 55.4% | 79.3% | 35.4% | | |
| Age 15 – 64 | 58.8% | 83.2% | 38.1% | | |
| | | | | | |
| Unemployment rate | Both sexes | Male | Female | | |
| Age 10 and over | 10.9% | 9.5% | 13.5% | | |
| Age 15 and over | 10.1% | 8.8% | 12.5% | | |
| Age 15 – 64 | 10.4% | 9.1% | 12.8% | | |
| | | | | | |
| Employment to population ratio | Both sexes | Male | Female | | |
| Age 10 and over | 43.4% | 61.8% | 27.5% | | |
| Age 15 and over | 49.8% | 72.4% | 31.0% | | |
| Age 15 – 64 | 52.6% | 75.6% | 33.2% | | |
| | | | | | |
| Ownership of housing unit (Tenure) | | | | | |
| Owner | 91.0% | | | | |
| Renter | 2.8% | | | | |
| Provided free (individually) | 2.9% | | | | |
| Government quarters | 2.7% | | | | |
| Private company quarters | 0.2% | 0.2% | | | |
| Other | 0.4% | | | | |
| | | | | | |

| Material for housing | Wall | Floor | Roof | | | |
|------------------------------------|-----------|-------|-------|--|--|--|
| Dhani/Theke/In leaf | 7.9% | - | 71.9% | | | |
| Bamboo | 59.4% | 34.6% | 0.6% | | | |
| Earth | 0.1% | 0.8% | - | | | |
| Wood | 27.4% | 60.4% | 0.1% | | | |
| Corrugated sheet | 0.3% | - | 26.8% | | | |
| Tile/Brick/Concrete | 4.5% | 3.6% | 0.4% | | | |
| Other | 0.4% | 0.6% | 0.2% | | | |
| | | | | | | |
| Main source of energy for cooking | | | | | | |
| Electricity | 1.4% | | , | | | |
| LPG | Less than | 0.1% | | | | |
| Kerosene | 1.0% | | ' | | | |
| Biogas | Less than | 0.1% | | | | |
| Firewood | 88.9% | | | | | |
| Charcoal | 7.7% | | | | | |
| Coal | 0.3% | | | | | |
| Other | 0.7% | | | | | |
| | | | | | | |
| Main source of energy for lighting | | | | | | |
| Electricity | 12.8% | 12.8% | | | | |
| Kerosene | 11.8% | | | | | |
| Candle | 59.0% | | | | | |
| Battery | 3.8% | 3.8% | | | | |
| Generator (private) | 8.9% | 8.9% | | | | |
| Water mill (private) | 0.2% | 0.2% | | | | |
| Solar system/energy | 3.2% | 3.2% | | | | |
| Other | 0.3% | 0.3% | | | | |
| | | | | | | |
| Main source of drinking water | | | | | | |
| Tap water/piped | 5.0% | 5.0% | | | | |
| Tube well, borehole | 3.4% | 3.4% | | | | |
| Protected well/spring | 28.6% | | | | | |
| Bottled /purifier water | 0.8% | | | | | |
| TOTAL Improved | 37.8% | | | | | |
| Unprotected well/spring | 5.5% | | | | | |
| Pool/pond/lake | 50.3% | | | | | |
| River/stream/canal | 3.9% | 3.9% | | | | |
| Waterfall/rainwater | 1.8% | 1.8% | | | | |
| Other | 0.7% | 0.7% | | | | |
| TOTAL Unimproved | 62.2% | 62.2% | | | | |
| | | | | | | |
| | | | | | | |

| Main source of water for non-drinking use | | |
|---|----------------|--|
| Tap water/piped | 6.1% | |
| Tube well, borehole | 4.4% | |
| Protected well/spring | 24.9% | |
| Unprotected well/spring | 5.5% | |
| Pool/pond/lake | 49.8% | |
| River/stream/canal | 6.8% | |
| Waterfall/rainwater | 1.8% | |
| Bottled/purifier water | Less than 0.1% | |
| Other | 0.7% | |
| | | |
| Type of toilet | | |
| Flush | 0.6% | |
| Water seal (Improved pit latrine) | 31.2% | |
| Total Improved Sanitation | 31.8% | |
| Pit (Traditional pit latrine) | 1.4% | |
| Bucket (Surface latrine) | 2.9% | |
| Other | 1.0% | |
| None | 62.9% | |
| | | |
| Availability of communication amenities | | |
| Radio | 30.9% | |
| Television | 22.1% | |
| Landline phone | 2.8% | |
| Mobile phone | 15.8% | |
| Computer | 1.2% | |
| Internet at home | 2.2% | |
| % with none of the items | 55.2% | |
| % with all of the items | 0.2% | |
| | | |
| Availability of Transportation equipment | | |
| Car/Truck/Van | 0.5% | |
| Motorcycle/ Moped | 11.9% | |
| Bicycle | 14.9% | |
| 4-Wheel tractor | 0.6% | |
| Canoe/Boat | 3.7% | |
| Motor boat | 5.5% | |
| Cart (bullock) | 16.2% | |

1. Introduction

1.1. Preamble

In April 2014, the Government of the Republic of the Union of Myanmar conducted its latest census after more than three decades without a Population and Housing Census. Population censuses were regularly conducted in Myanmar during the colonial era. In the post-independence period, comprehensive population and housing censuses were successfully undertaken in 1973, 1983 and most recently in April 2014. Despite the absence of censuses, several household based surveys such as Fertility and Reproductive Health Surveys, Family and Youth Surveys, Population Changes and Fertility Surveys, among others have regularly been carried out to guide programming and policy development in the country.

Censuses are an important source of benchmark information on the characteristics of the population and households in every country. One unique feature of a census is its ability to provide information down to the lowest administrative level. Such information is vital for planning and evidence based decision-making at every level. Additional data uses include allocation of national resources; the review of administrative boundaries; the positioning of social infrastructures such as schools, health facilities, and roads; and research. In addition, a census provides a rich source of data for monitoring national and international development initiatives, including national development plans, the Millennium Development Goals (MDG), and the International Conference on Population and Development (ICPD). This meant it was imperative for Myanmar to conduct the 2014 Population and Housing Census (2014 MPHC).

The 2014 MPHC results are being released in three phases comprising several publications. Phase one was the publishing and launch of the provisional results (Census Volume 1) in August 2014. Phase two is the publishing and launch of the main results in May 2015, comprising two series of publications: Census Volume 2, which contains detailed information at the Union and State/Region levels, and Census Volume 3, which includes a report for each of the 15 States and Regions in Myanmar. The publication of main census results that require manual coding and further consultations is planned for early 2016. Phase three of the publications will be the thematic analysis reports on the numerous themes covered in the census.

The present report is one of the 15 State and Region specific reports of the Census Volume 3 publications. This report contains the main results for Rakhine State.

The definitions of terms and concepts used in this publication and in the census process are contained in the Glossary of Annex 2.

1.2. The 2014 Population and Housing Census

1.2.1. The Management and Planning

The Department of Population (DoP) in the Ministry of Immigration and Population is responsible for the management, planning and implementation of the 2014 MPHC. The Population and Housing Census Law No. 19 of 2013 mandated DoP to collect information during censuses from every person, household and/or establishment. Through the Law, census committees and offices were created to facilitate the successful implementation of the planned census activities at every administrative level in the country. At the State and Region level the Chief Minister, as chairperson of the State/Region Census Committee, was responsible for the implementation of all census activities.

Planning for the census started in 2011 with assessments of the main components of the entire census taking process. Assessments were undertaken in mapping, data processing, risks associated with census taking, resource requirements, questionnaire development, communication publicity and advocacy, and

lastly, analysis, publication and dissemination of results. These assessments were used to compile the Census Project Document, which guided the implementation of the entire census process.

1.2.2. Enumeration Area Mapping

The process of preparing census enumeration area (EA) maps³ began in June 2012. Township Immigration Officers who prepared the maps were trained on the objectives of the census, the roles of maps in the census process, concepts of sketching maps at Township and ward/village tract levels, and plotting new landmark features on the maps. After concatenating all the topographical sheets that make up the entire country, maps of each of the 330 Townships were printed and distributed to the respective Township Immigration field offices. The Township Immigration Officers then collected information on the total number of households and the population of institutions in each ward and village tract. The information was used to delineate enumeration areas where each enumerator was to be assigned. Maps were drawn for over 16,000 village tracts and wards. In total, 81,750 enumeration areas were identified, covering almost the entire country. In a few areas in Shan, Kachin and Kayin States, it was not possible to prepare maps using this methodology; instead sketch maps were prepared using satellite imagery.

1.2.3. Development of Questionnaires and Manuals

The development of census questionnaires and field instruction manuals started in July 2012. The process took into account data needs in the country based on consultations with data users, the Principles and Recommendations of the 2010 Round of Population and Housing Censuses, and past experiences of censuses in Myanmar and the ASEAN region.

A household questionnaire was designed to ascertain the number of persons in conventional households on 29th March 2014 (Census Night) and to collect demographic, social and economic data. Questions on housing conditions and amenities were also included in the questionnaire. Questions on former household members living outside Myanmar and household members who had died during the 12 months before Census Night were also included. In total, the questionnaire contained 41 questions (Annex 1).

An institution questionnaire containing 11 questions, which were selected from the household questionnaire, was used to collect data on persons in institutions such as hospitals, hotels, prisons, monasteries and boarding schools, as well as the floating population, which included out-door sleepers and those who were at the sea-ports on Census Night.

1.2.4. Recruitment and Training

Almost all field census personnel were teachers, recruited by the Ministry of Education and Township Census Committees. The assignment of enumerators to the areas where they were to collect data was mostly based on the ability to speak the local language and familiarity with local communities.

Training of field personnel was cascaded into four levels. A team of experts in census and survey implementation was drawn from UNFPA, the Australia Bureau of Statistics, the Registrar and Census Commissioner's Office in India, DRS Ltd, the Department of Population (DoP) and the Department of Social Welfare. The team reviewed the training materials and developed a comprehensive training programme. The team trained core trainers, who were primarily from the Ministry of Immigration and Population and the DoP. The core trainers trained the master trainers who were mainly from universities and other government departments. The master trainers then conducted similar trainings for a team of carefully selected District trainers. These were senior teachers at the State/Region and District levels. The District trainers then proceeded to train Supervisors and Enumerators at each Township headquarters.

³ An enumeration area map was drawn down to the ward level in urban areas and to the village tract level in rural areas to guide census enumeration. An EA map shows clear boundaries of the area to be covered by one enumerator. It had the positions of all structures, households and their positions.

All cadres of personnel were trained for five days. For Supervisors an additional day was added to take them through their roles, field operations, re-interviews, checking for errors in completed questionnaires, and communication and management skills.

1.2.5. Census Enumeration

The enumerators and supervisors reported to their respective EAs at least two days before the start of the census. The days before the start of the enumeration were used to identify enumeration area boundaries, check structures and households within each EA, and update information on EA maps and structure listing forms in instances where this was necessary.

The census enumeration aimed to count all persons who were within the borders of Myanmar on the night of 29th March 2014 (Census Night). To achieve this, Township Census Officers, with support from the committees, made arrangements to ensure that the enumeration of the population in the three key institutions (hotels, hospitals and police/prison cells) was undertaken on Census Night. The enumeration of the population was satisfactorily completed in almost all States and Regions within the planned 12 days.

Enumeration started in the first week of March, earlier than the rest of the country, in three areas of Puta-O District (Kachin State), Mine Lar Township (Shan State) and Co Co Island (Yangon Region). This was due to a special request by community leaders because of harsh weather conditions, limited access to certain areas and transportation challenges. In Wa Self-Administered Division, the training of personnel was conducted earlier, but data collection took place at the same time as the rest of the country.

There were, however, challenges in conducting the enumeration in some parts of northern Rakhine State and in certain villages in Kachin State, controlled by the Kachin Independence Organisation (KIO). In addition, enumeration did not take place in a few village tracts of Hpa Pun Township in Kayin State.

1.2.6. Data Processing

Data processing is a crucial and integral part of post-enumeration census activities. Specifically, it involves data capture, coding, editing, and analysis. The 2014 MPHC took full advantage of advances in technological developments in the implementation of data processing. While a variety of methods are available for capturing data of population and housing censuses, DoP opted for the Optical Mark Reader/Intelligent Character Recognition/Key-in from Image (OMR/ICR/KFI) scanning technology after intensive evaluation.

Census questionnaires were specially designed to be scannable and easy to handle. Enumerators were intensively trained in recording the data correctly onto these questionnaires in order to ensure accuracy, thus enhancing the efficiency of the scanning system. This allowed the questionnaires to be processed more quickly and with fewer staff compared to what would have been required if other options had been used. The scanning system functioned well, and by early October 2014 all the estimated 11.5 million forms had been captured.

1.2.7. Independent Observation Mission

An independent team of international and national observers carried out an observation mission of the enumeration in all the States and Regions. The objectives of the observation mission were to: a) document the census process, particularly the way in which data were collected in selected Townships and Enumeration Areas; b) provide feedback to the Government during and after the enumeration; c) objectively assess the exercise against international standards and national legislation; and d) document lessons learned and good practices to improve the Government's capacity to conduct future censuses.

The observers visited all the 15 States/Regions of Myanmar, 41 Districts (55% of the total), 121 Townships (37% of the total) and 901 Enumeration Areas (1.1% of the total). They observed 2,193 interviews across the country. At the end of the census enumeration, a report was published with the findings from the observation mission. This is available at: http://countryoffice.unfpa.org/myanmar and http://www.dop.gov.mm/.

1.2.8. Provisional Results

The 2014 MPHC provisional results were published and launched on 30 August 2014 by the Minister of Immigration and Population. The report presented the size of the population by sex at Union, State/Region, and in a few cases at District and Township levels. The provisional results publications are available online at http://www.dop.gov.mm/ and http://www.dop.gov.mm/ and http://countryoffice.unfpa.org/myanmar/?publications

1.3. Estimation of the population not counted in Rakhine State

In parts of Rakhine State, members of some communities were not counted because they were not allowed to self-identify using a name that is not recognised by the Government. The Government made this decision in the interest of security and to avoid the possibility of violence occurring due to intercommunal tensions.

A review of information on the enumeration in Rakhine State showed that not every household or population in the three Districts of Maungdaw, Sittway and Myauk U were covered. A comparison of the enumeration data with the numbers compiled during the census mapping process provided a more coherent picture of all households in the entire Rakhine State. During the mapping of census enumeration areas, Township Immigration Officers drew sketch maps of each village tract and ward. The maps included every structure observed on the ground during the mapping exercise.

For each structure, the information collected included the number of males and females who lived in each household. The information collected from the mapping/structure listing process was consistent with the enumerated population in areas where complete enumeration took place in Rakhine State and in all areas in the country. The mapping and structure listing data can, therefore, be relied upon to estimate the population that was not counted in Rakhine State. Analysis shows that about 31 percent of the mapped population of Rakhine State was not counted in the census. At the national level, a comparison between mapping and enumeration data shows that the census enumeration figure was higher by 4 percent when compared to the information obtained from the mapping. This is because of intensive efforts by the enumerators and community support groups to cover all households and people in each EA during the enumeration period. When this national level factor was applied to the mapping data for the affected areas in Rakhine State, it was estimated that a population of 1,090,000 was likely not to have been counted during the enumeration. This population was therefore added to the overall census population as reported in the provisional results and also the main results in the Union and State/Region reports.

1.4. Quality Assurances to improve data quality⁴

The planning and implementation of the 2014 MPHC took into consideration a number of strategies and activities to ensure and improve the quality of the overall census process, particularly the quality of the data. These steps were to ensure that coverage was as complete as possible and that information given by the respondents, and transcribed by the field personnel, and the data captured at the Census Data Processing Centre was accurate. Some of the main strategies implemented included:

- a) Conducting assessments for each component of the census process and considering the use of the outcomes to accurately implement the respective census phases. This ensured that the best options available were selected and implemented at every stage of census operations. Assessments were carried out in components highlighted in 1.2.1 of this report.
- b) An International Technical Advisory Board (ITAB) was formed made up of renowned international experts on censuses. They critically reviewed each stage of the census implementation, providing ways of improving the quality of the process where appropriate, and in general giving valuable inputs at all stages. This review by such experienced international census experts ensured that correct methodologies and guidelines were adopted at each phase.
- c) Preparation of census EA maps by demarcating the entire country into small areas down to the lowest administrative units (Village Tracts and Wards). This ensured the widest coverage possible and avoided cases of omission or double counting during enumeration. The EAs were also useful to determine the exact numbers of personnel and quantities of materials required in each geographic area.
- d) Designing of the census questionnaires through field testing and consultative processes with government ministries/departments, development partners, universities and research institutions and other data users. In addition, United Nations guidelines and questionnaires in similar countries were referenced as much as possible. This ensured that the information collected from the census would be relevant to data users and conformed to international standards and guidelines.
- e) Preparation of field instruction manuals and training guides for training trainers (master and District), supervisors and enumerators. These materials standardised the training and data collection procedures throughout the country. The training guides integrated participatory learning methodologies, including building the inter-personal communication skills of the enumerators to improve their capacity to communicate with respondents and build trust and confidence in the census process. Experts in training were sourced from Census Offices in Australia and India, as well as from UNFPA and DRS Ltd. They supported the training of core trainers who went to the States and Regions to cascade training to field staff.
- f) Comprehensive pre-testing of the entire census processes and outcomes one year before the census; from mapping to data processing to tabulation of the results and to compilation of an evaluation report. The pilot census included testing the census methodology, data collection procedures and instruments, as well as evaluating risks that had been identified around certain aspects of the census. The results of the pilot census were used to improve and tighten up the schedule, timelines, process and management for the actual census. The pilot census also assessed the political risks that had been identified in the political risk analysis, the objective was to ascertain the possible effects such risks could have on the quality of data (in terms of the readiness of respondents to participate and respond to all questions).
- g) Preparing a broad census advocacy campaign, using appropriate channels in order to accurately inform the public about the census and to solicit their support. The campaign included consultations with national leaders, ethnic leaders, religious leaders and civil society organisations. The publicity campaign also brought on board national celebrities and used other channels for communication such

⁴ United Nations defines dimensions of quality in censuses as: relevance, completeness, timeliness, coherence, comparability, accessibility and accuracy.

- as the media, town hall meetings and posters in all parts of the country. To enable people in all areas to understand census messages, publicity materials were translated into different ethnic languages.
- h) Supervision and support by the Township Census Committee members and Community Support Groups in village tracts and wards to ensure all people were enumerated within their enumeration areas. The ratio of enumerators to supervisors was 4:1.
- i) Before enumeration began, all census EA maps and structure listing forms were updated to ensure that new households, who had moved in to an area after the drawing of EA maps, were captured before the census. The process also ensured that enumerators could plan their work within the census period. Two days were allocated for the updating process before the start of the enumeration, which greatly increased census coverage rates.
- j) Checking and verification of the completeness of coverage in every EA against the updated structure listing forms. This was done once the enumeration had been completed in every enumeration area and it was also completed at the village tract and ward level.
- k) Ensuring that all completed questionnaires and summary forms for every EA were accounted for and safely returned to the Census Data Processing Centre.
- I) Utilisation of the scanning technology for data capture, to minimise data operator errors and shorten the duration of the data capture process. This was to ensure timely release of results.
- m)Preparation and sharing of the data release calendar with all data users. This ensured that data users were aware of what census results would be available at which point in time.

Based on the strategies and controls implemented during the census process, initial analysis of data shows that the 2014 MPHC produced credible and good quality data, and coverage was reputable at the Union and State/Region levels except in Rakhine State. The results presented in this report are based on the enumerated population only. The estimated 1,090,000 million people not enumerated in Rakhine State are only reflected in Table 1 and the sections on population size and population density.

2. Summary of the Main Results

2.1. Population of Myanmar and Rakhine State

The 2014 MPHC shows that Myanmar had a total population of 51,486,253 persons as of 29 March 2014. Of these, 24,824,586 were males and 26,661,667 were females.

The total population⁵ for Rakhine State as of 29 March 2014 was 3,188,807 persons. Of these, 2,098,807 were enumerated in the census, while 1,090,000 were estimated not to have been counted during the census. Of the total population of Rakhine State, 1,526,402 were males and 1,662,405 were females. The total population of Rakhine State represents 6.2 percent of the total population of Myanmar. The distribution of the total population by State/Region and sex is provided in Table 1.

Table 1: Distribution of Population by State/Region and Sex⁶

| | To | Total population | | | | | |
|--------------------------|------------|------------------|------------|--|--|--|--|
| | Both sexes | Male | Female | | | | |
| UNION | 51,486,253 | 24,824,586 | 26,661,667 | | | | |
| UNION (enumerated) | 50,279,900 | 24,228,714 | 26,051,186 | | | | |
| UNION (not enumerated) | 1,206,353 | 595,872 | 610,481 | | | | |
| KACHIN | 1,689,441 | 878,384 | 811,057 | | | | |
| KACHIN (enumerated) | 1,642,841 | 855,353 | 787,488 | | | | |
| KACHIN (not enumerated) | 46,600 | 23,031 | 23,569 | | | | |
| KAYAH | 286,627 | 143,213 | 143,414 | | | | |
| KAYIN | 1,574,079 | 775,268 | 798,811 | | | | |
| KAYIN (enumerated) | 1,504,326 | 739,127 | 765,199 | | | | |
| KAYIN (not enumerated) | 69,753 | 36,141 | 33,612 | | | | |
| CHIN | 478,801 | 229,604 | 249,197 | | | | |
| SAGAING | 5,325,347 | 2,516,949 | 2,808,398 | | | | |
| TANINTHARYI | 1,408,401 | 700,619 | 707,782 | | | | |
| BAGO | 4,867,373 | 2,322,338 | 2,545,035 | | | | |
| MAGWAY | 3,917,055 | 1,813,974 | 2,103,081 | | | | |
| MANDALAY | 6,165,723 | 2,928,367 | 3,237,356 | | | | |
| MON | 2,054,393 | 987,392 | 1,067,001 | | | | |
| RAKHINE | 3,188,807 | 1,526,402 | 1,662,405 | | | | |
| RAKHINE (enumerated) | 2,098,807 | 989,702 | 1,109,105 | | | | |
| RAKHINE (not enumerated) | 1,090,000 | 536,700 | 553,300 | | | | |
| YANGON | 7,360,703 | 3,516,403 | 3,844,300 | | | | |
| SHAN | 5,824,432 | 2,910,710 | 2,913,722 | | | | |
| AYEYAWADY | 6,184,829 | 3,009,808 | 3,175,021 | | | | |
| NAY PYI TAW ⁷ | 1,160,242 | 565,155 | 595,087 | | | | |

⁵ The total population includes 2,098,807 people who were enumerated in the census and the estimated 1,090,000 people who were not enumerated in the census.

⁶ The numbers in blue provide estimates of people who were not enumerated in the census. The numbers in italics and bold provide the sum of the enumerated and the estimated population.

⁷ The numbers in this table do not include Myanmar people living outside the country at the time of the census, except those people who were working in Myanmar diplomatic missions abroad; this population of 972 people is included in the population figure for Nay Pyi Taw.

2.2. Size and Change of Population in Rakhine State

Since the 1973 Census, the population of Rakhine State has increased from 1,712,838 to 2,045,559 in the 1983 census and 3,188,807 in the Census of 2014. This means the population of Rakhine State has increased by about 56 percent between the 1983 and the 2014 Censuses. The population of Rakhine State ranks eighth in size when compared with other States and Regions in the country, behind Magway, Bago, Sagaing, Shan, Mandalay, Ayeyawady and Yangon (in that order). In terms of the proportion of the total population, the population of Rakhine State has slightly increased from 5.8 percent in 1983 to 6.2 percent in 2014. Figure 3 shows the proportion of each State and Region to the total population in the country.⁸

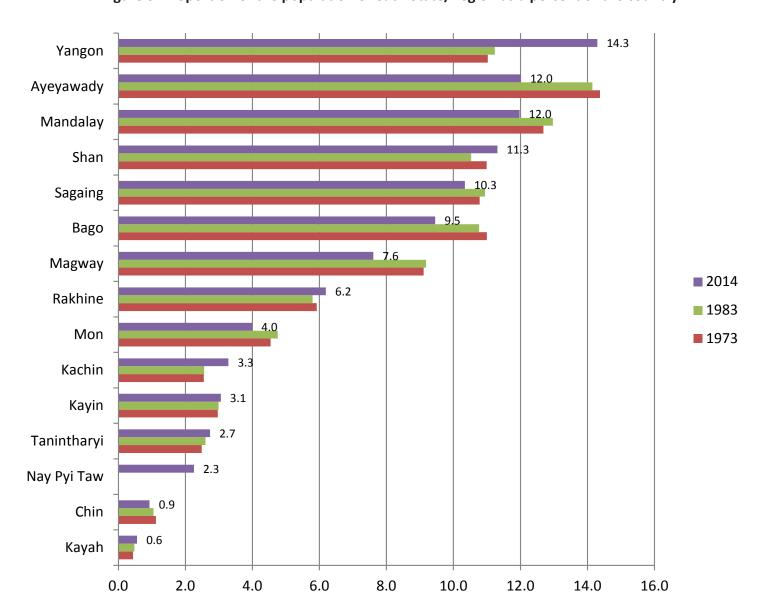


Figure 3: Proportion of the population of each State/Region as a percent of the country

2.3. Population Density

The population density of Rakhine State in March 2014 was 86.7 persons per square kilometre. This is higher than the Union level population density of 76 persons per square kilometre. It is the eighth most densely populated State/Region in the country. Yangon Region ranks first with 716 persons per square kilometre while Chin State is the least densely populated State with 13 persons per square kilometre. The population density of Rakhine State has increased from 47 persons per square kilometre in 1973 to 56 persons per square kilometre in 1983, to 86.7 persons per square kilometre in 2014.

⁸ The States/Regions have been arranged in descending order of the proportion of the total population for 2014.

2.4. Population by Urban and Rural area

The Census results show that for every 100 persons in Rakhine State, 83 persons live in rural areas while 17 persons live in areas that are classified as urban by the GAD. At the Union level, 70 percent of the total population live in rural areas while 30 percent live in urban areas. Rakhine State has the third lowest proportion of its population living in urban areas in the country, after Ayeyawady (14 percent) and Magway (15 percent). The proportion of the urban population of the total population of Rakhine is the same as Sagaing Region at 17 percent.

2.5. Population by Sex

The population of females in Rakhine State exceeds the population of males by 136,003. The sex ratio of the population (number of males for every 100 females) is 92, which is slightly lower than the Union level sex ratio of 93 males for every 100 females. Magway has the lowest sex ratio at 86, while Kachin has the highest sex ratio at 108.

2.6. Population Age-sex Pyramid for Rakhine State⁹

The population pyramid for Rakhine State in 2014 has a narrow base, which is similar to the pyramids of most of the other States/Regions in the country. It illustrates declining birth-rates, with a bulge between the ages of 5 and 19. The proportion of the population substantially declines from age 20 and above. This may reflect a huge out migration or other factors. This phenomenon requires further exploration to explain the possible factors for this reduction.

Figures 4 and 5 illustrate the differences between the shapes of the population pyramids and the age-sex structure of the population of Rakhine State and the Union, respectively.

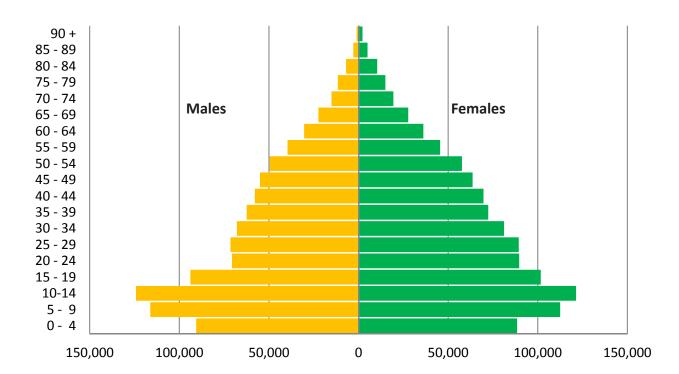
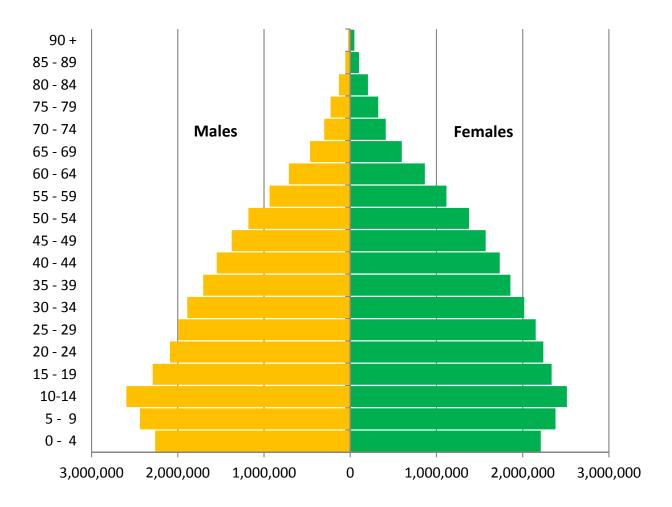


Figure 4: Population Pyramid, Rakhine State, 2014

⁹The pyramid represents only the population that was enumerated in the census.

Figure 5: Population Pyramid, Myanmar, 2014



2.7. Births and Childhood Deaths

There were 559,208 women aged 15 - 49 that were enumerated in Rakhine State during the time of the census. Of these, 392,062 were ever married. The total fertility rate (TFR) for all women aged 15 - 49 in Rakhine State is 2.2 children per woman, which is slightly lower than the Union TFR of 2.3.

The estimated number of newborns that die before reaching age 1 (Infant Mortality Rate, IMR) for Rakhine State is 65 per 1,000 live births. The IMR for Rakhine is higher than the Union level IMR which is estimated at 62 infant deaths per 1,000 live births. The Under-5 Mortality Rate for Rakhine is estimated at 75 deaths per 1,000 live births, which is also higher than the Union level rate of 72.

3. Statistical Tables



Series A: Demographic Characteristics

Table A-1: Population by household type, sex and sex ratio by urban and rural

| | Total population | | | | Population in conventional households | | | Population in institutions | | |
|------------------------|------------------|---------|-----------|-----------|---------------------------------------|---------|-----------|----------------------------|--------|--------|
| | Both sexes | Male | Female | Sex ratio | Both sexes | Male | Female | Both sexes | Male | Female |
| RAKHINE | 2,098,807 | 989,702 | 1,109,105 | 89.2 | 2,034,148 | 937,460 | 1,096,688 | 64,659 | 52,242 | 12,417 |
| Urban | 354,288 | 166,857 | 187,431 | 89.0 | 337,576 | 153,273 | 184,303 | 16,712 | 13,584 | 3,128 |
| Rural | 1,744,519 | 822,845 | 921,674 | 89.3 | 1,696,572 | 784,187 | 912,385 | 47,947 | 38,658 | 9,289 |
| SITTWAY | 535,583 | 248,670 | 286,913 | 86.7 | 520,903 | 236,167 | 284,736 | 14,680 | 12,503 | 2,177 |
| Sittway | 147,899 | 70,470 | 77,429 | 91.0 | 139,673 | 63,584 | 76,089 | 8,226 | 6,886 | 1,340 |
| Ponnagyun | 129,753 | 59,979 | 69,774 | 86.0 | 127,640 | 58,170 | 69,470 | 2,113 | 1,809 | 304 |
| Pauktaw | 145,957 | 68,195 | 77,762 | 87.7 | 143,601 | 66,140 | 77,461 | 2,356 | 2,055 | 301 |
| Yathedaung | 111,974 | 50,026 | 61,948 | 80.8 | 109,989 | 48,273 | 61,716 | 1,985 | 1,753 | 232 |
| MYAUK U | 669,131 | 309,949 | 359,182 | 86.3 | 657,999 | 300,615 | 357,384 | 11,132 | 9,334 | 1,798 |
| Myauk U | 189,630 | 87,674 | 101,956 | 86.0 | 186,551 | 85,032 | 101,519 | 3,079 | 2,642 | 437 |
| Kyauktaw | 173,100 | 78,041 | 95,059 | 82.1 | 170,787 | 76,054 | 94,733 | 2,313 | 1,987 | 326 |
| Minbya | 169,208 | 78,875 | 90,333 | 87.3 | 165,769 | 75,866 | 89,903 | 3,439 | 3,009 | 430 |
| Myebon | 137,193 | 65,359 | 71,834 | 91.0 | 134,892 | 63,663 | 71,229 | 2,301 | 1,696 | 605 |
| MAUNGTAW | 96,330 | 48,816 | 47,514 | 102.7 | 89,604 | 42,518 | 47,086 | 6,726 | 6,298 | 428 |
| Maungtaw | 38,199 | 19,778 | 18,421 | 107.4 | 35,060 | 16,919 | 18,141 | 3,139 | 2,859 | 280 |
| Buthidaung | 55,545 | 27,718 | 27,827 | 99.6 | 52,056 | 24,359 | 27,697 | 3,489 | 3,359 | 130 |
| Taungpyoletwe(Sub-TSP) | 2,586 | 1,320 | 1,266 | 104.3 | 2,488 | 1,240 | 1,248 | 98 | 80 | 18 |
| KYAUKPYU | 439,923 | 207,308 | 232,615 | 89.1 | 422,568 | 194,037 | 228,531 | 17,355 | 13,271 | 4,084 |
| Kyaukpyu | 165,352 | 78,762 | 86,590 | 91.0 | 155,649 | 71,671 | 83,978 | 9,703 | 7,091 | 2,612 |
| Mannaung | 56,966 | 24,957 | 32,009 | 78.0 | 56,013 | 24,117 | 31,896 | 953 | 840 | 113 |
| Yanbye | 97,891 | 44,766 | 53,125 | 84.3 | 95,348 | 42,784 | 52,564 | 2,543 | 1,982 | 561 |
| An | 119,714 | 58,823 | 60,891 | 96.6 | 115,558 | 55,465 | 60,093 | 4,156 | 3,358 | 798 |

| | | Total pop | ulation | | Population in conventional households | | | Population in institutions | | |
|--------------------|------------|-----------|---------|-----------|---------------------------------------|---------|---------|----------------------------|--------|--------|
| | Both sexes | Male | Female | Sex ratio | Both sexes | Male | Female | Both sexes | Male | Female |
| THANDWE | 357,840 | 174,959 | 182,881 | 95.7 | 343,074 | 164,123 | 178,951 | 14,766 | 10,836 | 3,930 |
| Thandwe | 133,484 | 65,122 | 68,362 | 95.3 | 124,773 | 59,301 | 65,472 | 8,711 | 5,821 | 2,890 |
| Taungup | 114,437 | 55,673 | 58,764 | 94.7 | 110,475 | 52,416 | 58,059 | 3,962 | 3,257 | 705 |
| Gwa | 42,434 | 21,158 | 21,276 | 99.4 | 41,458 | 20,324 | 21,134 | 976 | 834 | 142 |
| Maei(Sub-Tsp) | 43,904 | 21,584 | 22,320 | 96.7 | 43,246 | 20,989 | 22,257 | 658 | 595 | 63 |
| Kyeintali(Sub-Tsp) | 23,581 | 11,422 | 12,159 | 93.9 | 23,122 | 11,093 | 12,029 | 459 | 329 | 130 |

Table A-2: Conventional households by sex of the head, percent of female headed households, population by type of household and mean household size

| | | Convention | nal households | Populati | on in | Mean household | |
|------------------------|---------|-------------|----------------|------------------------------|-------------------------|----------------|------|
| | Number | Male-headed | Female-headed | Female-headed households (%) | Conventional households | Institutions | size |
| RAKHINE | 459,772 | 352,953 | 106,819 | 23.2 | 2,034,148 | 64,659 | 4.4 |
| SITTWAY | 109,256 | 76,297 | 32,959 | 30.2 | 520,903 | 14,680 | 4.8 |
| Sittway | 29,036 | 18,383 | 10,653 | 36.7 | 139,673 | 8,226 | 4.8 |
| Ponnagyun | 25,335 | 19,050 | 6,285 | 24.8 | 127,640 | 2,113 | 5.0 |
| Pauktaw | 30,544 | 23,703 | 6,841 | 22.4 | 143,601 | 2,356 | 4.7 |
| Yathedaung | 24,341 | 15,161 | 9,180 | 37.7 | 109,989 | 1,985 | 4.5 |
| MYAUK U | 145,987 | 112,316 | 33,671 | 23.1 | 657,999 | 11,132 | 4.5 |
| Myauk U | 41,525 | 31,260 | 10,265 | 24.7 | 186,551 | 3,079 | 4.5 |
| Kyauktaw | 36,495 | 26,629 | 9,866 | 27.0 | 170,787 | 2,313 | 4.7 |
| Minbya | 36,628 | 28,326 | 8,302 | 22.7 | 165,769 | 3,439 | 4.5 |
| Myebon | 31,339 | 26,101 | 5,238 | 16.7 | 134,892 | 2,301 | 4.3 |
| MAUNGTAW | 19,160 | 14,778 | 4,382 | 22.9 | 89,604 | 6,726 | 4.7 |
| Maungtaw | 7,390 | 5,529 | 1,861 | 25.2 | 35,060 | 3,139 | 4.7 |
| Buthidaung | 11,264 | 8,804 | 2,460 | 21.8 | 52,056 | 3,489 | 4.6 |
| Taungpyoletwe(Sub-TSP) | 506 | 445 | 61 | 12.1 | 2,488 | 98 | 4.9 |
| KYAUKPYU | 101,776 | 80,872 | 20,904 | 20.5 | 422,568 | 17,355 | 4.2 |
| Kyaukpyu | 37,264 | 29,308 | 7,956 | 21.4 | 155,649 | 9,703 | 4.2 |
| Mannaung | 14,735 | 11,080 | 3,655 | 24.8 | 56,013 | 953 | 3.8 |
| Yanbye | 22,418 | 17,244 | 5,174 | 23.1 | 95,348 | 2,543 | 4.3 |
| An | 27,359 | 23,240 | 4,119 | 15.1 | 115,558 | 4,156 | 4.2 |

| | | Convention | nal households | Populati | Mean household | | |
|--------------------|--------|-------------|----------------|------------------------------|-------------------------|--------------|------|
| | Number | Male-headed | Female-headed | Female-headed households (%) | Conventional households | Institutions | size |
| THANDWE | 83,593 | 68,690 | 14,903 | 17.8 | 343,074 | 14,766 | 4.1 |
| Thandwe | 31,075 | 25,044 | 6,031 | 19.4 | 124,773 | 8,711 | 4.0 |
| Taungup | 25,239 | 20,419 | 4,820 | 19.1 | 110,475 | 3,962 | 4.4 |
| Gwa | 11,245 | 9,664 | 1,581 | 14.1 | 41,458 | 976 | 3.7 |
| Maei(Sub-Tsp) | 9,953 | 8,529 | 1,424 | 14.3 | 43,246 | 658 | 4.3 |
| Kyeintali(Sub-Tsp) | 6,081 | 5,034 | 1,047 | 17.2 | 23,122 | 459 | 3.8 |

Table A-3: Population by urban/rural and sex; sex ratio and percent of population urban

| | Population | | | ι | Jrban pop | ulation | | R | ural popu | ılation | | Urban | |
|------------------------|------------|---------|-----------|--------------|------------|---------|---------|--------------|------------|---------|---------|--------------|-------------------|
| | Both sexes | Male | Female | Sex ratio | Both sexes | Male | Female | Sex ratio | Both sexes | Male | Female | Sex ratio | population (%) |
| RAKHINE | 2,098,807 | 989,702 | 1,109,105 | 89.2 | 354,288 | 166,857 | 187,431 | 89.0 | 1,744,519 | 822,845 | 921,674 | 89.3 | 16.9 |
| SITTWAY | 535,583 | 248,670 | 286,913 | 86.7 | 133,664 | 63,147 | 70,517 | 89.5 | 401,919 | 185,523 | 216,396 | 85.7 | 25.0 |
| Sittway | 147,899 | 70,470 | 77,429 | 91.0 | 100,748 | 47,880 | 52,868 | 90.6 | 47,151 | 22,590 | 24,561 | 92.0 | 68.1 |
| Ponnagyun | 129,753 | 59,979 | 69,774 | 86.0 | 12,691 | 5,912 | 6,779 | 87.2 | 117,062 | 54,067 | 62,995 | 85.8 | 9.8 |
| Pauktaw | 145,957 | 68,195 | 77,762 | 87.7 | 12,714 | 5,946 | 6,768 | 87.9 | 133,243 | 62,249 | 70,994 | 87.7 | 8.7 |
| Yathedaung | 111,974 | 50,026 | 61,948 | 80.8 | 7,511 | 3,409 | 4,102 | 83.1 | 104,463 | 46,617 | 57,846 | 80.6 | 6.7 |
| MYAUK U | 669,131 | 309,949 | 359,182 | 86.3 | 90,141 | 41,624 | 48,517 | 85.8 | 578,990 | 268,325 | 310,665 | 86.4 | 13.5 |
| Myauk U | 189,630 | 87,674 | 101,956 | 86.0 | 36,139 | 16,836 | 19,303 | 87.2 | 153,491 | 70,838 | 82,653 | 85.7 | 19.1 |
| Kyauktaw | 173,100 | 78,041 | 95,059 | 82.1 | 19,492 | 8,745 | 10,747 | 81.4 | 153,608 | 69,296 | 84,312 | 82.2 | 11.3 |
| Minbya | 169,208 | 78,875 | 90,333 | 87.3 | 22,944 | 10,656 | 12,288 | 86.7 | 146,264 | 68,219 | 78,045 | 87.4 | 13.6 |
| Myebon | 137,193 | 65,359 | 71,834 | 91.0 | 11,566 | 5,387 | 6,179 | 87.2 | 125,627 | 59,972 | 65,655 | 91.3 | 8.4 |
| MAUNGTAW | 96,330 | 48,816 | 47,514 | 102.7 | 22,181 | 10,579 | 11,602 | 91.2 | 74,149 | 38,237 | 35,912 | 106.5 | 23.0 |
| Maungtaw | 38,199 | 19,778 | 18,421 | 107.4 | 11,742 | 5,847 | 5,895 | 99.2 | 26,457 | 13,931 | 12,526 | 111.2 | 30.7 |
| Buthidaung | 55,545 | 27,718 | 27,827 | 99.6 | 9,712 | 4,345 | 5,367 | 81.0 | 45,833 | 23,373 | 22,460 | 104.1 | 17.5 |
| Taungpyoletwe(Sub-TSP) | 2,586 | 1,320 | 1,266 | 104.3 | 727 | 387 | 340 | 113.8 | 1,859 | 933 | 926 | 100.8 | 28.1 |
| KYAUKPYU | 439,923 | 207,308 | 232,615 | 89.1 | 44,500 | 21,058 | 23,442 | 89.8 | 395,423 | 186,250 | 209,173 | 89.0 | 10.1 |
| Kyaukpyu | 165,352 | 78,762 | 86,590 | 91.0 | 20,866 | 10,145 | 10,721 | 94.6 | 144,486 | 68,617 | 75,869 | 90.4 | 12.6 |
| Mannaung | 56,966 | 24,957 | 32,009 | 78.0 | 5,246 | 2,310 | 2,936 | 78.7 | 51,720 | 22,647 | 29,073 | 77.9 | 9.2 |
| Yanbye | 97,891 | 44,766 | 53,125 | 84.3 | 9,874 | 4,493 | 5,381 | 83.5 | 88,017 | 40,273 | 47,744 | 84.4 | 10.1 |
| An | 119,714 | 58,823 | 60,891 | 96.6 | 8,514 | 4,110 | 4,404 | 93.3 | 111,200 | 54,713 | 56,487 | 96.9 | 7.1 |

| | Population | | | | Urban population | | | | Rural population | | | | Urban |
|--------------------|------------|---------|---------|--------------|------------------|--------|--------|--------------|------------------|---------|---------|--------------|-------------------|
| | Both sexes | Male | Female | Sex ratio | Both sexes | Male | Female | Sex ratio | Both sexes | Male | Female | Sex ratio | population (%) |
| THANDWE | 357,840 | 174,959 | 182,881 | 95.7 | 63,802 | 30,449 | 33,353 | 91.3 | 294,038 | 144,510 | 149,528 | 96.6 | 17.8 |
| Thandwe | 133,484 | 65,122 | 68,362 | 95.3 | 14,327 | 6,731 | 7,596 | 88.6 | 119,157 | 58,391 | 60,766 | 96.1 | 10.7 |
| Taungup | 114,437 | 55,673 | 58,764 | 94.7 | 28,652 | 13,562 | 15,090 | 89.9 | 85,785 | 42,111 | 43,674 | 96.4 | 25.0 |
| Gwa | 42,434 | 21,158 | 21,276 | 99.4 | 9,510 | 4,680 | 4,830 | 96.9 | 32,924 | 16,478 | 16,446 | 100.2 | 22.4 |
| Maei(Sub-Tsp) | 43,904 | 21,584 | 22,320 | 96.7 | 5,435 | 2,655 | 2,780 | 95.5 | 38,469 | 18,929 | 19,540 | 96.9 | 12.4 |
| Kyeintali(Sub-Tsp) | 23,581 | 11,422 | 12,159 | 93.9 | 5,878 | 2,821 | 3,057 | 92.3 | 17,703 | 8,601 | 9,102 | 94.5 | 24.9 |

Table A-4: Population by urban/rural, sex and single years of age, Rakhine State

| <u> </u> | Total | population | 1 | | Urban | | Rural | | | |
|---------------------|------------|------------|-----------|------------|---------|---------|------------|---------|---------|--|
| Single years of age | Both sexes | Male | Female | Both sexes | Male | Female | Both sexes | Male | Female | |
| RAKHINE | 2,098,807 | 989,702 | 1,109,105 | 354,288 | 166,857 | 187,431 | 1,744,519 | 822,845 | 921,674 | |
| Under 1 | 31,098 | 15,674 | 15,424 | 4,950 | 2,492 | 2,458 | 26,148 | 13,182 | 12,966 | |
| 1 | 31,483 | 15,932 | 15,551 | 4,718 | 2,425 | 2,293 | 26,765 | 13,507 | 13,258 | |
| 2 | 33,760 | 17,081 | 16,679 | 4,878 | 2,409 | 2,469 | 28,882 | 14,672 | 14,210 | |
| 3 | 39,893 | 20,378 | 19,515 | 5,356 | 2,782 | 2,574 | 34,537 | 17,596 | 16,941 | |
| 4 | 42,853 | 21,564 | 21,289 | 5,631 | 2,863 | 2,768 | 37,222 | 18,701 | 18,521 | |
| 5 | 44,814 | 22,806 | 22,008 | 5,770 | 2,933 | 2,837 | 39,044 | 19,873 | 19,171 | |
| 6 | 44,806 | 22,696 | 22,110 | 5,799 | 2,961 | 2,838 | 39,007 | 19,735 | 19,272 | |
| 7 | 47,255 | 24,353 | 22,902 | 6,204 | 3,144 | 3,060 | 41,051 | 21,209 | 19,842 | |
| 8 | 46,263 | 22,904 | 23,359 | 6,358 | 3,212 | 3,146 | 39,905 | 19,692 | 20,213 | |
| 9 | 45,590 | 23,452 | 22,138 | 6,280 | 3,232 | 3,048 | 39,310 | 20,220 | 19,090 | |
| 10 | 48,178 | 24,607 | 23,571 | 6,658 | 3,443 | 3,215 | 41,520 | 21,164 | 20,356 | |
| 11 | 43,885 | 22,336 | 21,549 | 6,487 | 3,341 | 3,146 | 37,398 | 18,995 | 18,403 | |
| 12 | 52,806 | 26,696 | 26,110 | 7,664 | 3,999 | 3,665 | 45,142 | 22,697 | 22,445 | |
| 13 | 54,913 | 27,841 | 27,072 | 8,872 | 4,460 | 4,412 | 46,041 | 23,381 | 22,660 | |
| 14 | 45,736 | 22,674 | 23,062 | 7,654 | 3,957 | 3,697 | 38,082 | 18,717 | 19,365 | |
| 15 | 43,732 | 21,748 | 21,984 | 7,300 | 3,659 | 3,641 | 36,432 | 18,089 | 18,343 | |
| 16 | 37,996 | 18,347 | 19,649 | 6,805 | 3,372 | 3,433 | 31,191 | 14,975 | 16,216 | |
| 17 | 35,354 | 16,979 | 18,375 | 6,761 | 3,346 | 3,415 | 28,593 | 13,633 | 14,960 | |
| 18 | 45,936 | 21,503 | 24,433 | 7,987 | 3,863 | 4,124 | 37,949 | 17,640 | 20,309 | |
| 19 | 32,473 | 15,251 | 17,222 | 6,374 | 3,110 | 3,264 | 26,099 | 12,141 | 13,958 | |
| 20 | 39,143 | 17,406 | 21,737 | 6,991 | 3,273 | 3,718 | 32,152 | 14,133 | 18,019 | |

| Single years of age | Total | population | | | Urban | | Rural | | | |
|---------------------|------------|------------|--------|------------|-------|--------|------------|--------|--------|--|
| | Both sexes | Male | Female | Both sexes | Male | Female | Both sexes | Male | Female | |
| 21 | 27,312 | 12,327 | 14,985 | 5,509 | 2,718 | 2,791 | 21,803 | 9,609 | 12,194 | |
| 22 | 32,084 | 14,019 | 18,065 | 6,077 | 2,872 | 3,205 | 26,007 | 11,147 | 14,860 | |
| 23 | 32,480 | 14,259 | 18,221 | 5,996 | 2,816 | 3,180 | 26,484 | 11,443 | 15,041 | |
| 24 | 29,243 | 12,588 | 16,655 | 5,504 | 2,527 | 2,977 | 23,739 | 10,061 | 13,678 | |
| 25 | 40,347 | 17,976 | 22,371 | 6,887 | 3,249 | 3,638 | 33,460 | 14,727 | 18,733 | |
| 26 | 28,120 | 12,450 | 15,670 | 5,273 | 2,424 | 2,849 | 22,847 | 10,026 | 12,821 | |
| 27 | 30,353 | 13,525 | 16,828 | 5,565 | 2,603 | 2,962 | 24,788 | 10,922 | 13,866 | |
| 28 | 35,268 | 15,545 | 19,723 | 6,306 | 2,883 | 3,423 | 28,962 | 12,662 | 16,300 | |
| 29 | 26,807 | 12,011 | 14,796 | 5,083 | 2,332 | 2,751 | 21,724 | 9,679 | 12,045 | |
| 30 | 40,552 | 18,267 | 22,285 | 7,219 | 3,383 | 3,836 | 33,333 | 14,884 | 18,449 | |
| 31 | 25,239 | 11,737 | 13,502 | 4,766 | 2,241 | 2,525 | 20,473 | 9,496 | 10,977 | |
| 32 | 30,364 | 13,775 | 16,589 | 5,452 | 2,540 | 2,912 | 24,912 | 11,235 | 13,677 | |
| 33 | 29,120 | 13,247 | 15,873 | 5,183 | 2,493 | 2,690 | 23,937 | 10,754 | 13,183 | |
| 34 | 23,374 | 10,626 | 12,748 | 4,579 | 2,149 | 2,430 | 18,795 | 8,477 | 10,318 | |
| 35 | 36,162 | 17,312 | 18,850 | 6,169 | 2,994 | 3,175 | 29,993 | 14,318 | 15,675 | |
| 36 | 23,735 | 10,868 | 12,867 | 4,303 | 1,991 | 2,312 | 19,432 | 8,877 | 10,555 | |
| 37 | 24,783 | 11,339 | 13,444 | 4,477 | 2,044 | 2,433 | 20,306 | 9,295 | 11,011 | |
| 38 | 29,899 | 13,661 | 16,238 | 5,484 | 2,515 | 2,969 | 24,415 | 11,146 | 13,269 | |
| 39 | 20,287 | 9,296 | 10,991 | 3,991 | 1,874 | 2,117 | 16,296 | 7,422 | 8,874 | |
| 40 | 31,269 | 14,033 | 17,236 | 5,623 | 2,585 | 3,038 | 25,646 | 11,448 | 14,198 | |
| 41 | 18,472 | 8,468 | 10,004 | 3,665 | 1,686 | 1,979 | 14,807 | 6,782 | 8,025 | |
| 42 | 30,872 | 14,131 | 16,741 | 5,617 | 2,567 | 3,050 | 25,255 | 11,564 | 13,691 | |
| 43 | 25,355 | 11,532 | 13,823 | 4,640 | 2,109 | 2,531 | 20,715 | 9,423 | 11,292 | |
| 44 | 21,646 | 9,717 | 11,929 | 4,004 | 1,779 | 2,225 | 17,642 | 7,938 | 9,704 | |
| 45 | 34,224 | 16,065 | 18,159 | 5,808 | 2,649 | 3,159 | 28,416 | 13,416 | 15,000 | |
| 46 | 21,520 | 10,051 | 11,469 | 4,091 | 1,856 | 2,235 | 17,429 | 8,195 | 9,234 | |

| Single years of age | Total | population | | | Urban | | Rural | | | |
|---------------------|------------|------------|--------|------------|-------|--------|------------|--------|--------|--|
| | Both sexes | Male | Female | Both sexes | Male | Female | Both sexes | Male | Female | |
| 47 | 20,001 | 9,280 | 10,721 | 3,841 | 1,705 | 2,136 | 16,160 | 7,575 | 8,585 | |
| 48 | 25,432 | 11,494 | 13,938 | 4,706 | 2,071 | 2,635 | 20,726 | 9,423 | 11,303 | |
| 49 | 17,489 | 8,127 | 9,362 | 3,395 | 1,485 | 1,910 | 14,094 | 6,642 | 7,452 | |
| 50 | 29,305 | 13,196 | 16,109 | 4,740 | 2,074 | 2,666 | 24,565 | 11,122 | 13,443 | |
| 51 | 16,670 | 7,945 | 8,725 | 3,173 | 1,445 | 1,728 | 13,497 | 6,500 | 6,997 | |
| 52 | 21,720 | 10,027 | 11,693 | 3,944 | 1,720 | 2,224 | 17,776 | 8,307 | 9,469 | |
| 53 | 21,504 | 10,195 | 11,309 | 3,788 | 1,708 | 2,080 | 17,716 | 8,487 | 9,229 | |
| 54 | 18,097 | 8,237 | 9,860 | 3,389 | 1,498 | 1,891 | 14,708 | 6,739 | 7,969 | |
| 55 | 25,169 | 11,433 | 13,736 | 4,140 | 1,777 | 2,363 | 21,029 | 9,656 | 11,373 | |
| 56 | 18,510 | 8,813 | 9,697 | 3,247 | 1,422 | 1,825 | 15,263 | 7,391 | 7,872 | |
| 57 | 14,401 | 6,692 | 7,709 | 2,653 | 1,162 | 1,491 | 11,748 | 5,530 | 6,218 | |
| 58 | 16,418 | 7,456 | 8,962 | 3,082 | 1,311 | 1,771 | 13,336 | 6,145 | 7,191 | |
| 59 | 10,722 | 5,261 | 5,461 | 2,145 | 1,005 | 1,140 | 8,577 | 4,256 | 4,321 | |
| 60 | 21,905 | 9,812 | 12,093 | 3,609 | 1,510 | 2,099 | 18,296 | 8,302 | 9,994 | |
| 61 | 9,205 | 4,459 | 4,746 | 1,781 | 802 | 979 | 7,424 | 3,657 | 3,767 | |
| 62 | 12,173 | 5,638 | 6,535 | 2,330 | 1,013 | 1,317 | 9,843 | 4,625 | 5,218 | |
| 63 | 12,344 | 5,547 | 6,797 | 2,140 | 930 | 1,210 | 10,204 | 4,617 | 5,587 | |
| 64 | 10,975 | 4,953 | 6,022 | 1,956 | 837 | 1,119 | 9,019 | 4,116 | 4,903 | |
| 65 | 18,130 | 7,860 | 10,270 | 2,866 | 1,180 | 1,686 | 15,264 | 6,680 | 8,584 | |
| 66 | 8,768 | 4,034 | 4,734 | 1,505 | 635 | 870 | 7,263 | 3,399 | 3,864 | |
| 67 | 10,227 | 4,678 | 5,549 | 1,855 | 810 | 1,045 | 8,372 | 3,868 | 4,504 | |
| 68 | 8,291 | 3,594 | 4,697 | 1,430 | 575 | 855 | 6,861 | 3,019 | 3,842 | |
| 69 | 4,789 | 2,286 | 2,503 | 850 | 370 | 480 | 3,939 | 1,916 | 2,023 | |
| 70 | 13,690 | 5,789 | 7,901 | 1,824 | 777 | 1,047 | 11,866 | 5,012 | 6,854 | |
| 71 | 3,823 | 1,773 | 2,050 | 653 | 271 | 382 | 3,170 | 1,502 | 1,668 | |
| 72 | 5,964 | 2,677 | 3,287 | 966 | 395 | 571 | 4,998 | 2,282 | 2,716 | |

| Cinale veges of and | Total | population | | | Urban | | Rural | | | |
|---------------------|------------|------------|--------|------------|-------|--------|------------|-------|--------|--|
| Single years of age | Both sexes | Male | Female | Both sexes | Male | Female | Both sexes | Male | Female | |
| 73 | 6,274 | 2,715 | 3,559 | 978 | 389 | 589 | 5,296 | 2,326 | 2,970 | |
| 74 | 4,766 | 2,137 | 2,629 | 823 | 336 | 487 | 3,943 | 1,801 | 2,142 | |
| 75 | 10,494 | 4,581 | 5,913 | 1,619 | 663 | 956 | 8,875 | 3,918 | 4,957 | |
| 76 | 4,853 | 2,105 | 2,748 | 822 | 321 | 501 | 4,031 | 1,784 | 2,247 | |
| 77 | 3,744 | 1,654 | 2,090 | 616 | 241 | 375 | 3,128 | 1,413 | 1,715 | |
| 78 | 5,295 | 2,239 | 3,056 | 888 | 311 | 577 | 4,407 | 1,928 | 2,479 | |
| 79 | 2,203 | 1,013 | 1,190 | 406 | 160 | 246 | 1,797 | 853 | 944 | |
| 80 | 7,206 | 2,747 | 4,459 | 1,044 | 355 | 689 | 6,162 | 2,392 | 3,770 | |
| 81 | 2,159 | 966 | 1,193 | 434 | 168 | 266 | 1,725 | 798 | 927 | |
| 82 | 3,010 | 1,234 | 1,776 | 549 | 205 | 344 | 2,461 | 1,029 | 1,432 | |
| 83 | 2,775 | 1,145 | 1,630 | 568 | 194 | 374 | 2,207 | 951 | 1,256 | |
| 84 | 2,219 | 873 | 1,346 | 451 | 141 | 310 | 1,768 | 732 | 1,036 | |
| 85 | 3,321 | 1,161 | 2,160 | 608 | 187 | 421 | 2,713 | 974 | 1,739 | |
| 86 | 1,642 | 597 | 1,045 | 374 | 121 | 253 | 1,268 | 476 | 792 | |
| 87 | 1,299 | 492 | 807 | 276 | 93 | 183 | 1,023 | 399 | 624 | |
| 88 | 1,023 | 404 | 619 | 221 | 87 | 134 | 802 | 317 | 485 | |
| 89 | 643 | 254 | 389 | 135 | 39 | 96 | 508 | 215 | 293 | |
| 90+ | 3,305 | 1,076 | 2,229 | 700 | 203 | 497 | 2,605 | 873 | 1,732 | |

Table A-5: Population by urban/rural, sex and 5-year age groups

| Five vees and analysis | Tota | l population | 1 | | Urban | | Rural | | | |
|------------------------|------------|--------------|-----------|------------|---------|---------|------------|---------|---------|--|
| Five-year age groups | Both sexes | Male | Female | Both sexes | Male | Female | Both sexes | Male | Female | |
| RAKHINE | 2,098,807 | 989,702 | 1,109,105 | 354,288 | 166,857 | 187,431 | 1,744,519 | 822,845 | 921,674 | |
| 0 - 4 | 179,087 | 90,629 | 88,458 | 25,533 | 12,971 | 12,562 | 153,554 | 77,658 | 75,896 | |
| 5 - 9 | 228,728 | 116,211 | 112,517 | 30,411 | 15,482 | 14,929 | 198,317 | 100,729 | 97,588 | |
| 10 -14 | 245,518 | 124,154 | 121,364 | 37,335 | 19,200 | 18,135 | 208,183 | 104,954 | 103,229 | |
| 15 - 19 | 195,491 | 93,828 | 101,663 | 35,227 | 17,350 | 17,877 | 160,264 | 76,478 | 83,786 | |
| 20 - 24 | 160,262 | 70,599 | 89,663 | 30,077 | 14,206 | 15,871 | 130,185 | 56,393 | 73,792 | |
| 25 - 29 | 160,895 | 71,507 | 89,388 | 29,114 | 13,491 | 15,623 | 131,781 | 58,016 | 73,765 | |
| 30 - 34 | 148,649 | 67,652 | 80,997 | 27,199 | 12,806 | 14,393 | 121,450 | 54,846 | 66,604 | |
| 35 - 39 | 134,866 | 62,476 | 72,390 | 24,424 | 11,418 | 13,006 | 110,442 | 51,058 | 59,384 | |
| 40 - 44 | 127,614 | 57,881 | 69,733 | 23,549 | 10,726 | 12,823 | 104,065 | 47,155 | 56,910 | |
| 45 - 49 | 118,666 | 55,017 | 63,649 | 21,841 | 9,766 | 12,075 | 96,825 | 45,251 | 51,574 | |
| 50 - 54 | 107,296 | 49,600 | 57,696 | 19,034 | 8,445 | 10,589 | 88,262 | 41,155 | 47,107 | |
| 55 - 59 | 85,220 | 39,655 | 45,565 | 15,267 | 6,677 | 8,590 | 69,953 | 32,978 | 36,975 | |
| 60 - 64 | 66,602 | 30,409 | 36,193 | 11,816 | 5,092 | 6,724 | 54,786 | 25,317 | 29,469 | |
| 65 - 69 | 50,205 | 22,452 | 27,753 | 8,506 | 3,570 | 4,936 | 41,699 | 18,882 | 22,817 | |
| 70 - 74 | 34,517 | 15,091 | 19,426 | 5,244 | 2,168 | 3,076 | 29,273 | 12,923 | 16,350 | |
| 75 - 79 | 26,589 | 11,592 | 14,997 | 4,351 | 1,696 | 2,655 | 22,238 | 9,896 | 12,342 | |
| 80 - 84 | 17,369 | 6,965 | 10,404 | 3,046 | 1,063 | 1,983 | 14,323 | 5,902 | 8,421 | |
| 85 - 89 | 7,928 | 2,908 | 5,020 | 1,614 | 527 | 1,087 | 6,314 | 2,381 | 3,933 | |
| 90 + | 3,305 | 1,076 | 2,229 | 700 | 203 | 497 | 2,605 | 873 | 1,732 | |

| Five year age groups | Tota | l population | 1 | | Urban | | Rural | | | |
|----------------------|------------|--------------|---------|------------|--------|--------|------------|---------|---------|--|
| Five-year age groups | Both sexes | Male | Female | Both sexes | Male | Female | Both sexes | Male | Female | |
| SITTWAY | 535,583 | 248,670 | 286,913 | 133,664 | 63,147 | 70,517 | 401,919 | 185,523 | 216,396 | |
| 0 - 4 | 43,317 | 22,024 | 21,293 | 9,220 | 4,726 | 4,494 | 34,097 | 17,298 | 16,799 | |
| 5 - 9 | 60,386 | 30,763 | 29,623 | 10,981 | 5,671 | 5,310 | 49,405 | 25,092 | 24,313 | |
| 10 -14 | 69,872 | 35,419 | 34,453 | 14,560 | 7,564 | 6,996 | 55,312 | 27,855 | 27,457 | |
| 15 - 19 | 55,874 | 26,902 | 28,972 | 14,215 | 7,183 | 7,032 | 41,659 | 19,719 | 21,940 | |
| 20 - 24 | 43,268 | 18,322 | 24,946 | 12,204 | 5,673 | 6,531 | 31,064 | 12,649 | 18,415 | |
| 25 - 29 | 41,940 | 17,831 | 24,109 | 11,728 | 5,451 | 6,277 | 30,212 | 12,380 | 17,832 | |
| 30 - 34 | 37,725 | 16,273 | 21,452 | 10,806 | 5,018 | 5,788 | 26,919 | 11,255 | 15,664 | |
| 35 - 39 | 31,388 | 13,978 | 17,410 | 9,165 | 4,286 | 4,879 | 22,223 | 9,692 | 12,531 | |
| 40 - 44 | 31,528 | 13,756 | 17,772 | 8,731 | 3,973 | 4,758 | 22,797 | 9,783 | 13,014 | |
| 45 - 49 | 29,317 | 13,464 | 15,853 | 8,108 | 3,585 | 4,523 | 21,209 | 9,879 | 11,330 | |
| 50 - 54 | 25,671 | 11,768 | 13,903 | 6,819 | 3,010 | 3,809 | 18,852 | 8,758 | 10,094 | |
| 55 - 59 | 19,706 | 8,888 | 10,818 | 5,365 | 2,318 | 3,047 | 14,341 | 6,570 | 7,771 | |
| 60 - 64 | 15,334 | 6,797 | 8,537 | 4,113 | 1,741 | 2,372 | 11,221 | 5,056 | 6,165 | |
| 65 - 69 | 11,454 | 4,936 | 6,518 | 2,977 | 1,226 | 1,751 | 8,477 | 3,710 | 4,767 | |
| 70 - 74 | 6,673 | 2,850 | 3,823 | 1,554 | 645 | 909 | 5,119 | 2,205 | 2,914 | |
| 75 - 79 | 6,184 | 2,577 | 3,607 | 1,476 | 565 | 911 | 4,708 | 2,012 | 2,696 | |
| 80 - 84 | 3,609 | 1,351 | 2,258 | 927 | 309 | 618 | 2,682 | 1,042 | 1,640 | |
| 85 - 89 | 1,679 | 577 | 1,102 | 503 | 154 | 349 | 1,176 | 423 | 753 | |
| 90 + | 658 | 194 | 464 | 212 | 49 | 163 | 446 | 145 | 301 | |

| Five veen and analysis | Tota | l population | ı | | Urban | | Rural | | | |
|------------------------|------------|--------------|---------|------------|--------|--------|------------|---------|---------|--|
| Five-year age groups | Both sexes | Male | Female | Both sexes | Male | Female | Both sexes | Male | Female | |
| MYAUK U | 669,131 | 309,949 | 359,182 | 90,141 | 41,624 | 48,517 | 578,990 | 268,325 | 310,665 | |
| 0 - 4 | 60,084 | 30,393 | 29,691 | 7,094 | 3,590 | 3,504 | 52,990 | 26,803 | 26,187 | |
| 5 - 9 | 79,070 | 40,044 | 39,026 | 8,684 | 4,408 | 4,276 | 70,386 | 35,636 | 34,750 | |
| 10 -14 | 85,017 | 42,869 | 42,148 | 10,294 | 5,240 | 5,054 | 74,723 | 37,629 | 37,094 | |
| 15 - 19 | 65,927 | 30,786 | 35,141 | 9,275 | 4,405 | 4,870 | 56,652 | 26,381 | 30,271 | |
| 20 - 24 | 51,579 | 21,162 | 30,417 | 7,233 | 3,197 | 4,036 | 44,346 | 17,965 | 26,381 | |
| 25 - 29 | 51,077 | 21,092 | 29,985 | 7,072 | 3,003 | 4,069 | 44,005 | 18,089 | 25,916 | |
| 30 - 34 | 45,206 | 19,391 | 25,815 | 6,417 | 2,919 | 3,498 | 38,789 | 16,472 | 22,317 | |
| 35 - 39 | 39,918 | 17,783 | 22,135 | 5,688 | 2,524 | 3,164 | 34,230 | 15,259 | 18,971 | |
| 40 - 44 | 36,788 | 15,919 | 20,869 | 5,495 | 2,399 | 3,096 | 31,293 | 13,520 | 17,773 | |
| 45 - 49 | 35,805 | 16,210 | 19,595 | 5,340 | 2,356 | 2,984 | 30,465 | 13,854 | 16,611 | |
| 50 - 54 | 33,320 | 15,265 | 18,055 | 4,878 | 2,142 | 2,736 | 28,442 | 13,123 | 15,319 | |
| 55 - 59 | 27,014 | 12,801 | 14,213 | 3,989 | 1,747 | 2,242 | 23,025 | 11,054 | 11,971 | |
| 60 - 64 | 19,771 | 9,175 | 10,596 | 3,002 | 1,340 | 1,662 | 16,769 | 7,835 | 8,934 | |
| 65 - 69 | 14,931 | 6,915 | 8,016 | 2,206 | 982 | 1,224 | 12,725 | 5,933 | 6,792 | |
| 70 - 74 | 9,327 | 4,211 | 5,116 | 1,243 | 548 | 695 | 8,084 | 3,663 | 4,421 | |
| 75 - 79 | 7,094 | 3,152 | 3,942 | 1,021 | 400 | 621 | 6,073 | 2,752 | 3,321 | |
| 80 - 84 | 4,461 | 1,821 | 2,640 | 693 | 267 | 426 | 3,768 | 1,554 | 2,214 | |
| 85 - 89 | 1,967 | 716 | 1,251 | 355 | 108 | 247 | 1,612 | 608 | 1,004 | |
| 90 + | 775 | 244 | 531 | 162 | 49 | 113 | 613 | 195 | 418 | |

| Five year age groups | Tota | I population | ı | | Urban | | Rural | | | |
|----------------------|------------|--------------|--------|------------|--------|--------|------------|--------|--------|--|
| Five-year age groups | Both sexes | Male | Female | Both sexes | Male | Female | Both sexes | Male | Female | |
| MAUNGTAW | 96,330 | 48,816 | 47,514 | 22,181 | 10,579 | 11,602 | 74,149 | 38,237 | 35,912 | |
| 0 - 4 | 9,873 | 5,039 | 4,834 | 1,749 | 841 | 908 | 8,124 | 4,198 | 3,926 | |
| 5 - 9 | 11,558 | 5,861 | 5,697 | 2,161 | 1,077 | 1,084 | 9,397 | 4,784 | 4,613 | |
| 10 -14 | 10,955 | 5,635 | 5,320 | 2,282 | 1,196 | 1,086 | 8,673 | 4,439 | 4,234 | |
| 15 - 19 | 9,372 | 4,630 | 4,742 | 2,078 | 991 | 1,087 | 7,294 | 3,639 | 3,655 | |
| 20 - 24 | 8,818 | 4,547 | 4,271 | 2,040 | 1,071 | 969 | 6,778 | 3,476 | 3,302 | |
| 25 - 29 | 8,710 | 4,371 | 4,339 | 2,058 | 957 | 1,101 | 6,652 | 3,414 | 3,238 | |
| 30 - 34 | 6,978 | 3,536 | 3,442 | 1,822 | 881 | 941 | 5,156 | 2,655 | 2,501 | |
| 35 - 39 | 6,166 | 3,106 | 3,060 | 1,599 | 759 | 840 | 4,567 | 2,347 | 2,220 | |
| 40 - 44 | 5,536 | 2,888 | 2,648 | 1,532 | 723 | 809 | 4,004 | 2,165 | 1,839 | |
| 45 - 49 | 4,886 | 2,555 | 2,331 | 1,284 | 606 | 678 | 3,602 | 1,949 | 1,653 | |
| 50 - 54 | 4,228 | 2,228 | 2,000 | 1,065 | 510 | 555 | 3,163 | 1,718 | 1,445 | |
| 55 - 59 | 3,209 | 1,588 | 1,621 | 838 | 353 | 485 | 2,371 | 1,235 | 1,136 | |
| 60 - 64 | 2,388 | 1,205 | 1,183 | 628 | 254 | 374 | 1,760 | 951 | 809 | |
| 65 - 69 | 1,519 | 721 | 798 | 398 | 159 | 239 | 1,121 | 562 | 559 | |
| 70 - 74 | 761 | 341 | 420 | 202 | 63 | 139 | 559 | 278 | 281 | |
| 75 - 79 | 580 | 265 | 315 | 170 | 66 | 104 | 410 | 199 | 211 | |
| 80 - 84 | 448 | 166 | 282 | 151 | 34 | 117 | 297 | 132 | 165 | |
| 85 - 89 | 230 | 85 | 145 | 86 | 28 | 58 | 144 | 57 | 87 | |
| 90 + | 115 | 49 | 66 | 38 | 10 | 28 | 77 | 39 | 38 | |

| Eive voor oge greene | Tota | l population | | | Urban | | Rural | | | |
|----------------------|------------|--------------|---------|------------|--------|--------|------------|---------|---------|--|
| Five-year age groups | Both sexes | Male | Female | Both sexes | Male | Female | Both sexes | Male | Female | |
| KYAUKPYU | 439,923 | 207,308 | 232,615 | 44,500 | 21,058 | 23,442 | 395,423 | 186,250 | 209,173 | |
| 0 - 4 | 38,014 | 19,139 | 18,875 | 3,092 | 1,558 | 1,534 | 34,922 | 17,581 | 17,341 | |
| 5 - 9 | 46,114 | 23,525 | 22,589 | 3,585 | 1,850 | 1,735 | 42,529 | 21,675 | 20,854 | |
| 10 -14 | 46,221 | 23,172 | 23,049 | 4,254 | 2,168 | 2,086 | 41,967 | 21,004 | 20,963 | |
| 15 - 19 | 34,984 | 16,830 | 18,154 | 4,301 | 2,123 | 2,178 | 30,683 | 14,707 | 15,976 | |
| 20 - 24 | 29,969 | 13,712 | 16,257 | 3,694 | 1,866 | 1,828 | 26,275 | 11,846 | 14,429 | |
| 25 - 29 | 31,408 | 14,496 | 16,912 | 3,429 | 1,665 | 1,764 | 27,979 | 12,831 | 15,148 | |
| 30 - 34 | 31,154 | 14,663 | 16,491 | 3,313 | 1,613 | 1,700 | 27,841 | 13,050 | 14,791 | |
| 35 - 39 | 30,704 | 14,323 | 16,381 | 3,247 | 1,563 | 1,684 | 27,457 | 12,760 | 14,697 | |
| 40 - 44 | 28,664 | 12,918 | 15,746 | 3,095 | 1,399 | 1,696 | 25,569 | 11,519 | 14,050 | |
| 45 - 49 | 26,076 | 11,817 | 14,259 | 2,806 | 1,262 | 1,544 | 23,270 | 10,555 | 12,715 | |
| 50 - 54 | 24,096 | 10,784 | 13,312 | 2,518 | 1,070 | 1,448 | 21,578 | 9,714 | 11,864 | |
| 55 - 59 | 19,001 | 8,788 | 10,213 | 2,002 | 872 | 1,130 | 16,999 | 7,916 | 9,083 | |
| 60 - 64 | 15,846 | 7,019 | 8,827 | 1,624 | 700 | 924 | 14,222 | 6,319 | 7,903 | |
| 65 - 69 | 12,280 | 5,427 | 6,853 | 1,124 | 451 | 673 | 11,156 | 4,976 | 6,180 | |
| 70 - 74 | 10,234 | 4,400 | 5,834 | 871 | 335 | 536 | 9,363 | 4,065 | 5,298 | |
| 75 - 79 | 7,264 | 3,205 | 4,059 | 713 | 289 | 424 | 6,551 | 2,916 | 3,635 | |
| 80 - 84 | 4,930 | 2,047 | 2,883 | 476 | 169 | 307 | 4,454 | 1,878 | 2,576 | |
| 85 - 89 | 2,072 | 764 | 1,308 | 242 | 77 | 165 | 1,830 | 687 | 1,143 | |
| 90 + | 892 | 279 | 613 | 114 | 28 | 86 | 778 | 251 | 527 | |

| Five year are grown | Tota | I population | ı | | Urban | | Rural | | | | |
|----------------------|------------|--------------|---------|------------|--------|--------|------------|---------|---------|--|--|
| Five-year age groups | Both sexes | Male | Female | Both sexes | Male | Female | Both sexes | Male | Female | | |
| THANDWE | 357,840 | 174,959 | 182,881 | 63,802 | 30,449 | 33,353 | 294,038 | 144,510 | 149,528 | | |
| 0 - 4 | 27,799 | 14,034 | 13,765 | 4,378 | 2,256 | 2,122 | 23,421 | 11,778 | 11,643 | | |
| 5 - 9 | 31,600 | 16,018 | 15,582 | 5,000 | 2,476 | 2,524 | 26,600 | 13,542 | 13,058 | | |
| 10 -14 | 33,453 | 17,059 | 16,394 | 5,945 | 3,032 | 2,913 | 27,508 | 14,027 | 13,481 | | |
| 15 - 19 | 29,334 | 14,680 | 14,654 | 5,358 | 2,648 | 2,710 | 23,976 | 12,032 | 11,944 | | |
| 20 - 24 | 26,628 | 12,856 | 13,772 | 4,906 | 2,399 | 2,507 | 21,722 | 10,457 | 11,265 | | |
| 25 - 29 | 27,760 | 13,717 | 14,043 | 4,827 | 2,415 | 2,412 | 22,933 | 11,302 | 11,631 | | |
| 30 - 34 | 27,586 | 13,789 | 13,797 | 4,841 | 2,375 | 2,466 | 22,745 | 11,414 | 11,331 | | |
| 35 - 39 | 26,690 | 13,286 | 13,404 | 4,725 | 2,286 | 2,439 | 21,965 | 11,000 | 10,965 | | |
| 40 - 44 | 25,098 | 12,400 | 12,698 | 4,696 | 2,232 | 2,464 | 20,402 | 10,168 | 10,234 | | |
| 45 - 49 | 22,582 | 10,971 | 11,611 | 4,303 | 1,957 | 2,346 | 18,279 | 9,014 | 9,265 | | |
| 50 - 54 | 19,981 | 9,555 | 10,426 | 3,754 | 1,713 | 2,041 | 16,227 | 7,842 | 8,385 | | |
| 55 - 59 | 16,290 | 7,590 | 8,700 | 3,073 | 1,387 | 1,686 | 13,217 | 6,203 | 7,014 | | |
| 60 - 64 | 13,263 | 6,213 | 7,050 | 2,449 | 1,057 | 1,392 | 10,814 | 5,156 | 5,658 | | |
| 65 - 69 | 10,021 | 4,453 | 5,568 | 1,801 | 752 | 1,049 | 8,220 | 3,701 | 4,519 | | |
| 70 - 74 | 7,522 | 3,289 | 4,233 | 1,374 | 577 | 797 | 6,148 | 2,712 | 3,436 | | |
| 75 - 79 | 5,467 | 2,393 | 3,074 | 971 | 376 | 595 | 4,496 | 2,017 | 2,479 | | |
| 80 - 84 | 3,921 | 1,580 | 2,341 | 799 | 284 | 515 | 3,122 | 1,296 | 1,826 | | |
| 85 - 89 | 1,980 | 766 | 1,214 | 428 | 160 | 268 | 1,552 | 606 | 946 | | |
| 90 + | 865 | 310 | 555 | 174 | 67 | 107 | 691 | 243 | 448 | | |

Table A-6: Population by selected age-groups and dependency ratios by urban and rural

| | | | ; | Selected age groups | and dependency ra | tios | | |
|------------------------|---------|-----------|---------|------------------------|------------------------|----------------------|---------|-----------|
| | 0 - 14 | 15 - 64 | 65+ | Total dependency ratio | Child dependency ratio | Old dependency ratio | 10 - 17 | 18+ |
| RAKHINE | 653,333 | 1,305,561 | 139,913 | 60.7 | 50.0 | 10.7 | 362,600 | 1,328,392 |
| Urban | 93,279 | 237,548 | 23,461 | 49.2 | 39.3 | 9.9 | 58,201 | 240,143 |
| Rural | 560,054 | 1,068,013 | 116,452 | 63.3 | 52.4 | 10.9 | 304,399 | 1,088,249 |
| SITTWAY | 173,575 | 331,751 | 30,257 | 61.4 | 52.3 | 9.1 | 103,457 | 328,423 |
| Sittway | 39,864 | 100,098 | 7,937 | 47.7 | 39.8 | 7.9 | 25,233 | 99,142 |
| Ponnagyun | 43,371 | 78,794 | 7,588 | 64.6 | 55.0 | 9.6 | 25,181 | 78,195 |
| Pauktaw | 51,611 | 87,157 | 7,189 | 67.4 | 59.2 | 8.2 | 30,722 | 84,825 |
| Yathedaung | 38,729 | 65,702 | 7,543 | 70.4 | 58.9 | 11.5 | 22,321 | 66,261 |
| MYAUK U | 224,171 | 406,405 | 38,555 | 64.7 | 55.2 | 9.5 | 124,577 | 405,400 |
| Myauk U | 61,819 | 117,017 | 10,794 | 62.0 | 52.8 | 9.2 | 35,906 | 115,893 |
| Kyauktaw | 56,184 | 105,969 | 10,947 | 63.3 | 53.0 | 10.3 | 31,669 | 106,671 |
| Minbya | 58,109 | 101,924 | 9,175 | 66.0 | 57.0 | 9.0 | 32,660 | 100,936 |
| Myebon | 48,059 | 81,495 | 7,639 | 68.4 | 59.0 | 9.4 | 24,342 | 81,900 |
| MAUNGTAW | 32,386 | 60,291 | 3,653 | 59.8 | 53.7 | 6.1 | 16,515 | 58,384 |
| Maungtaw | 12,227 | 24,513 | 1,459 | 55.9 | 49.9 | 6.0 | 6,249 | 23,853 |
| Buthidaung | 19,150 | 34,278 | 2,117 | 62.1 | 55.9 | 6.2 | 9,761 | 33,133 |
| Taungpyoletwe(Sub-TSP) | 1,009 | 1,500 | 77 | 72.4 | 67.3 | 5.1 | 505 | 1,398 |

| | | | ; | Selected age groups | and dependency ra | tios | | |
|--------------------|---------|---------|--------|------------------------|------------------------|----------------------|---------|---------|
| | 0 - 14 | 15 - 64 | 65+ | Total dependency ratio | Child dependency ratio | Old dependency ratio | 10 - 17 | 18+ |
| KYAUKPYU | 130,349 | 271,902 | 37,672 | 61.8 | 47.9 | 13.9 | 67,073 | 288,722 |
| Kyaukpyu | 50,057 | 102,321 | 12,974 | 61.6 | 48.9 | 12.7 | 26,661 | 107,017 |
| Mannaung | 12,873 | 35,961 | 8,132 | 58.4 | 35.8 | 22.6 | 6,810 | 42,041 |
| Yanbye | 27,726 | 60,224 | 9,941 | 62.5 | 46.0 | 16.5 | 14,610 | 65,504 |
| An | 39,693 | 73,396 | 6,625 | 63.1 | 54.1 | 9.0 | 18,992 | 74,160 |
| THANDWE | 92,852 | 235,212 | 29,776 | 52.2 | 39.5 | 12.7 | 50,978 | 247,463 |
| Thandwe | 31,242 | 90,552 | 11,690 | 47.4 | 34.5 | 12.9 | 17,617 | 95,906 |
| Taungup | 32,052 | 73,747 | 8,638 | 55.2 | 43.5 | 11.7 | 17,569 | 76,334 |
| Gwa | 10,516 | 28,128 | 3,790 | 50.9 | 37.4 | 13.5 | 5,833 | 30,003 |
| Maei(Sub-Tsp) | 13,819 | 27,136 | 2,949 | 61.8 | 50.9 | 10.9 | 6,939 | 27,927 |
| Kyeintali(Sub-Tsp) | 5,223 | 15,649 | 2,709 | 50.7 | 33.4 | 17.3 | 3,020 | 17,293 |

Table A-7: Conventional households by size of the household

| | Total conventional | | | N | lumber of h | ouseholds | consisting | of: | | |
|------------------------|-------------------------------|-------------|--------------|--------------|--------------|--------------|--------------|--------------|--------------|---------------|
| | Total conventional households | 1 person | 2 persons | 3 persons | 4 persons | 5 persons | 6 persons | 7 persons | 8 persons | 9 and more |
| RAKHINE | 459,772 | 19,640 | 54,689 | 87,398 | 97,428 | 80,134 | 54,649 | 32,708 | 19,429 | 13,697 |
| SITTWAY | 109,256 | 4,137 | 10,233 | 17,848 | 21,847 | 19,745 | 14,584 | 9,551 | 6,369 | 4,942 |
| Sittway | 29,036 | 1,123 | 2,807 | 4,925 | 5,737 | 5,116 | 3,602 | 2,336 | 1,696 | 1,694 |
| Ponnagyun | 25,335 | 779 | 1,969 | 3,594 | 4,758 | 4,636 | 3,744 | 2,627 | 1,805 | 1,423 |
| Pauktaw | 30,544 | 1,058 | 2,792 | 5,131 | 6,357 | 5,660 | 4,076 | 2,669 | 1,735 | 1,066 |
| Yathedaung | 24,341 | 1,177 | 2,665 | 4,198 | 4,995 | 4,333 | 3,162 | 1,919 | 1,133 | 759 |
| MYAUK U | 145,987 | 5,364 | 15,488 | 27,203 | 31,227 | 26,439 | 18,400 | 11,203 | 6,354 | 4,309 |
| Myauk U | 41,525 | 1,535 | 4,406 | 7,880 | 8,918 | 7,390 | 5,236 | 3,186 | 1,728 | 1,246 |
| Kyauktaw | 36,495 | 1,395 | 3,461 | 6,043 | 7,600 | 6,795 | 4,843 | 3,060 | 1,880 | 1,418 |
| Minbya | 36,628 | 1,321 | 3,796 | 6,857 | 7,816 | 6,568 | 4,592 | 2,930 | 1,680 | 1,068 |
| Myebon | 31,339 | 1,113 | 3,825 | 6,423 | 6,893 | 5,686 | 3,729 | 2,027 | 1,066 | 577 |
| MAUNGTAW | 19,160 | 961 | 2,204 | 3,290 | 3,571 | 3,149 | 2,343 | 1,565 | 1,064 | 1,013 |
| Maungtaw | 7,390 | 421 | 887 | 1,202 | 1,331 | 1,163 | 867 | 618 | 441 | 460 |
| Buthidaung | 11,264 | 522 | 1,270 | 2,008 | 2,152 | 1,900 | 1,405 | 895 | 590 | 522 |
| Taungpyoletwe(Sub-TSP) | 506 | 18 | 47 | 80 | 88 | 86 | 71 | 52 | 33 | 31 |
| KYAUKPYU | 101,776 | 5,326 | 14,735 | 20,635 | 21,918 | 16,976 | 11,015 | 6,031 | 3,265 | 1,875 |
| Kyaukpyu | 37,264 | 2,043 | 5,258 | 7,446 | 7,883 | 6,233 | 4,137 | 2,256 | 1,296 | 712 |
| Mannaung | 14,735 | 1,034 | 2,749 | 3,231 | 3,106 | 2,167 | 1,360 | 665 | 292 | 131 |
| Yanbye | 22,418 | 1,214 | 3,119 | 4,314 | 4,646 | 3,730 | 2,527 | 1,515 | 826 | 527 |
| An | 27,359 | 1,035 | 3,609 | 5,644 | 6,283 | 4,846 | 2,991 | 1,595 | 851 | 505 |

| | Total conventional | | | N | lumber of h | ouseholds | consisting | of: | | |
|--------------------|--------------------|-------------|--------------|--------------|--------------|--------------|--------------|--------------|--------------|---------------|
| | households | 1 person | 2 persons | 3 persons | 4 persons | 5 persons | 6 persons | 7 persons | 8 persons | 9 and more |
| THANDWE | 83,593 | 3,852 | 12,029 | 18,422 | 18,865 | 13,825 | 8,307 | 4,358 | 2,377 | 1,558 |
| Thandwe | 31,075 | 1,499 | 4,591 | 7,141 | 7,145 | 5,117 | 2,879 | 1,453 | 767 | 483 |
| Taungup | 25,239 | 980 | 3,042 | 4,882 | 5,662 | 4,527 | 2,883 | 1,605 | 917 | 741 |
| Gwa | 11,245 | 705 | 2,101 | 2,906 | 2,484 | 1,522 | 849 | 418 | 184 | 76 |
| Maei(Sub-Tsp) | 9,953 | 331 | 1,217 | 2,028 | 2,238 | 1,730 | 1,156 | 648 | 383 | 222 |
| Kyeintali(Sub-Tsp) | 6,081 | 337 | 1,078 | 1,465 | 1,336 | 929 | 540 | 234 | 126 | 36 |



Series B: Social Characteristics

Table B-1: Population in conventional households by relationship to the head of household and sex

| | | Relationship | | | | | | | | | | |
|----------|-----------|--------------|---------|------------------|--------------------------|--------------------------------------|------------------------------|---------|-------------|----------------|---------------|--------------|
| | Total | Head | Spouse | Son/ Daughter | Son/ Daughter- in-law | Grandchild/ Great-grand- child | Parent/ Parent-in- law | Sibling | Grandparent | Other relative | Adopted child | Non-relative |
| RAKHINE | 2,034,148 | 459,772 | 337,715 | 861,583 | 69,236 | 144,878 | 52,898 | 30,152 | 2,712 | 54,085 | 3,877 | 17,240 |
| Male | 937,460 | 352,953 | 7,251 | 410,025 | 36,112 | 72,093 | 12,632 | 11,214 | 623 | 23,899 | 1,808 | 8,850 |
| Female | 1,096,688 | 106,819 | 330,464 | 451,558 | 33,124 | 72,785 | 40,266 | 18,938 | 2,089 | 30,186 | 2,069 | 8,390 |
| SITTWAY | 520,903 | 109,256 | 76,080 | 233,399 | 18,848 | 43,339 | 10,102 | 8,303 | 499 | 15,737 | 868 | 4,472 |
| Male | 236,167 | 76,297 | 4,372 | 108,911 | 10,086 | 21,550 | 2,229 | 3,131 | 87 | 6,858 | 380 | 2,266 |
| Female | 284,736 | 32,959 | 71,708 | 124,488 | 8,762 | 21,789 | 7,873 | 5,172 | 412 | 8,879 | 488 | 2,206 |
| MYAUK U | 657,999 | 145,987 | 107,522 | 295,299 | 22,269 | 45,596 | 14,872 | 7,758 | 731 | 13,356 | 1,138 | 3,471 |
| Male | 300,615 | 112,316 | 828 | 139,529 | 10,978 | 22,513 | 3,319 | 2,853 | 166 | 5,875 | 517 | 1,721 |
| Female | 357,384 | 33,671 | 106,694 | 155,770 | 11,291 | 23,083 | 11,553 | 4,905 | 565 | 7,481 | 621 | 1,750 |
| MAUNGTAW | 89,604 | 19,160 | 13,857 | 41,782 | 2,681 | 5,798 | 1,465 | 1,538 | 63 | 2,412 | 124 | 724 |
| Male | 42,518 | 14,778 | 254 | 21,224 | 759 | 3,017 | 327 | 689 | 13 | 1,036 | 68 | 353 |
| Female | 47,086 | 4,382 | 13,603 | 20,558 | 1,922 | 2,781 | 1,138 | 849 | 50 | 1,376 | 56 | 371 |
| KYAUKPYU | 422,568 | 101,776 | 75,917 | 166,201 | 12,846 | 27,606 | 14,883 | 7,037 | 728 | 10,889 | 1,034 | 3,651 |
| Male | 194,037 | 80,872 | 433 | 78,471 | 7,382 | 13,624 | 3,717 | 2,329 | 191 | 4,686 | 475 | 1,857 |
| Female | 228,531 | 20,904 | 75,484 | 87,730 | 5,464 | 13,982 | 11,166 | 4,708 | 537 | 6,203 | 559 | 1,794 |
| THANDWE | 343,074 | 83,593 | 64,339 | 124,902 | 12,592 | 22,539 | 11,576 | 5,516 | 691 | 11,691 | 713 | 4,922 |
| Male | 164,123 | 68,690 | 1,364 | 61,890 | 6,907 | 11,389 | 3,040 | 2,212 | 166 | 5,444 | 368 | 2,653 |
| Female | 178,951 | 14,903 | 62,975 | 63,012 | 5,685 | 11,150 | 8,536 | 3,304 | 525 | 6,247 | 345 | 2,269 |

Table B-2: Population in conventional households and institutions aged 10 years and over by marital status, 5-year age group and sex

| Five year are groups | | | Ма | rital status | | |
|-------------------------------|-----------|---------|---------|--------------|--------------------|-----------|
| Five-year age groups | Total | Single | Married | Widowed | Divorced/Separated | Renounced |
| RAKHINE | | | | | | |
| Both sexes | | | | | | |
| All persons 10 years and over | 1,690,992 | 606,161 | 914,638 | 125,002 | 34,009 | 11,182 |
| 10 -14 | 245,518 | 245,518 | - | - | - | - |
| 15 - 19 | 195,491 | 173,214 | 18,078 | 398 | 948 | 2,853 |
| 20 - 24 | 160,262 | 82,946 | 71,829 | 1,279 | 3,173 | 1,035 |
| 25 - 29 | 160,895 | 39,867 | 113,513 | 2,257 | 4,459 | 799 |
| 30 - 34 | 148,649 | 20,104 | 119,805 | 3,347 | 4,712 | 681 |
| 35 - 39 | 134,866 | 12,619 | 112,572 | 4,435 | 4,562 | 678 |
| 40 - 44 | 127,614 | 9,205 | 107,405 | 6,402 | 4,075 | 527 |
| 45 - 49 | 118,666 | 6,899 | 99,252 | 8,537 | 3,416 | 562 |
| 50 - 54 | 107,296 | 5,668 | 86,558 | 11,606 | 2,869 | 595 |
| 55 - 59 | 85,220 | 3,745 | 65,897 | 12,912 | 2,102 | 564 |
| 60 - 64 | 66,602 | 2,505 | 47,253 | 14,765 | 1,400 | 679 |
| 65 - 69 | 50,205 | 1,504 | 32,350 | 14,700 | 961 | 690 |
| 70 - 74 | 34,517 | 989 | 18,893 | 13,476 | 604 | 555 |
| 75 - 79 | 26,589 | 666 | 12,529 | 12,563 | 382 | 449 |
| 80 - 84 | 17,369 | 420 | 6,103 | 10,323 | 202 | 321 |
| 85 - 89 | 7,928 | 198 | 2,002 | 5,479 | 111 | 138 |
| 90 + | 3,305 | 94 | 599 | 2,523 | 33 | 56 |

| Five year are groups | | | Ma | rital status | | |
|-------------------------------|---------|----------|---------|--------------|--------------------|-----------|
| Five-year age groups | Total | Single | Married | Widowed | Divorced/Separated | Renounced |
| Male | | <u>.</u> | | <u> </u> | | |
| All persons 10 years and over | 782,862 | 302,313 | 436,291 | 23,409 | 10,384 | 10,465 |
| 10 -14 | 124,154 | 124,154 | - | - | - | - |
| 15 - 19 | 93,828 | 87,178 | 3,528 | 99 | 189 | 2,834 |
| 20 - 24 | 70,599 | 44,347 | 24,170 | 278 | 783 | 1,021 |
| 25 - 29 | 71,507 | 21,319 | 47,819 | 419 | 1,165 | 785 |
| 30 - 34 | 67,652 | 9,766 | 55,326 | 561 | 1,337 | 662 |
| 35 - 39 | 62,476 | 5,443 | 54,235 | 759 | 1,388 | 651 |
| 40 - 44 | 57,881 | 3,444 | 51,676 | 1,011 | 1,258 | 492 |
| 45 - 49 | 55,017 | 2,261 | 49,796 | 1,327 | 1,105 | 528 |
| 50 - 54 | 49,600 | 1,642 | 44,615 | 1,828 | 983 | 532 |
| 55 - 59 | 39,655 | 1,011 | 35,388 | 2,058 | 704 | 494 |
| 60 - 64 | 30,409 | 646 | 26,127 | 2,537 | 508 | 591 |
| 65 - 69 | 22,452 | 377 | 18,488 | 2,633 | 347 | 607 |
| 70 - 74 | 15,091 | 280 | 11,359 | 2,720 | 268 | 464 |
| 75 - 79 | 11,592 | 212 | 7,975 | 2,834 | 191 | 380 |
| 80 - 84 | 6,965 | 127 | 4,057 | 2,413 | 91 | 277 |
| 85 - 89 | 2,908 | 70 | 1,360 | 1,321 | 51 | 106 |
| 90 + | 1,076 | 36 | 372 | 611 | 16 | 41 |

| Fire was an amount | | | Ма | rital status | | |
|-------------------------------|---------|---------|---------|--------------|--------------------|-----------|
| Five-year age groups | Total | Single | Married | Widowed | Divorced/Separated | Renounced |
| Female | · | | | | | |
| All persons 10 years and over | 908,130 | 303,848 | 478,347 | 101,593 | 23,625 | 717 |
| 10 -14 | 121,364 | 121,364 | - | - | - | - |
| 15 - 19 | 101,663 | 86,036 | 14,550 | 299 | 759 | 19 |
| 20 - 24 | 89,663 | 38,599 | 47,659 | 1,001 | 2,390 | 14 |
| 25 - 29 | 89,388 | 18,548 | 65,694 | 1,838 | 3,294 | 14 |
| 30 - 34 | 80,997 | 10,338 | 64,479 | 2,786 | 3,375 | 19 |
| 35 - 39 | 72,390 | 7,176 | 58,337 | 3,676 | 3,174 | 27 |
| 40 - 44 | 69,733 | 5,761 | 55,729 | 5,391 | 2,817 | 35 |
| 45 - 49 | 63,649 | 4,638 | 49,456 | 7,210 | 2,311 | 34 |
| 50 - 54 | 57,696 | 4,026 | 41,943 | 9,778 | 1,886 | 63 |
| 55 - 59 | 45,565 | 2,734 | 30,509 | 10,854 | 1,398 | 70 |
| 60 - 64 | 36,193 | 1,859 | 21,126 | 12,228 | 892 | 88 |
| 65 - 69 | 27,753 | 1,127 | 13,862 | 12,067 | 614 | 83 |
| 70 - 74 | 19,426 | 709 | 7,534 | 10,756 | 336 | 91 |
| 75 - 79 | 14,997 | 454 | 4,554 | 9,729 | 191 | 69 |
| 80 - 84 | 10,404 | 293 | 2,046 | 7,910 | 111 | 44 |
| 85 - 89 | 5,020 | 128 | 642 | 4,158 | 60 | 32 |
| 90 + | 2,229 | 58 | 227 | 1,912 | 17 | 15 |

Table B-3: Population aged 15 years and over by marital status, district, township and sex

| | | | Mar | ital status | | |
|------------|-----------|---------|---------|-------------|--------------------|-----------|
| | Total | Single | Married | Widowed | Divorced/Separated | Renounced |
| RAKHINE | 1,445,474 | 360,643 | 914,638 | 125,002 | 34,009 | 11,182 |
| Male | 658,708 | 178,159 | 436,291 | 23,409 | 10,384 | 10,465 |
| Female | 786,766 | 182,484 | 478,347 | 101,593 | 23,625 | 717 |
| SITTWAY | 362,008 | 102,905 | 216,190 | 31,474 | 7,576 | 3,863 |
| Male | 160,464 | 48,994 | 100,920 | 4,970 | 1,944 | 3,636 |
| Female | 201,544 | 53,911 | 115,270 | 26,504 | 5,632 | 227 |
| Sittway | 108,035 | 36,372 | 59,446 | 8,609 | 1,858 | 1,750 |
| Male | 49,899 | 17,692 | 28,840 | 1,196 | 557 | 1,614 |
| Female | 58,136 | 18,680 | 30,606 | 7,413 | 1,301 | 136 |
| Ponnagyun | 86,382 | 23,670 | 52,679 | 7,273 | 2,023 | 737 |
| Male | 38,098 | 11,073 | 24,505 | 1,286 | 534 | 700 |
| Female | 48,284 | 12,597 | 28,174 | 5,987 | 1,489 | 37 |
| Pauktaw | 94,346 | 23,326 | 59,937 | 8,179 | 2,207 | 697 |
| Male | 42,149 | 11,593 | 28,104 | 1,310 | 479 | 663 |
| Female | 52,197 | 11,733 | 31,833 | 6,869 | 1,728 | 34 |
| Yathedaung | 73,245 | 19,537 | 44,128 | 7,413 | 1,488 | 679 |
| Male | 30,318 | 8,636 | 19,471 | 1,178 | 374 | 659 |
| Female | 42,927 | 10,901 | 24,657 | 6,235 | 1,114 | 20 |
| MYAUK U | 444,960 | 106,510 | 286,031 | 38,605 | 10,500 | 3,314 |
| Male | 196,643 | 50,911 | 133,024 | 7,002 | 2,679 | 3,027 |
| Female | 248,317 | 55,599 | 153,007 | 31,603 | 7,821 | 287 |

| | | | Mari | ital status | | |
|------------------------|---------|--------|---------|-------------|--------------------|-----------|
| | Total | Single | Married | Widowed | Divorced/Separated | Renounced |
| Myauk U | 127,811 | 31,632 | 80,708 | 11,358 | 2,973 | 1,140 |
| Male | 56,104 | 15,154 | 37,162 | 2,012 | 761 | 1,015 |
| Female | 71,707 | 16,478 | 43,546 | 9,346 | 2,212 | 125 |
| Kyauktaw | 116,916 | 29,633 | 73,387 | 10,445 | 2,636 | 815 |
| Male | 49,636 | 13,293 | 33,249 | 1,755 | 630 | 709 |
| Female | 67,280 | 16,340 | 40,138 | 8,690 | 2,006 | 106 |
| Minbya | 111,099 | 26,670 | 71,279 | 9,839 | 2,430 | 881 |
| Male | 49,690 | 13,081 | 33,326 | 1,830 | 617 | 836 |
| Female | 61,409 | 13,589 | 37,953 | 8,009 | 1,813 | 45 |
| Myebon | 89,134 | 18,575 | 60,657 | 6,963 | 2,461 | 478 |
| Male | 41,213 | 9,383 | 29,287 | 1,405 | 671 | 467 |
| Female | 47,921 | 9,192 | 31,370 | 5,558 | 1,790 | 11 |
| MAUNGTAW | 63,944 | 18,978 | 39,700 | 4,226 | 582 | 458 |
| Male | 32,281 | 10,872 | 19,968 | 825 | 193 | 423 |
| Female | 31,663 | 8,106 | 19,732 | 3,401 | 389 | 35 |
| Maungtaw | 25,972 | 8,200 | 15,733 | 1,613 | 242 | 184 |
| Male | 13,488 | 4,936 | 8,006 | 272 | 93 | 181 |
| Female | 12,484 | 3,264 | 7,727 | 1,341 | 149 | 3 |
| Buthidaung | 36,395 | 10,350 | 22,918 | 2,532 | 326 | 269 |
| Male | 17,968 | 5,671 | 11,430 | 533 | 97 | 237 |
| Female | 18,427 | 4,679 | 11,488 | 1,999 | 229 | 32 |
| Taungpyoletwe(Sub-TSP) | 1,577 | 428 | 1,049 | 81 | 14 | 5 |
| Male | 825 | 265 | 532 | 20 | 3 | 5 |
| Female | 752 | 163 | 517 | 61 | 11 | - |

| | | | Mari | ital status | | |
|----------|---------|--------|---------|-------------|--------------------|-----------|
| | Total | Single | Married | Widowed | Divorced/Separated | Renounced |
| KYAUKPYU | 309,574 | 70,664 | 200,125 | 28,625 | 8,191 | 1,969 |
| Male | 141,472 | 34,467 | 96,916 | 5,668 | 2,535 | 1,886 |
| Female | 168,102 | 36,197 | 103,209 | 22,957 | 5,656 | 83 |
| Kyaukpyu | 115,295 | 27,873 | 72,793 | 10,289 | 3,556 | 784 |
| Male | 53,450 | 14,152 | 35,497 | 1,938 | 1,094 | 769 |
| Female | 61,845 | 13,721 | 37,296 | 8,351 | 2,462 | 15 |
| Mannaung | 44,093 | 8,795 | 28,929 | 5,083 | 1,013 | 273 |
| Male | 18,523 | 3,289 | 13,623 | 1,024 | 335 | 252 |
| Female | 25,570 | 5,506 | 15,306 | 4,059 | 678 | 21 |
| Yanbye | 70,165 | 16,984 | 43,845 | 7,268 | 1,542 | 526 |
| Male | 30,876 | 7,650 | 20,823 | 1,390 | 507 | 506 |
| Female | 39,289 | 9,334 | 23,022 | 5,878 | 1,035 | 20 |
| An | 80,021 | 17,012 | 54,558 | 5,985 | 2,080 | 386 |
| Male | 38,623 | 9,376 | 26,973 | 1,316 | 599 | 359 |
| Female | 41,398 | 7,636 | 27,585 | 4,669 | 1,481 | 27 |
| THANDWE | 264,988 | 61,586 | 172,592 | 22,072 | 7,160 | 1,578 |
| Male | 127,848 | 32,915 | 85,463 | 4,944 | 3,033 | 1,493 |
| Female | 137,140 | 28,671 | 87,129 | 17,128 | 4,127 | 85 |
| Thandwe | 102,242 | 24,424 | 65,818 | 8,544 | 2,892 | 564 |
| Male | 49,327 | 13,152 | 32,706 | 1,655 | 1,273 | 541 |
| Female | 52,915 | 11,272 | 33,112 | 6,889 | 1,619 | 23 |
| Taungup | 82,385 | 21,337 | 51,960 | 6,736 | 1,832 | 520 |
| Male | 39,382 | 10,875 | 25,663 | 1,655 | 696 | 493 |
| Female | 43,003 | 10,462 | 26,297 | 5,081 | 1,136 | 27 |

| | | | Mar | rital status | | |
|--------------------|--------|--------|---------|--------------|--------------------|-----------|
| | Total | Single | Married | Widowed | Divorced/Separated | Renounced |
| Gwa | 31,918 | 5,777 | 22,201 | 2,607 | 1,095 | 238 |
| Male | 15,847 | 3,364 | 11,035 | 708 | 530 | 210 |
| Female | 16,071 | 2,413 | 11,166 | 1,899 | 565 | 28 |
| Maei(Sub-Tsp) | 30,085 | 6,598 | 20,356 | 2,280 | 683 | 168 |
| Male | 14,475 | 3,586 | 9,987 | 509 | 226 | 167 |
| Female | 15,610 | 3,012 | 10,369 | 1,771 | 457 | 1 |
| Kyeintali(Sub-Tsp) | 18,358 | 3,450 | 12,257 | 1,905 | 658 | 88 |
| Male | 8,817 | 1,938 | 6,072 | 417 | 308 | 82 |
| Female | 9,541 | 1,512 | 6,185 | 1,488 | 350 | 6 |



Series C: Migration

Table C-1: Former conventional household members living abroad by country of residence,
District of reporting household and sex

| | | | | Cou | ntry of resid | dence | | | | |
|----------|---------|----------|----------|-----------|---------------|-------|-------|-------|-----|-------|
| | Total | Thailand | Malaysia | Singapore | China | Japan | Korea | India | USA | Other |
| RAKHINE | 115,502 | 74,370 | 28,280 | 1,798 | 7,833 | 121 | 362 | 345 | 714 | 1,679 |
| Male | 94,903 | 60,086 | 24,707 | 858 | 6,634 | 92 | 355 | 303 | 565 | 1,303 |
| Female | 20,599 | 14,284 | 3,573 | 940 | 1,199 | 29 | 7 | 42 | 149 | 376 |
| SITTWAY | 35,963 | 23,019 | 7,793 | 571 | 3,662 | 56 | 144 | 79 | 246 | 393 |
| Male | 29,124 | 18,234 | 6,851 | 300 | 2,988 | 44 | 142 | 57 | 198 | 310 |
| Female | 6,839 | 4,785 | 942 | 271 | 674 | 12 | 2 | 22 | 48 | 83 |
| MYAUK U | 44,685 | 29,917 | 9,630 | 542 | 3,579 | 19 | 70 | 144 | 244 | 540 |
| Male | 37,783 | 24,799 | 8,825 | 184 | 3,138 | 14 | 69 | 127 | 196 | 431 |
| Female | 6,902 | 5,118 | 805 | 358 | 441 | 5 | 1 | 17 | 48 | 109 |
| MAUNGTAW | 2,305 | 1,290 | 573 | 59 | 178 | 2 | 3 | 20 | 14 | 166 |
| Male | 1,974 | 1,111 | 522 | 28 | 156 | 1 | 3 | 19 | 11 | 123 |
| Female | 331 | 179 | 51 | 31 | 22 | 1 | - | 1 | 3 | 43 |
| KYAUKPYU | 25,527 | 17,192 | 7,115 | 316 | 264 | 18 | 63 | 41 | 156 | 362 |
| Male | 20,393 | 13,494 | 5,990 | 166 | 225 | 12 | 60 | 41 | 123 | 282 |
| Female | 5,134 | 3,698 | 1,125 | 150 | 39 | 6 | 3 | - | 33 | 80 |
| THANDWE | 7,022 | 2,952 | 3,169 | 310 | 150 | 26 | 82 | 61 | 54 | 218 |
| Male | 5,629 | 2,448 | 2,519 | 180 | 127 | 21 | 81 | 59 | 37 | 157 |
| Female | 1,393 | 504 | 650 | 130 | 23 | 5 | 1 | 2 | 17 | 61 |

Table C-2: Former conventional household members living abroad by country of residence, sex and duration of residence abroad

| | | | | | Country of | residence | ; | | - | | |
|----------------------|---------|---------|----------|----------|------------|-----------|----------|-------|-------|-----|-------|
| | Total | % Total | Thailand | Malaysia | Singapore | China | Japan | Korea | India | USA | Other |
| RAKHINE | | | | | | | | | | | |
| Both sexes | 115,502 | 100.0 | 74,370 | 28,280 | 1,798 | 7,833 | 121 | 362 | 345 | 714 | 1,679 |
| Less than 15 months | 42,986 | 37.2 | 27,280 | 7,844 | 736 | 6,322 | 39 | 179 | 64 | 51 | 471 |
| 15 months to 4 years | 47,262 | 40.9 | 31,536 | 12,988 | 637 | 1,103 | 43 | 129 | 139 | 143 | 544 |
| 5 to 9 years | 15,706 | 13.6 | 9,534 | 5,031 | 285 | 189 | 25 | 35 | 70 | 244 | 293 |
| 10 to 19 years | 6,841 | 5.9 | 4,343 | 1,772 | 95 | 104 | 8 | 13 | 53 | 212 | 241 |
| Over 20 years | 959 | 0.8 | 578 | 212 | 14 | 21 | 2 | 3 | 12 | 43 | 74 |
| Not stated | 1,748 | 1.5 | 1,099 | 433 | 31 | 94 | 4 | 3 | 7 | 21 | 56 |
| Male | 94,903 | 82.2 | 60,086 | 24,707 | 858 | 6,634 | 92 | 355 | 303 | 565 | 1,303 |
| Less than 15 months | 35,223 | 30.5 | 21,919 | 7,060 | 263 | 5,321 | 29 | 175 | 50 | 39 | 367 |
| 15 months to 4 years | 37,706 | 32.6 | 24,756 | 10,924 | 303 | 948 | 28 | 129 | 124 | 103 | 391 |
| 5 to 9 years | 13,689 | 11.9 | 8,253 | 4,539 | 197 | 174 | 23 | 32 | 66 | 187 | 218 |
| 10 to 19 years | 6,039 | 5.2 | 3,791 | 1,616 | 72 | 93 | 6 | 13 | 46 | 186 | 216 |
| Over 20 years | 872 | 0.8 | 525 | 202 | 7 | 19 | 2 | 3 | 11 | 37 | 66 |
| Not stated | 1,374 | 1.2 | 842 | 366 | 16 | 79 | 4 | 3 | 6 | 13 | 45 |
| Female | 20,599 | 17.8 | 14,284 | 3,573 | 940 | 1,199 | 29 | 7 | 42 | 149 | 376 |
| Less than 15 months | 7,763 | 6.7 | 5,361 | 784 | 473 | 1,001 | 10 | 4 | 14 | 12 | 104 |
| 15 months to 4 years | 9,556 | 8.3 | 6,780 | 2,064 | 334 | 155 | 15 | - | 15 | 40 | 153 |
| 5 to 9 years | 2,017 | 1.7 | 1,281 | 492 | 88 | 15 | 2 | 3 | 4 | 57 | 75 |
| 10 to 19 years | 802 | 0.7 | 552 | 156 | 23 | 11 | 2 | - | 7 | 26 | 25 |
| Over 20 years | 87 | 0.1 | 53 | 10 | 7 | 2 | - | - | 1 | 6 | 8 |
| Not stated | 374 | 0.3 | 257 | 67 | 15 | 15 | - | - | 1 | 8 | 11 |



Series D: Education Characteristics

Table D-1: Population in conventional households 5 years and over, by sex, literacy and age group

| Five-year age | | Both se | exes | | | N | /lale | | Female | | | |
|-------------------------|-----------|-----------|------------|------------|---------|----------|------------|------------|---------|----------|------------|------------|
| groups | Total | Literate | Illiterate | % Literate | Total | Literate | Illiterate | % Literate | Total | Literate | Illiterate | % Literate |
| RAKHINE | | | | | | | | | | | | |
| 5 - 9 | 226,639 | 170,158 | 56,481 | 75.1 | 114,835 | 86,020 | 28,815 | 74.9 | 111,804 | 84,138 | 27,666 | 75.3 |
| 10 -14 | 238,673 | 225,500 | 13,173 | 94.5 | 118,145 | 112,386 | 5,759 | 95.1 | 120,528 | 113,114 | 7,414 | 93.8 |
| 15 - 19 | 186,360 | 171,939 | 14,421 | 92.3 | 86,774 | 81,777 | 4,997 | 94.2 | 99,586 | 90,162 | 9,424 | 90.5 |
| 20 - 24 | 150,514 | 135,588 | 14,926 | 90.1 | 62,572 | 58,686 | 3,886 | 93.8 | 87,942 | 76,902 | 11,040 | 87.4 |
| 25 - 29 | 152,483 | 133,200 | 19,283 | 87.4 | 64,468 | 59,756 | 4,712 | 92.7 | 88,015 | 73,444 | 14,571 | 83.4 |
| 30 - 34 | 142,526 | 123,462 | 19,064 | 86.6 | 62,497 | 57,937 | 4,560 | 92.7 | 80,029 | 65,525 | 14,504 | 81.9 |
| 35 - 39 | 130,048 | 111,518 | 18,530 | 85.8 | 58,486 | 53,875 | 4,611 | 92.1 | 71,562 | 57,643 | 13,919 | 80.5 |
| 40 - 44 | 123,721 | 106,712 | 17,009 | 86.3 | 54,680 | 51,008 | 3,672 | 93.3 | 69,041 | 55,704 | 13,337 | 80.7 |
| 45 - 49 | 115,443 | 96,978 | 18,465 | 84.0 | 52,410 | 48,666 | 3,744 | 92.9 | 63,033 | 48,312 | 14,721 | 76.6 |
| 50 - 54 | 104,739 | 85,702 | 19,037 | 81.8 | 47,517 | 43,711 | 3,806 | 92.0 | 57,222 | 41,991 | 15,231 | 73.4 |
| 55 - 59 | 83,438 | 67,226 | 16,212 | 80.6 | 38,214 | 34,940 | 3,274 | 91.4 | 45,224 | 32,286 | 12,938 | 71.4 |
| 60 - 64 | 65,254 | 50,671 | 14,583 | 77.7 | 29,349 | 26,537 | 2,812 | 90.4 | 35,905 | 24,134 | 11,771 | 67.2 |
| 65 - 69 | 49,136 | 37,287 | 11,849 | 75.9 | 21,604 | 19,413 | 2,191 | 89.9 | 27,532 | 17,874 | 9,658 | 64.9 |
| 70 - 74 | 33,726 | 23,818 | 9,908 | 70.6 | 14,481 | 12,597 | 1,884 | 87.0 | 19,245 | 11,221 | 8,024 | 58.3 |
| 75 - 79 | 25,998 | 17,627 | 8,371 | 67.8 | 11,132 | 9,516 | 1,616 | 85.5 | 14,866 | 8,111 | 6,755 | 54.6 |
| 80 - 84 | 16,936 | 10,231 | 6,705 | 60.4 | 6,640 | 5,428 | 1,212 | 81.7 | 10,296 | 4,803 | 5,493 | 46.6 |
| 85 - 89 | 7,759 | 4,592 | 3,167 | 59.2 | 2,784 | 2,209 | 575 | 79.3 | 4,975 | 2,383 | 2,592 | 47.9 |
| 90 + | 3,230 | 1,744 | 1,486 | 54.0 | 1,026 | 777 | 249 | 75.7 | 2,204 | 967 | 1,237 | 43.9 |
| Total 10 years and over | 1,629,984 | 1,403,795 | 226,189 | 86.1 | 732,779 | 679,219 | 53,560 | 92.7 | 897,205 | 724,576 | 172,629 | 80.8 |
| Total 15 years and over | 1,391,311 | 1,178,295 | 213,016 | 84.7 | 614,634 | 566,833 | 47,801 | 92.2 | 776,677 | 611,462 | 165,215 | 78.7 |

| Five-year age | | Both s | exes | | | N | lale | | | Fe | emale | |
|-------------------------|---------|----------|------------|------------|---------|----------|------------|------------|---------|----------|------------|------------|
| groups | Total | Literate | Illiterate | % Literate | Total | Literate | Illiterate | % Literate | Total | Literate | Illiterate | % Literate |
| SITTWAY | | | | ` | | | | | | | | |
| 5 - 9 | 59,995 | 44,697 | 15,298 | 74.5 | 30,440 | 22,674 | 7,766 | 74.5 | 29,555 | 22,023 | 7,532 | 74.5 |
| 10 -14 | 67,679 | 64,021 | 3,658 | 94.6 | 33,427 | 31,841 | 1,586 | 95.3 | 34,252 | 32,180 | 2,072 | 94.0 |
| 15 - 19 | 53,249 | 49,208 | 4,041 | 92.4 | 24,751 | 23,390 | 1,361 | 94.5 | 28,498 | 25,818 | 2,680 | 90.6 |
| 20 - 24 | 41,134 | 37,160 | 3,974 | 90.3 | 16,459 | 15,513 | 946 | 94.3 | 24,675 | 21,647 | 3,028 | 87.7 |
| 25 - 29 | 40,194 | 35,271 | 4,923 | 87.8 | 16,293 | 15,244 | 1,049 | 93.6 | 23,901 | 20,027 | 3,874 | 83.8 |
| 30 - 34 | 36,576 | 31,807 | 4,769 | 87.0 | 15,270 | 14,333 | 937 | 93.9 | 21,306 | 17,474 | 3,832 | 82.0 |
| 35 - 39 | 30,574 | 26,215 | 4,359 | 85.7 | 13,274 | 12,388 | 886 | 93.3 | 17,300 | 13,827 | 3,473 | 79.9 |
| 40 - 44 | 30,790 | 26,624 | 4,166 | 86.5 | 13,127 | 12,446 | 681 | 94.8 | 17,663 | 14,178 | 3,485 | 80.3 |
| 45 - 49 | 28,673 | 24,277 | 4,396 | 84.7 | 12,929 | 12,171 | 758 | 94.1 | 15,744 | 12,106 | 3,638 | 76.9 |
| 50 - 54 | 25,129 | 21,023 | 4,106 | 83.7 | 11,310 | 10,673 | 637 | 94.4 | 13,819 | 10,350 | 3,469 | 74.9 |
| 55 - 59 | 19,288 | 15,868 | 3,420 | 82.3 | 8,532 | 8,028 | 504 | 94.1 | 10,756 | 7,840 | 2,916 | 72.9 |
| 60 - 64 | 15,024 | 12,071 | 2,953 | 80.3 | 6,540 | 6,143 | 397 | 93.9 | 8,484 | 5,928 | 2,556 | 69.9 |
| 65 - 69 | 11,200 | 8,610 | 2,590 | 76.9 | 4,719 | 4,389 | 330 | 93.0 | 6,481 | 4,221 | 2,260 | 65.1 |
| 70 - 74 | 6,507 | 4,689 | 1,818 | 72.1 | 2,720 | 2,465 | 255 | 90.6 | 3,787 | 2,224 | 1,563 | 58.7 |
| 75 - 79 | 6,042 | 4,109 | 1,933 | 68.0 | 2,470 | 2,187 | 283 | 88.5 | 3,572 | 1,922 | 1,650 | 53.8 |
| 80 - 84 | 3,506 | 2,127 | 1,379 | 60.7 | 1,276 | 1,101 | 175 | 86.3 | 2,230 | 1,026 | 1,204 | 46.0 |
| 85 - 89 | 1,634 | 980 | 654 | 60.0 | 548 | 464 | 84 | 84.7 | 1,086 | 516 | 570 | 47.5 |
| 90 + | 641 | 342 | 299 | 53.4 | 185 | 142 | 43 | 76.8 | 456 | 200 | 256 | 43.9 |
| Total 10 years and over | 417,840 | 364,402 | 53,438 | 87.2 | 183,830 | 172,918 | 10,912 | 94.1 | 234,010 | 191,484 | 42,526 | 81.8 |
| Total 15 years and over | 350,161 | 300,381 | 49,780 | 85.8 | 150,403 | 141,077 | 9,326 | 93.8 | 199,758 | 159,304 | 40,454 | 79.7 |

| Five-year age | | Both s | exes | | | N | /lale | | Female | | | |
|-------------------------|---------|----------|------------|------------|---------|----------|------------|------------|---------|----------|------------|------------|
| groups | Total | Literate | Illiterate | % Literate | Total | Literate | Illiterate | % Literate | Total | Literate | Illiterate | % Literate |
| MYAUK U | | | | | | | | | | | | |
| 5 - 9 | 78,684 | 58,880 | 19,804 | 74.8 | 39,780 | 29,709 | 10,071 | 74.7 | 38,904 | 29,171 | 9,733 | 75.0 |
| 10 -14 | 83,037 | 78,547 | 4,490 | 94.6 | 41,022 | 39,036 | 1,986 | 95.2 | 42,015 | 39,511 | 2,504 | 94.0 |
| 15 - 19 | 64,234 | 59,008 | 5,226 | 91.9 | 29,367 | 27,607 | 1,760 | 94.0 | 34,867 | 31,401 | 3,466 | 90.1 |
| 20 - 24 | 50,250 | 45,192 | 5,058 | 89.9 | 20,045 | 18,894 | 1,151 | 94.3 | 30,205 | 26,298 | 3,907 | 87.1 |
| 25 - 29 | 50,043 | 43,323 | 6,720 | 86.6 | 20,219 | 18,808 | 1,411 | 93.0 | 29,824 | 24,515 | 5,309 | 82.2 |
| 30 - 34 | 44,380 | 37,581 | 6,799 | 84.7 | 18,706 | 17,220 | 1,486 | 92.1 | 25,674 | 20,361 | 5,313 | 79.3 |
| 35 - 39 | 39,250 | 32,500 | 6,750 | 82.8 | 17,224 | 15,666 | 1,558 | 91.0 | 22,026 | 16,834 | 5,192 | 76.4 |
| 40 - 44 | 36,263 | 30,212 | 6,051 | 83.3 | 15,476 | 14,292 | 1,184 | 92.3 | 20,787 | 15,920 | 4,867 | 76.6 |
| 45 - 49 | 35,329 | 28,554 | 6,775 | 80.8 | 15,823 | 14,568 | 1,255 | 92.1 | 19,506 | 13,986 | 5,520 | 71.7 |
| 50 - 54 | 32,879 | 25,737 | 7,142 | 78.3 | 14,919 | 13,613 | 1,306 | 91.2 | 17,960 | 12,124 | 5,836 | 67.5 |
| 55 - 59 | 26,662 | 20,536 | 6,126 | 77.0 | 12,501 | 11,335 | 1,166 | 90.7 | 14,161 | 9,201 | 4,960 | 65.0 |
| 60 - 64 | 19,458 | 14,346 | 5,112 | 73.7 | 8,910 | 7,954 | 956 | 89.3 | 10,548 | 6,392 | 4,156 | 60.6 |
| 65 - 69 | 14,633 | 10,650 | 3,983 | 72.8 | 6,675 | 5,935 | 740 | 88.9 | 7,958 | 4,715 | 3,243 | 59.2 |
| 70 - 74 | 9,117 | 6,109 | 3,008 | 67.0 | 4,043 | 3,471 | 572 | 85.9 | 5,074 | 2,638 | 2,436 | 52.0 |
| 75 - 79 | 6,912 | 4,437 | 2,475 | 64.2 | 3,015 | 2,546 | 469 | 84.4 | 3,897 | 1,891 | 2,006 | 48.5 |
| 80 - 84 | 4,330 | 2,434 | 1,896 | 56.2 | 1,709 | 1,392 | 317 | 81.5 | 2,621 | 1,042 | 1,579 | 39.8 |
| 85 - 89 | 1,922 | 986 | 936 | 51.3 | 682 | 507 | 175 | 74.3 | 1,240 | 479 | 761 | 38.6 |
| 90 + | 753 | 341 | 412 | 45.3 | 231 | 162 | 69 | 70.1 | 522 | 179 | 343 | 34.3 |
| Total 10 years and over | 519,452 | 440,493 | 78,959 | 84.8 | 230,567 | 213,006 | 17,561 | 92.4 | 288,885 | 227,487 | 61,398 | 78.7 |
| Total 15 years and over | 436,415 | 361,946 | 74,469 | 82.9 | 189,545 | 173,970 | 15,575 | 91.8 | 246,870 | 187,976 | 58,894 | 76.1 |

| Five-year age | | Both s | exes | | | N | /lale | | Female | | | | | |
|-------------------------|--------|----------|------------|------------|--------|----------|------------|------------|--------|----------|------------|------------|--|--|
| groups | Total | Literate | Illiterate | % Literate | Total | Literate | Illiterate | % Literate | Total | Literate | Illiterate | % Literate | | |
| MAUNGTAW | ` | | | | | | | | | | | | | |
| 5 - 9 | 11,532 | 7,023 | 4,509 | 60.9 | 5,841 | 3,605 | 2,236 | 61.7 | 5,691 | 3,418 | 2,273 | 60.1 | | |
| 10 -14 | 10,815 | 8,705 | 2,110 | 80.5 | 5,505 | 4,649 | 856 | 84.5 | 5,310 | 4,056 | 1,254 | 76.4 | | |
| 15 - 19 | 8,862 | 6,887 | 1,975 | 77.7 | 4,140 | 3,442 | 698 | 83.1 | 4,722 | 3,445 | 1,277 | 73.0 | | |
| 20 - 24 | 7,122 | 5,110 | 2,012 | 71.7 | 2,951 | 2,264 | 687 | 76.7 | 4,171 | 2,846 | 1,325 | 68.2 | | |
| 25 - 29 | 7,399 | 5,091 | 2,308 | 68.8 | 3,164 | 2,346 | 818 | 74.1 | 4,235 | 2,745 | 1,490 | 64.8 | | |
| 30 - 34 | 6,176 | 4,222 | 1,954 | 68.4 | 2,781 | 2,096 | 685 | 75.4 | 3,395 | 2,126 | 1,269 | 62.6 | | |
| 35 - 39 | 5,620 | 3,697 | 1,923 | 65.8 | 2,600 | 1,884 | 716 | 72.5 | 3,020 | 1,813 | 1,207 | 60.0 | | |
| 40 - 44 | 5,008 | 3,377 | 1,631 | 67.4 | 2,387 | 1,791 | 596 | 75.0 | 2,621 | 1,586 | 1,035 | 60.5 | | |
| 45 - 49 | 4,450 | 2,891 | 1,559 | 65.0 | 2,143 | 1,577 | 566 | 73.6 | 2,307 | 1,314 | 993 | 57.0 | | |
| 50 - 54 | 3,881 | 2,404 | 1,477 | 61.9 | 1,886 | 1,339 | 547 | 71.0 | 1,995 | 1,065 | 930 | 53.4 | | |
| 55 - 59 | 3,053 | 1,857 | 1,196 | 60.8 | 1,444 | 1,006 | 438 | 69.7 | 1,609 | 851 | 758 | 52.9 | | |
| 60 - 64 | 2,293 | 1,412 | 881 | 61.6 | 1,119 | 811 | 308 | 72.5 | 1,174 | 601 | 573 | 51.2 | | |
| 65 - 69 | 1,468 | 838 | 630 | 57.1 | 673 | 458 | 215 | 68.1 | 795 | 380 | 415 | 47.8 | | |
| 70 - 74 | 728 | 362 | 366 | 49.7 | 316 | 192 | 124 | 60.8 | 412 | 170 | 242 | 41.3 | | |
| 75 - 79 | 558 | 290 | 268 | 52.0 | 246 | 163 | 83 | 66.3 | 312 | 127 | 185 | 40.7 | | |
| 80 - 84 | 440 | 209 | 231 | 47.5 | 160 | 97 | 63 | 60.6 | 280 | 112 | 168 | 40.0 | | |
| 85 - 89 | 224 | 99 | 125 | 44.2 | 80 | 53 | 27 | 66.3 | 144 | 46 | 98 | 31.9 | | |
| 90 + | 114 | 48 | 66 | 42.1 | 48 | 26 | 22 | 54.2 | 66 | 22 | 44 | 33.3 | | |
| Total 10 years and over | 68,211 | 47,499 | 20,712 | 69.6 | 31,643 | 24,194 | 7,449 | 76.5 | 36,568 | 23,305 | 13,263 | 63.7 | | |
| Total 15 years and over | 57,396 | 38,794 | 18,602 | 67.6 | 26,138 | 19,545 | 6,593 | 74.8 | 31,258 | 19,249 | 12,009 | 61.6 | | |

| Five-year age | | Both s | exes | | | N | /lale | | Female | | | | | |
|-------------------------|---------|----------|------------|------------|---------|----------|------------|------------|---------|----------|------------|------------|--|--|
| groups | Total | Literate | Illiterate | % Literate | Total | Literate | Illiterate | % Literate | Total | Literate | Illiterate | % Literate | | |
| KYAUKPYU | | | | | | | | | | | | | | |
| 5 - 9 | 45,409 | 34,934 | 10,475 | 76.9 | 23,093 | 17,681 | 5,412 | 76.6 | 22,316 | 17,253 | 5,063 | 77.3 | | |
| 10 -14 | 44,827 | 42,852 | 1,975 | 95.6 | 22,027 | 21,153 | 874 | 96.0 | 22,800 | 21,699 | 1,101 | 95.2 | | |
| 15 - 19 | 32,523 | 30,278 | 2,245 | 93.1 | 15,179 | 14,431 | 748 | 95.1 | 17,344 | 15,847 | 1,497 | 91.4 | | |
| 20 - 24 | 27,475 | 24,736 | 2,739 | 90.0 | 11,797 | 11,119 | 678 | 94.3 | 15,678 | 13,617 | 2,061 | 86.9 | | |
| 25 - 29 | 28,998 | 25,143 | 3,855 | 86.7 | 12,515 | 11,615 | 900 | 92.8 | 16,483 | 13,528 | 2,955 | 82.1 | | |
| 30 - 34 | 29,367 | 25,180 | 4,187 | 85.7 | 13,177 | 12,184 | 993 | 92.5 | 16,190 | 12,996 | 3,194 | 80.3 | | |
| 35 - 39 | 29,187 | 24,981 | 4,206 | 85.6 | 13,093 | 12,106 | 987 | 92.5 | 16,094 | 12,875 | 3,219 | 80.0 | | |
| 40 - 44 | 27,512 | 23,536 | 3,976 | 85.5 | 12,022 | 11,171 | 851 | 92.9 | 15,490 | 12,365 | 3,125 | 79.8 | | |
| 45 - 49 | 25,180 | 20,831 | 4,349 | 82.7 | 11,115 | 10,313 | 802 | 92.8 | 14,065 | 10,518 | 3,547 | 74.8 | | |
| 50 - 54 | 23,440 | 18,624 | 4,816 | 79.5 | 10,279 | 9,326 | 953 | 90.7 | 13,161 | 9,298 | 3,863 | 70.6 | | |
| 55 - 59 | 18,544 | 14,508 | 4,036 | 78.2 | 8,446 | 7,607 | 839 | 90.1 | 10,098 | 6,901 | 3,197 | 68.3 | | |
| 60 - 64 | 15,556 | 11,357 | 4,199 | 73.0 | 6,806 | 5,959 | 847 | 87.6 | 8,750 | 5,398 | 3,352 | 61.7 | | |
| 65 - 69 | 12,077 | 8,656 | 3,421 | 71.7 | 5,272 | 4,598 | 674 | 87.2 | 6,805 | 4,058 | 2,747 | 59.6 | | |
| 70 - 74 | 10,059 | 6,630 | 3,429 | 65.9 | 4,261 | 3,571 | 690 | 83.8 | 5,798 | 3,059 | 2,739 | 52.8 | | |
| 75 - 79 | 7,148 | 4,539 | 2,609 | 63.5 | 3,104 | 2,535 | 569 | 81.7 | 4,044 | 2,004 | 2,040 | 49.6 | | |
| 80 - 84 | 4,829 | 2,701 | 2,128 | 55.9 | 1,965 | 1,521 | 444 | 77.4 | 2,864 | 1,180 | 1,684 | 41.2 | | |
| 85 - 89 | 2,037 | 1,123 | 914 | 55.1 | 735 | 545 | 190 | 74.1 | 1,302 | 578 | 724 | 44.4 | | |
| 90 + | 880 | 439 | 441 | 49.9 | 270 | 201 | 69 | 74.4 | 610 | 238 | 372 | 39.0 | | |
| Total 10 years and over | 339,639 | 286,114 | 53,525 | 84.2 | 152,063 | 139,955 | 12,108 | 92.0 | 187,576 | 146,159 | 41,417 | 77.9 | | |
| Total 15 years and over | 294,812 | 243,262 | 51,550 | 82.5 | 130,036 | 118,802 | 11,234 | 91.4 | 164,776 | 124,460 | 40,316 | 75.5 | | |

| Five-year age | | Both s | exes | | | N | lale | | Female | | | | |
|-------------------------|---------|----------|------------|------------|---------|----------|------------|------------|---------|----------|------------|------------|--|
| groups | Total | Literate | Illiterate | % Literate | Total | Literate | Illiterate | % Literate | Total | Literate | Illiterate | % Literate | |
| THANDWE | | | | | | | | | | | | | |
| 5 - 9 | 31,019 | 24,624 | 6,395 | 79.4 | 15,681 | 12,351 | 3,330 | 78.8 | 15,338 | 12,273 | 3,065 | 80.0 | |
| 10 -14 | 32,315 | 31,375 | 940 | 97.1 | 16,164 | 15,707 | 457 | 97.2 | 16,151 | 15,668 | 483 | 97.0 | |
| 15 - 19 | 27,492 | 26,558 | 934 | 96.6 | 13,337 | 12,907 | 430 | 96.8 | 14,155 | 13,651 | 504 | 96.4 | |
| 20 - 24 | 24,533 | 23,390 | 1,143 | 95.3 | 11,320 | 10,896 | 424 | 96.3 | 13,213 | 12,494 | 719 | 94.6 | |
| 25 - 29 | 25,849 | 24,372 | 1,477 | 94.3 | 12,277 | 11,743 | 534 | 95.7 | 13,572 | 12,629 | 943 | 93.1 | |
| 30 - 34 | 26,027 | 24,672 | 1,355 | 94.8 | 12,563 | 12,104 | 459 | 96.3 | 13,464 | 12,568 | 896 | 93.3 | |
| 35 - 39 | 25,417 | 24,125 | 1,292 | 94.9 | 12,295 | 11,831 | 464 | 96.2 | 13,122 | 12,294 | 828 | 93.7 | |
| 40 - 44 | 24,148 | 22,963 | 1,185 | 95.1 | 11,668 | 11,308 | 360 | 96.9 | 12,480 | 11,655 | 825 | 93.4 | |
| 45 - 49 | 21,811 | 20,425 | 1,386 | 93.6 | 10,400 | 10,037 | 363 | 96.5 | 11,411 | 10,388 | 1,023 | 91.0 | |
| 50 - 54 | 19,410 | 17,914 | 1,496 | 92.3 | 9,123 | 8,760 | 363 | 96.0 | 10,287 | 9,154 | 1,133 | 89.0 | |
| 55 - 59 | 15,891 | 14,457 | 1,434 | 91.0 | 7,291 | 6,964 | 327 | 95.5 | 8,600 | 7,493 | 1,107 | 87.1 | |
| 60 - 64 | 12,923 | 11,485 | 1,438 | 88.9 | 5,974 | 5,670 | 304 | 94.9 | 6,949 | 5,815 | 1,134 | 83.7 | |
| 65 - 69 | 9,758 | 8,533 | 1,225 | 87.4 | 4,265 | 4,033 | 232 | 94.6 | 5,493 | 4,500 | 993 | 81.9 | |
| 70 - 74 | 7,315 | 6,028 | 1,287 | 82.4 | 3,141 | 2,898 | 243 | 92.3 | 4,174 | 3,130 | 1,044 | 75.0 | |
| 75 - 79 | 5,338 | 4,252 | 1,086 | 79.7 | 2,297 | 2,085 | 212 | 90.8 | 3,041 | 2,167 | 874 | 71.3 | |
| 80 - 84 | 3,831 | 2,760 | 1,071 | 72.0 | 1,530 | 1,317 | 213 | 86.1 | 2,301 | 1,443 | 858 | 62.7 | |
| 85 - 89 | 1,942 | 1,404 | 538 | 72.3 | 739 | 640 | 99 | 86.6 | 1,203 | 764 | 439 | 63.5 | |
| 90 + | 842 | 574 | 268 | 68.2 | 292 | 246 | 46 | 84.2 | 550 | 328 | 222 | 59.6 | |
| Total 10 years and over | 284,842 | 265,287 | 19,555 | 93.1 | 134,676 | 129,146 | 5,530 | 95.9 | 150,166 | 136,141 | 14,025 | 90.7 | |
| Total 15 years and over | 252,527 | 233,912 | 18,615 | 92.6 | 118,512 | 113,439 | 5,073 | 95.7 | 134,015 | 120,473 | 13,542 | 89.9 | |

Table D-2: Population in conventional households 15 years and over, by sex, literacy and urban/rural

| | | Both | sexes | | | N | Male | | Female | | | | | |
|------------|-----------|-----------|------------|------------|---------|----------|------------|------------|---------|----------|------------|------------|--|--|
| | Total | Literate | Illiterate | % Literate | Total | Literate | Illiterate | % Literate | Total | Literate | Illiterate | % Literate | | |
| RAKHINE | 1,391,311 | 1,178,295 | 213,016 | 84.7 | 614,634 | 566,833 | 47,801 | 92.2 | 776,677 | 611,462 | 165,215 | 78.7 | | |
| Urban | 246,557 | 222,741 | 23,816 | 90.3 | 107,502 | 101,336 | 6,166 | 94.3 | 139,055 | 121,405 | 17,650 | 87.3 | | |
| Rural | 1,144,754 | 955,554 | 189,200 | 83.5 | 507,132 | 465,497 | 41,635 | 91.8 | 637,622 | 490,057 | 147,565 | 76.9 | | |
| SITTWAY | 350,161 | 300,381 | 49,780 | 85.8 | 150,403 | 141,077 | 9,326 | 93.8 | 199,758 | 159,304 | 40,454 | 79.7 | | |
| Urban | 92,575 | 83,727 | 8,848 | 90.4 | 40,113 | 37,908 | 2,205 | 94.5 | 52,462 | 45,819 | 6,643 | 87.3 | | |
| Rural | 257,586 | 216,654 | 40,932 | 84.1 | 110,290 | 103,169 | 7,121 | 93.5 | 147,296 | 113,485 | 33,811 | 77.0 | | |
| Sittway | 100,761 | 89,663 | 11,098 | 89.0 | 43,773 | 41,171 | 2,602 | 94.1 | 56,988 | 48,492 | 8,496 | 85.1 | | |
| Urban | 70,079 | 63,603 | 6,476 | 90.8 | 30,429 | 28,810 | 1,619 | 94.7 | 39,650 | 34,793 | 4,857 | 87.8 | | |
| Rural | 30,682 | 26,060 | 4,622 | 84.9 | 13,344 | 12,361 | 983 | 92.6 | 17,338 | 13,699 | 3,639 | 79.0 | | |
| Ponnagyun | 84,864 | 72,206 | 12,658 | 85.1 | 36,806 | 34,628 | 2,178 | 94.1 | 48,058 | 37,578 | 10,480 | 78.2 | | |
| Urban | 8,806 | 7,840 | 966 | 89.0 | 3,828 | 3,609 | 219 | 94.3 | 4,978 | 4,231 | 747 | 85.0 | | |
| Rural | 76,058 | 64,366 | 11,692 | 84.6 | 32,978 | 31,019 | 1,959 | 94.1 | 43,080 | 33,347 | 9,733 | 77.4 | | |
| Pauktaw | 92,818 | 78,703 | 14,115 | 84.8 | 40,851 | 38,347 | 2,504 | 93.9 | 51,967 | 40,356 | 11,611 | 77.7 | | |
| Urban | 8,642 | 7,822 | 820 | 90.5 | 3,781 | 3,569 | 212 | 94.4 | 4,861 | 4,253 | 608 | 87.5 | | |
| Rural | 84,176 | 70,881 | 13,295 | 84.2 | 37,070 | 34,778 | 2,292 | 93.8 | 47,106 | 36,103 | 11,003 | 76.6 | | |
| Yathedaung | 71,718 | 59,809 | 11,909 | 83.4 | 28,973 | 26,931 | 2,042 | 93.0 | 42,745 | 32,878 | 9,867 | 76.9 | | |
| Urban | 5,048 | 4,462 | 586 | 88.4 | 2,075 | 1,920 | 155 | 92.5 | 2,973 | 2,542 | 431 | 85.5 | | |
| Rural | 66,670 | 55,347 | 11,323 | 83.0 | 26,898 | 25,011 | 1,887 | 93.0 | 39,772 | 30,336 | 9,436 | 76.3 | | |

| | | Both | sexes | | | P | Male | | Female | | | | | |
|------------|---------|----------|------------|------------|---------|----------|------------|------------|---------|----------|------------|------------|--|--|
| | Total | Literate | Illiterate | % Literate | Total | Literate | Illiterate | % Literate | Total | Literate | Illiterate | % Literate | | |
| MYAUK U | 436,415 | 361,946 | 74,469 | 82.9 | 189,545 | 173,970 | 15,575 | 91.8 | 246,870 | 187,976 | 58,894 | 76.1 | | |
| Urban | 61,931 | 54,312 | 7,619 | 87.7 | 26,715 | 24,683 | 2,032 | 92.4 | 35,216 | 29,629 | 5,587 | 84.1 | | |
| Rural | 374,484 | 307,634 | 66,850 | 82.1 | 162,830 | 149,287 | 13,543 | 91.7 | 211,654 | 158,347 | 53,307 | 74.8 | | |
| Myauk U | 125,408 | 108,156 | 17,252 | 86.2 | 54,072 | 50,428 | 3,644 | 93.3 | 71,336 | 57,728 | 13,608 | 80.9 | | |
| Urban | 24,859 | 22,655 | 2,204 | 91.1 | 10,768 | 10,290 | 478 | 95.6 | 14,091 | 12,365 | 1,726 | 87.8 | | |
| Rural | 100,549 | 85,501 | 15,048 | 85.0 | 43,304 | 40,138 | 3,166 | 92.7 | 57,245 | 45,363 | 11,882 | 79.2 | | |
| Kyauktaw | 115,079 | 97,524 | 17,555 | 84.7 | 48,083 | 44,507 | 3,576 | 92.6 | 66,996 | 53,017 | 13,979 | 79.1 | | |
| Urban | 13,992 | 12,664 | 1,328 | 90.5 | 5,934 | 5,622 | 312 | 94.7 | 8,058 | 7,042 | 1,016 | 87.4 | | |
| Rural | 101,087 | 84,860 | 16,227 | 83.9 | 42,149 | 38,885 | 3,264 | 92.3 | 58,938 | 45,975 | 12,963 | 78.0 | | |
| Minbya | 108,392 | 88,485 | 19,907 | 81.6 | 47,368 | 42,694 | 4,674 | 90.1 | 61,024 | 45,791 | 15,233 | 75.0 | | |
| Urban | 15,512 | 13,021 | 2,491 | 83.9 | 6,709 | 5,959 | 750 | 88.8 | 8,803 | 7,062 | 1,741 | 80.2 | | |
| Rural | 92,880 | 75,464 | 17,416 | 81.2 | 40,659 | 36,735 | 3,924 | 90.3 | 52,221 | 38,729 | 13,492 | 74.2 | | |
| Myebon | 87,536 | 67,781 | 19,755 | 77.4 | 40,022 | 36,341 | 3,681 | 90.8 | 47,514 | 31,440 | 16,074 | 66.2 | | |
| Urban | 7,568 | 5,972 | 1,596 | 78.9 | 3,304 | 2,812 | 492 | 85.1 | 4,264 | 3,160 | 1,104 | 74.1 | | |
| Rural | 79,968 | 61,809 | 18,159 | 77.3 | 36,718 | 33,529 | 3,189 | 91.3 | 43,250 | 28,280 | 14,970 | 65.4 | | |
| MAUNGTAW | 57,396 | 38,794 | 18,602 | 67.6 | 26,138 | 19,545 | 6,593 | 74.8 | 31,258 | 19,249 | 12,009 | 61.6 | | |
| Urban | 14,906 | 12,507 | 2,399 | 83.9 | 6,448 | 5,731 | 717 | 88.9 | 8,458 | 6,776 | 1,682 | 80.1 | | |
| Rural | 42,490 | 26,287 | 16,203 | 61.9 | 19,690 | 13,814 | 5,876 | 70.2 | 22,800 | 12,473 | 10,327 | 54.7 | | |
| Maungtaw | 22,931 | 15,209 | 7,722 | 66.3 | 10,710 | 7,816 | 2,894 | 73.0 | 12,221 | 7,393 | 4,828 | 60.5 | | |
| Urban | 7,857 | 6,576 | 1,281 | 83.7 | 3,510 | 3,116 | 394 | 88.8 | 4,347 | 3,460 | 887 | 79.6 | | |
| Rural | 15,074 | 8,633 | 6,441 | 57.3 | 7,200 | 4,700 | 2,500 | 65.3 | 7,874 | 3,933 | 3,941 | 49.9 | | |
| Buthidaung | 32,985 | 22,929 | 10,056 | 69.5 | 14,682 | 11,341 | 3,341 | 77.2 | 18,303 | 11,588 | 6,715 | 63.3 | | |
| Urban | 6,653 | 5,705 | 948 | 85.8 | 2,730 | 2,484 | 246 | 91.0 | 3,923 | 3,221 | 702 | 82.1 | | |
| Rural | 26,332 | 17,224 | 9,108 | 65.4 | 11,952 | 8,857 | 3,095 | 74.1 | 14,380 | 8,367 | 6,013 | 58.2 | | |

| | | Both | sexes | | | N | Male | | Female | | | | | |
|------------------------|---------|----------|------------|------------|---------|----------|------------|------------|---------|----------|------------|------------|--|--|
| | Total | Literate | Illiterate | % Literate | Total | Literate | Illiterate | % Literate | Total | Literate | Illiterate | % Literate | | |
| Taungpyoletwe(Sub-TSP) | 1,480 | 656 | 824 | 44.3 | 746 | 388 | 358 | 52.0 | 734 | 268 | 466 | 36.5 | | |
| Urban | 396 | 226 | 170 | 57.1 | 208 | 131 | 77 | 63.0 | 188 | 95 | 93 | 50.5 | | |
| Rural | 1,084 | 430 | 654 | 39.7 | 538 | 257 | 281 | 47.8 | 546 | 173 | 373 | 31.7 | | |
| KYAUKPYU | 294,812 | 243,262 | 51,550 | 82.5 | 130,036 | 118,802 | 11,234 | 91.4 | 164,776 | 124,460 | 40,316 | 75.5 | | |
| Urban | 30,826 | 28,152 | 2,674 | 91.3 | 13,369 | 12,742 | 627 | 95.3 | 17,457 | 15,410 | 2,047 | 88.3 | | |
| Rural | 263,986 | 215,110 | 48,876 | 81.5 | 116,667 | 106,060 | 10,607 | 90.9 | 147,319 | 109,050 | 38,269 | 74.0 | | |
| Kyaukpyu | 107,128 | 82,320 | 24,808 | 76.8 | 47,341 | 42,740 | 4,601 | 90.3 | 59,787 | 39,580 | 20,207 | 66.2 | | |
| Urban | 14,263 | 12,929 | 1,334 | 90.6 | 6,300 | 5,988 | 312 | 95.0 | 7,963 | 6,941 | 1,022 | 87.2 | | |
| Rural | 92,865 | 69,391 | 23,474 | 74.7 | 41,041 | 36,752 | 4,289 | 89.5 | 51,824 | 32,639 | 19,185 | 63.0 | | |
| Mannaung | 43,250 | 40,576 | 2,674 | 93.8 | 17,773 | 17,168 | 605 | 96.6 | 25,477 | 23,408 | 2,069 | 91.9 | | |
| Urban | 3,954 | 3,832 | 122 | 96.9 | 1,602 | 1,573 | 29 | 98.2 | 2,352 | 2,259 | 93 | 96.0 | | |
| Rural | 39,296 | 36,744 | 2,552 | 93.5 | 16,171 | 15,595 | 576 | 96.4 | 23,125 | 21,149 | 1,976 | 91.5 | | |
| Yanbye | 68,117 | 60,109 | 8,008 | 88.2 | 29,298 | 27,557 | 1,741 | 94.1 | 38,819 | 32,552 | 6,267 | 83.9 | | |
| Urban | 7,090 | 6,451 | 639 | 91.0 | 2,982 | 2,853 | 129 | 95.7 | 4,108 | 3,598 | 510 | 87.6 | | |
| Rural | 61,027 | 53,658 | 7,369 | 87.9 | 26,316 | 24,704 | 1,612 | 93.9 | 34,711 | 28,954 | 5,757 | 83.4 | | |
| An | 76,317 | 60,257 | 16,060 | 79.0 | 35,624 | 31,337 | 4,287 | 88.0 | 40,693 | 28,920 | 11,773 | 71.1 | | |
| Urban | 5,519 | 4,940 | 579 | 89.5 | 2,485 | 2,328 | 157 | 93.7 | 3,034 | 2,612 | 422 | 86.1 | | |
| Rural | 70,798 | 55,317 | 15,481 | 78.1 | 33,139 | 29,009 | 4,130 | 87.5 | 37,659 | 26,308 | 11,351 | 69.9 | | |

| | | Both | sexes | | | N | /lale | | Female | | | | | |
|--------------------|---------|----------|------------|------------|---------|----------|------------|------------|---------|----------|------------|------------|--|--|
| | Total | Literate | Illiterate | % Literate | Total | Literate | Illiterate | % Literate | Total | Literate | Illiterate | % Literate | | |
| THANDWE | 252,527 | 233,912 | 18,615 | 92.6 | 118,512 | 113,439 | 5,073 | 95.7 | 134,015 | 120,473 | 13,542 | 89.9 | | |
| Urban | 46,319 | 44,043 | 2,276 | 95.1 | 20,857 | 20,272 | 585 | 97.2 | 25,462 | 23,771 | 1,691 | 93.4 | | |
| Rural | 206,208 | 189,869 | 16,339 | 92.1 | 97,655 | 93,167 | 4,488 | 95.4 | 108,553 | 96,702 | 11,851 | 89.1 | | |
| Thandwe | 94,818 | 88,725 | 6,093 | 93.6 | 44,198 | 42,431 | 1,767 | 96.0 | 50,620 | 46,294 | 4,326 | 91.5 | | |
| Urban | 10,674 | 10,393 | 281 | 97.4 | 4,668 | 4,603 | 65 | 98.6 | 6,006 | 5,790 | 216 | 96.4 | | |
| Rural | 84,144 | 78,332 | 5,812 | 93.1 | 39,530 | 37,828 | 1,702 | 95.7 | 44,614 | 40,504 | 4,110 | 90.8 | | |
| Taungup | 79,013 | 72,488 | 6,525 | 91.7 | 36,566 | 34,844 | 1,722 | 95.3 | 42,447 | 37,644 | 4,803 | 88.7 | | |
| Urban | 20,756 | 19,555 | 1,201 | 94.2 | 9,226 | 8,894 | 332 | 96.4 | 11,530 | 10,661 | 869 | 92.5 | | |
| Rural | 58,257 | 52,933 | 5,324 | 90.9 | 27,340 | 25,950 | 1,390 | 94.9 | 30,917 | 26,983 | 3,934 | 87.3 | | |
| Gwa | 31,120 | 29,754 | 1,366 | 95.6 | 15,170 | 14,746 | 424 | 97.2 | 15,950 | 15,008 | 942 | 94.1 | | |
| Urban | 6,805 | 6,527 | 278 | 95.9 | 3,165 | 3,080 | 85 | 97.3 | 3,640 | 3,447 | 193 | 94.7 | | |
| Rural | 24,315 | 23,227 | 1,088 | 95.5 | 12,005 | 11,666 | 339 | 97.2 | 12,310 | 11,561 | 749 | 93.9 | | |
| Maei(Sub-Tsp) | 29,595 | 25,681 | 3,914 | 86.8 | 14,032 | 13,111 | 921 | 93.4 | 15,563 | 12,570 | 2,993 | 80.8 | | |
| Urban | 3,635 | 3,241 | 394 | 89.2 | 1,738 | 1,666 | 72 | 95.9 | 1,897 | 1,575 | 322 | 83.0 | | |
| Rural | 25,960 | 22,440 | 3,520 | 86.4 | 12,294 | 11,445 | 849 | 93.1 | 13,666 | 10,995 | 2,671 | 80.5 | | |
| Kyeintali(Sub-Tsp) | 17,981 | 17,264 | 717 | 96.0 | 8,546 | 8,307 | 239 | 97.2 | 9,435 | 8,957 | 478 | 94.9 | | |
| Urban | 4,449 | 4,327 | 122 | 97.3 | 2,060 | 2,029 | 31 | 98.5 | 2,389 | 2,298 | 91 | 96.2 | | |
| Rural | 13,532 | 12,937 | 595 | 95.6 | 6,486 | 6,278 | 208 | 96.8 | 7,046 | 6,659 | 387 | 94.5 | | |

Table D-3: Population in conventional households 5 years and over by sex, school/college attendance and age

| | | Bot | th sexes | | | | | Male | | | Female | | | | | | |
|---------|-----------|----------------------------|------------------------|-------------------|-----------------------|---------|----------------------------|------------------------|-------------------|-----------------------|-----------|----------------------------|------------------------|-------------------|-----------------------|--|--|
| Age | Total | Currently attending | Attended previously | Never attended | % Currently attending | Total | Currently attending | Attended previously | Never attended | % Currently attending | Total | Currently attending | Attended previously | Never attended | % Currently attending | | |
| RAKHINE | 1,856,623 | 407,436 | 1,161,661 | 287,526 | 21.9 | 847,614 | 206,257 | 550,598 | 90,759 | 24.3 | 1,009,009 | 201,179 | 611,063 | 196,767 | 19.9 | | |
| 5 | 44,500 | 15,795 | 1,942 | 26,763 | 35.5 | 22,626 | 7,891 | 981 | 13,754 | 34.9 | 21,874 | 7,904 | 961 | 13,009 | 36.1 | | |
| 6 | 44,437 | 33,113 | 3,076 | 8,248 | 74.5 | 22,495 | 16,712 | 1,558 | 4,225 | 74.3 | 21,942 | 16,401 | 1,518 | 4,023 | 74.7 | | |
| 7 | 46,831 | 38,888 | 3,961 | 3,982 | 83.0 | 24,074 | 20,065 | 2,025 | 1,984 | 83.3 | 22,757 | 18,823 | 1,936 | 1,998 | 82.7 | | |
| 8 | 45,836 | 38,851 | 4,119 | 2,866 | 84.8 | 22,610 | 19,177 | 2,080 | 1,353 | 84.8 | 23,226 | 19,674 | 2,039 | 1,513 | 84.7 | | |
| 9 | 45,035 | 38,573 | 4,290 | 2,172 | 85.7 | 23,030 | 19,706 | 2,226 | 1,098 | 85.6 | 22,005 | 18,867 | 2,064 | 1,074 | 85.7 | | |
| 10 | 47,347 | 39,847 | 5,223 | 2,277 | 84.2 | 23,914 | 20,263 | 2,562 | 1,089 | 84.7 | 23,433 | 19,584 | 2,661 | 1,188 | 83.6 | | |
| 11 | 42,920 | 35,548 | 5,686 | 1,686 | 82.8 | 21,480 | 17,888 | 2,824 | 768 | 83.3 | 21,440 | 17,660 | 2,862 | 918 | 82.4 | | |
| 12 | 51,404 | 39,934 | 9,027 | 2,443 | 77.7 | 25,466 | 20,117 | 4,309 | 1,040 | 79.0 | 25,938 | 19,817 | 4,718 | 1,403 | 76.4 | | |
| 13 | 53,045 | 36,879 | 13,420 | 2,746 | 69.5 | 26,176 | 18,918 | 6,095 | 1,163 | 72.3 | 26,869 | 17,961 | 7,325 | 1,583 | 66.8 | | |
| 14 | 43,957 | 25,498 | 16,124 | 2,335 | 58.0 | 21,109 | 13,060 | 7,130 | 919 | 61.9 | 22,848 | 12,438 | 8,994 | 1,416 | 54.4 | | |
| 15 | 41,977 | 18,470 | 20,558 | 2,949 | 44.0 | 20,324 | 9,755 | 9,395 | 1,174 | 48.0 | 21,653 | 8,715 | 11,163 | 1,775 | 40.2 | | |
| 16 | 36,445 | 12,274 | 21,554 | 2,617 | 33.7 | 17,159 | 6,236 | 9,938 | 985 | 36.3 | 19,286 | 6,038 | 11,616 | 1,632 | 31.3 | | |
| 17 | 33,800 | 8,868 | 22,509 | 2,423 | 26.2 | 15,809 | 4,541 | 10,374 | 894 | 28.7 | 17,991 | 4,327 | 12,135 | 1,529 | 24.1 | | |
| 18 | 43,777 | 7,057 | 32,708 | 4,012 | 16.1 | 19,916 | 3,501 | 15,016 | 1,399 | 17.6 | 23,861 | 3,556 | 17,692 | 2,613 | 14.9 | | |
| 19 | 30,361 | 4,295 | 23,659 | 2,407 | 14.1 | 13,566 | 2,114 | 10,606 | 846 | 15.6 | 16,795 | 2,181 | 13,053 | 1,561 | 13.0 | | |
| 20 | 36,907 | 3,008 | 29,893 | 4,006 | 8.2 | 15,632 | 1,450 | 12,982 | 1,200 | 9.3 | 21,275 | 1,558 | 16,911 | 2,806 | 7.3 | | |
| 21 | 25,510 | 1,588 | 21,655 | 2,267 | 6.2 | 10,831 | 794 | 9,349 | 688 | 7.3 | 14,679 | 794 | 12,306 | 1,579 | 5.4 | | |

| | | Botl | h sexes | | | | | Male | | | Female | | | | | | |
|---------|---------|---------------------|------------------------|-------------------|-----------------------|---------|----------------------------|------------------------|-------------------|-----------------------|---------|----------------------------|------------------------|-------------------|-----------------------|--|--|
| Age | Total | Currently attending | Attended previously | Never attended | % Currently attending | Total | Currently attending | Attended previously | Never attended | % Currently attending | Total | Currently attending | Attended previously | Never attended | % Currently attending | | |
| 22 | 30,238 | 1,235 | 25,969 | 3,034 | 4.1 | 12,482 | 587 | 10,993 | 902 | 4.7 | 17,756 | 648 | 14,976 | 2,132 | 3.6 | | |
| 23 | 30,412 | 810 | 26,499 | 3,103 | 2.7 | 12,540 | 403 | 11,277 | 860 | 3.2 | 17,872 | 407 | 15,222 | 2,243 | 2.3 | | |
| 24 | 27,447 | 563 | 24,069 | 2,815 | 2.1 | 11,087 | 260 | 10,080 | 747 | 2.3 | 16,360 | 303 | 13,989 | 2,068 | 1.9 | | |
| 25 | 38,270 | 561 | 32,538 | 5,171 | 1.5 | 16,223 | 274 | 14,453 | 1,496 | 1.7 | 22,047 | 287 | 18,085 | 3,675 | 1.3 | | |
| 26 | 26,580 | 368 | 23,089 | 3,123 | 1.4 | 11,165 | 168 | 10,109 | 888 | 1.5 | 15,415 | 200 | 12,980 | 2,235 | 1.3 | | |
| 27 | 28,640 | 363 | 24,621 | 3,656 | 1.3 | 12,090 | 183 | 10,898 | 1,009 | 1.5 | 16,550 | 180 | 13,723 | 2,647 | 1.1 | | |
| 28 | 33,527 | 355 | 28,455 | 4,717 | 1.1 | 14,113 | 156 | 12,772 | 1,185 | 1.1 | 19,414 | 199 | 15,683 | 3,532 | 1.0 | | |
| 29 | 25,466 | 250 | 22,056 | 3,160 | 1.0 | 10,877 | 102 | 9,919 | 856 | 0.9 | 14,589 | 148 | 12,137 | 2,304 | 1.0 | | |
| 30 - 34 | 142,526 | 979 | 121,993 | 19,554 | 0.7 | 62,497 | 427 | 56,686 | 5,384 | 0.7 | 80,029 | 552 | 65,307 | 14,170 | 0.7 | | |
| 35 - 39 | 130,048 | 601 | 110,438 | 19,009 | 0.5 | 58,486 | 278 | 52,813 | 5,395 | 0.5 | 71,562 | 323 | 57,625 | 13,614 | 0.5 | | |
| 40 - 44 | 123,721 | 504 | 105,425 | 17,792 | 0.4 | 54,680 | 210 | 49,983 | 4,487 | 0.4 | 69,041 | 294 | 55,442 | 13,305 | 0.4 | | |
| 45 - 49 | 115,443 | 446 | 94,887 | 20,110 | 0.4 | 52,410 | 200 | 47,175 | 5,035 | 0.4 | 63,033 | 246 | 47,712 | 15,075 | 0.4 | | |
| 50+ | 390,216 | 1,915 | 282,218 | 106,083 | 0.5 | 172,747 | 821 | 143,990 | 27,936 | 0.5 | 217,469 | 1,094 | 138,228 | 78,147 | 0.5 | | |
| SITTWAY | 477,835 | 108,924 | 302,137 | 66,774 | 22.8 | 214,270 | 55,644 | 139,914 | 18,712 | 26.0 | 263,565 | 53,280 | 162,223 | 48,062 | 20.2 | | |
| 5 | 11,545 | 3,948 | 503 | 7,094 | 34.2 | 5,730 | 1,931 | 258 | 3,541 | 33.7 | 5,815 | 2,017 | 245 | 3,553 | 34.7 | | |
| 6 | 11,609 | 8,304 | 924 | 2,381 | 71.5 | 5,876 | 4,129 | 479 | 1,268 | 70.3 | 5,733 | 4,175 | 445 | 1,113 | 72.8 | | |
| 7 | 12,434 | 10,214 | 1,110 | 1,110 | 82.1 | 6,378 | 5,271 | 559 | 548 | 82.6 | 6,056 | 4,943 | 551 | 562 | 81.6 | | |
| 8 | 12,182 | 10,210 | 1,226 | 746 | 83.8 | 6,104 | 5,086 | 641 | 377 | 83.3 | 6,078 | 5,124 | 585 | 369 | 84.3 | | |
| 9 | 12,225 | 10,354 | 1,270 | 601 | 84.7 | 6,352 | 5,381 | 662 | 309 | 84.7 | 5,873 | 4,973 | 608 | 292 | 84.7 | | |
| 10 | 12,807 | 10,611 | 1,637 | 559 | 82.9 | 6,446 | 5,342 | 813 | 291 | 82.9 | 6,361 | 5,269 | 824 | 268 | 82.8 | | |
| 11 | 12,246 | 9,903 | 1,885 | 458 | 80.9 | 6,124 | 5,007 | 912 | 205 | 81.8 | 6,122 | 4,896 | 973 | 253 | 80.0 | | |
| 12 | 14,626 | 10,994 | 2,970 | 662 | 75.2 | 7,253 | 5,559 | 1,416 | 278 | 76.6 | 7,373 | 5,435 | 1,554 | 384 | 73.7 | | |

| | | Bot | h sexes | | | | l | Male | | | | l | Female | | |
|---------|--------|---------------------|------------------------|-------------------|-----------------------|--------|----------------------------|------------------------|-------------------|-----------------------|--------|---------------------|------------------------|-------------------|-----------------------|
| Age | Total | Currently attending | Attended previously | Never attended | % Currently attending | Total | Currently attending | Attended previously | Never attended | % Currently attending | Total | Currently attending | Attended previously | Never attended | % Currently attending |
| 13 | 15,140 | 9,904 | 4,455 | 781 | 65.4 | 7,477 | 5,164 | 1,982 | 331 | 69.1 | 7,663 | 4,740 | 2,473 | 450 | 61.9 |
| 14 | 12,860 | 6,797 | 5,390 | 673 | 52.9 | 6,127 | 3,563 | 2,304 | 260 | 58.2 | 6,733 | 3,234 | 3,086 | 413 | 48.0 |
| 15 | 12,047 | 4,904 | 6,343 | 800 | 40.7 | 5,787 | 2,682 | 2,794 | 311 | 46.3 | 6,260 | 2,222 | 3,549 | 489 | 35.5 |
| 16 | 10,243 | 3,171 | 6,341 | 731 | 31.0 | 4,862 | 1,695 | 2,892 | 275 | 34.9 | 5,381 | 1,476 | 3,449 | 456 | 27.4 |
| 17 | 9,790 | 2,403 | 6,705 | 682 | 24.5 | 4,522 | 1,281 | 2,996 | 245 | 28.3 | 5,268 | 1,122 | 3,709 | 437 | 21.3 |
| 18 | 12,594 | 2,043 | 9,447 | 1,104 | 16.2 | 5,763 | 1,050 | 4,339 | 374 | 18.2 | 6,831 | 993 | 5,108 | 730 | 14.5 |
| 19 | 8,575 | 1,320 | 6,578 | 677 | 15.4 | 3,817 | 659 | 2,948 | 210 | 17.3 | 4,758 | 661 | 3,630 | 467 | 13.9 |
| 20 | 9,475 | 845 | 7,662 | 968 | 8.9 | 3,931 | 418 | 3,247 | 266 | 10.6 | 5,544 | 427 | 4,415 | 702 | 7.7 |
| 21 | 7,161 | 529 | 5,995 | 637 | 7.4 | 2,949 | 260 | 2,493 | 196 | 8.8 | 4,212 | 269 | 3,502 | 441 | 6.4 |
| 22 | 8,432 | 399 | 7,187 | 846 | 4.7 | 3,375 | 189 | 2,969 | 217 | 5.6 | 5,057 | 210 | 4,218 | 629 | 4.2 |
| 23 | 8,305 | 245 | 7,293 | 767 | 3.0 | 3,262 | 131 | 2,932 | 199 | 4.0 | 5,043 | 114 | 4,361 | 568 | 2.3 |
| 24 | 7,761 | 149 | 6,826 | 786 | 1.9 | 2,942 | 73 | 2,697 | 172 | 2.5 | 4,819 | 76 | 4,129 | 614 | 1.6 |
| 25 | 9,913 | 187 | 8,523 | 1,203 | 1.9 | 4,085 | 98 | 3,668 | 319 | 2.4 | 5,828 | 89 | 4,855 | 884 | 1.5 |
| 26 | 7,256 | 106 | 6,317 | 833 | 1.5 | 2,901 | 50 | 2,647 | 204 | 1.7 | 4,355 | 56 | 3,670 | 629 | 1.3 |
| 27 | 7,627 | 106 | 6,569 | 952 | 1.4 | 3,055 | 54 | 2,782 | 219 | 1.8 | 4,572 | 52 | 3,787 | 733 | 1.1 |
| 28 | 8,675 | 84 | 7,443 | 1,148 | 1.0 | 3,482 | 40 | 3,202 | 240 | 1.1 | 5,193 | 44 | 4,241 | 908 | 0.8 |
| 29 | 6,723 | 70 | 5,819 | 834 | 1.0 | 2,770 | 32 | 2,555 | 183 | 1.2 | 3,953 | 38 | 3,264 | 651 | 1.0 |
| 30 - 34 | 36,576 | 265 | 31,524 | 4,787 | 0.7 | 15,270 | 118 | 14,086 | 1,066 | 8.0 | 21,306 | 147 | 17,438 | 3,721 | 0.7 |
| 35 - 39 | 30,574 | 145 | 26,074 | 4,355 | 0.5 | 13,274 | 71 | 12,202 | 1,001 | 0.5 | 17,300 | 74 | 13,872 | 3,354 | 0.4 |
| 40 - 44 | 30,790 | 133 | 26,440 | 4,217 | 0.4 | 13,127 | 55 | 12,282 | 790 | 0.4 | 17,663 | 78 | 14,158 | 3,427 | 0.4 |
| 45 - 49 | 28,673 | 126 | 23,946 | 4,601 | 0.4 | 12,929 | 50 | 11,945 | 934 | 0.4 | 15,744 | 76 | 12,001 | 3,667 | 0.5 |
| 50+ | 88,971 | 455 | 67,735 | 20,781 | 0.5 | 38,300 | 205 | 34,212 | 3,883 | 0.5 | 50,671 | 250 | 33,523 | 16,898 | 0.5 |

| | | Bot | h sexes | | | - | | Male | | | | | Female | | |
|---------|---------|------------------------|------------------------|-------------------|-----------------------|---------|----------------------------|------------------------|-------------------|-----------------------|---------|------------------------|------------------------|-------------------|-----------------------|
| Age | Total | Currently attending | Attended previously | Never attended | % Currently attending | Total | Currently attending | Attended previously | Never attended | % Currently attending | Total | Currently attending | Attended previously | Never attended | % Currently attending |
| MYAUK U | 598,136 | 138,516 | 359,534 | 100,086 | 23.2 | 270,347 | 70,534 | 168,413 | 31,400 | 26.1 | 327,789 | 67,982 | 191,121 | 68,686 | 20.7 |
| 5 | 15,625 | 6,083 | 707 | 8,835 | 38.9 | 7,947 | 3,045 | 364 | 4,538 | 38.3 | 7,678 | 3,038 | 343 | 4,297 | 39.6 |
| 6 | 15,186 | 11,461 | 994 | 2,731 | 75.5 | 7,693 | 5,828 | 512 | 1,353 | 75.8 | 7,493 | 5,633 | 482 | 1,378 | 75.2 |
| 7 | 16,169 | 13,545 | 1,308 | 1,316 | 83.8 | 8,333 | 6,978 | 689 | 666 | 83.7 | 7,836 | 6,567 | 619 | 650 | 83.8 |
| 8 | 15,854 | 13,601 | 1,325 | 928 | 85.8 | 7,772 | 6,688 | 670 | 414 | 86.1 | 8,082 | 6,913 | 655 | 514 | 85.5 |
| 9 | 15,850 | 13,693 | 1,474 | 683 | 86.4 | 8,035 | 6,941 | 741 | 353 | 86.4 | 7,815 | 6,752 | 733 | 330 | 86.4 |
| 10 | 16,666 | 14,256 | 1,731 | 679 | 85.5 | 8,365 | 7,208 | 815 | 342 | 86.2 | 8,301 | 7,048 | 916 | 337 | 84.9 |
| 11 | 14,808 | 12,300 | 1,916 | 592 | 83.1 | 7,419 | 6,180 | 949 | 290 | 83.3 | 7,389 | 6,120 | 967 | 302 | 82.8 |
| 12 | 18,053 | 14,156 | 3,078 | 819 | 78.4 | 8,940 | 7,116 | 1,441 | 383 | 79.6 | 9,113 | 7,040 | 1,637 | 436 | 77.3 |
| 13 | 18,679 | 12,862 | 4,848 | 969 | 68.9 | 9,138 | 6,628 | 2,099 | 411 | 72.5 | 9,541 | 6,234 | 2,749 | 558 | 65.3 |
| 14 | 14,831 | 8,327 | 5,655 | 849 | 56.1 | 7,160 | 4,413 | 2,409 | 338 | 61.6 | 7,671 | 3,914 | 3,246 | 511 | 51.0 |
| 15 | 14,656 | 5,851 | 7,696 | 1,109 | 39.9 | 7,047 | 3,175 | 3,417 | 455 | 45.1 | 7,609 | 2,676 | 4,279 | 654 | 35.2 |
| 16 | 12,653 | 3,549 | 8,120 | 984 | 28.0 | 5,905 | 1,921 | 3,618 | 366 | 32.5 | 6,748 | 1,628 | 4,502 | 618 | 24.1 |
| 17 | 11,270 | 2,367 | 8,025 | 878 | 21.0 | 5,157 | 1,253 | 3,579 | 325 | 24.3 | 6,113 | 1,114 | 4,446 | 553 | 18.2 |
| 18 | 15,313 | 1,800 | 11,997 | 1,516 | 11.8 | 6,800 | 945 | 5,304 | 551 | 13.9 | 8,513 | 855 | 6,693 | 965 | 10.0 |
| 19 | 10,342 | 1,047 | 8,449 | 846 | 10.1 | 4,458 | 537 | 3,616 | 305 | 12.0 | 5,884 | 510 | 4,833 | 541 | 8.7 |
| 20 | 12,294 | 736 | 10,245 | 1,313 | 6.0 | 5,009 | 369 | 4,266 | 374 | 7.4 | 7,285 | 367 | 5,979 | 939 | 5.0 |
| 21 | 8,353 | 337 | 7,225 | 791 | 4.0 | 3,433 | 178 | 3,032 | 223 | 5.2 | 4,920 | 159 | 4,193 | 568 | 3.2 |
| 22 | 9,955 | 291 | 8,643 | 1,021 | 2.9 | 3,883 | 138 | 3,458 | 287 | 3.6 | 6,072 | 153 | 5,185 | 734 | 2.5 |
| 23 | 10,351 | 219 | 9,023 | 1,109 | 2.1 | 4,105 | 104 | 3,706 | 295 | 2.5 | 6,246 | 115 | 5,317 | 814 | 1.8 |
| 24 | 9,297 | 149 | 8,136 | 1,012 | 1.6 | 3,615 | 69 | 3,285 | 261 | 1.9 | 5,682 | 80 | 4,851 | 751 | 1.4 |
| 25 | 13,006 | 145 | 11,062 | 1,799 | 1.1 | 5,295 | 69 | 4,740 | 486 | 1.3 | 7,711 | 76 | 6,322 | 1,313 | 1.0 |

| | | Bot | h sexes | | | | l | Male | | | | | Female | | |
|----------|---------|---------------------|------------------------|-------------------|-----------------------|--------|---------------------|------------------------|-------------------|-----------------------|--------|---------------------|------------------------|-------------------|-----------------------|
| Age | Total | Currently attending | Attended previously | Never attended | % Currently attending | Total | Currently attending | Attended previously | Never attended | % Currently attending | Total | Currently attending | Attended previously | Never attended | % Currently attending |
| 26 | 8,677 | 104 | 7,503 | 1,070 | 1.2 | 3,541 | 39 | 3,215 | 287 | 1.1 | 5,136 | 65 | 4,288 | 783 | 1.3 |
| 27 | 9,263 | 107 | 7,877 | 1,279 | 1.2 | 3,702 | 54 | 3,326 | 322 | 1.5 | 5,561 | 53 | 4,551 | 957 | 1.0 |
| 28 | 10,999 | 102 | 9,168 | 1,729 | 0.9 | 4,364 | 42 | 3,917 | 405 | 1.0 | 6,635 | 60 | 5,251 | 1,324 | 0.9 |
| 29 | 8,098 | 63 | 6,897 | 1,138 | 8.0 | 3,317 | 26 | 2,992 | 299 | 8.0 | 4,781 | 37 | 3,905 | 839 | 0.8 |
| 30 - 34 | 44,380 | 316 | 36,951 | 7,113 | 0.7 | 18,706 | 130 | 16,625 | 1,951 | 0.7 | 25,674 | 186 | 20,326 | 5,162 | 0.7 |
| 35 - 39 | 39,250 | 173 | 31,993 | 7,084 | 0.4 | 17,224 | 81 | 15,135 | 2,008 | 0.5 | 22,026 | 92 | 16,858 | 5,076 | 0.4 |
| 40 - 44 | 36,263 | 143 | 29,716 | 6,404 | 0.4 | 15,476 | 59 | 13,811 | 1,606 | 0.4 | 20,787 | 84 | 15,905 | 4,798 | 0.4 |
| 45 - 49 | 35,329 | 126 | 27,713 | 7,490 | 0.4 | 15,823 | 56 | 13,880 | 1,887 | 0.4 | 19,506 | 70 | 13,833 | 5,603 | 0.4 |
| 50+ | 116,666 | 607 | 80,059 | 36,000 | 0.5 | 52,685 | 264 | 42,802 | 9,619 | 0.5 | 63,981 | 343 | 37,257 | 26,381 | 0.5 |
| MAUNGTAW | 79,743 | 17,576 | 37,774 | 24,393 | 22.0 | 37,484 | 9,315 | 18,864 | 9,305 | 24.9 | 42,259 | 8,261 | 18,910 | 15,088 | 19.5 |
| 5 | 2,309 | 663 | 112 | 1,534 | 28.7 | 1,213 | 360 | 46 | 807 | 29.7 | 1,096 | 303 | 66 | 727 | 27.6 |
| 6 | 2,250 | 1,286 | 130 | 834 | 57.2 | 1,107 | 652 | 58 | 397 | 58.9 | 1,143 | 634 | 72 | 437 | 55.5 |
| 7 | 2,451 | 1,584 | 239 | 628 | 64.6 | 1,254 | 818 | 134 | 302 | 65.2 | 1,197 | 766 | 105 | 326 | 64.0 |
| 8 | 2,363 | 1,662 | 231 | 470 | 70.3 | 1,172 | 850 | 117 | 205 | 72.5 | 1,191 | 812 | 114 | 265 | 68.2 |
| 9 | 2,159 | 1,526 | 224 | 409 | 70.7 | 1,095 | 791 | 124 | 180 | 72.2 | 1,064 | 735 | 100 | 229 | 69.1 |
| 10 | 2,449 | 1,684 | 274 | 491 | 68.8 | 1,265 | 921 | 145 | 199 | 72.8 | 1,184 | 763 | 129 | 292 | 64.4 |
| 11 | 1,767 | 1,251 | 251 | 265 | 70.8 | 904 | 648 | 149 | 107 | 71.7 | 863 | 603 | 102 | 158 | 69.9 |
| 12 | 2,375 | 1,573 | 390 | 412 | 66.2 | 1,168 | 825 | 198 | 145 | 70.6 | 1,207 | 748 | 192 | 267 | 62.0 |
| 13 | 2,218 | 1,392 | 430 | 396 | 62.8 | 1,162 | 788 | 208 | 166 | 67.8 | 1,056 | 604 | 222 | 230 | 57.2 |
| 14 | 2,006 | 1,167 | 516 | 323 | 58.2 | 1,006 | 659 | 236 | 111 | 65.5 | 1,000 | 508 | 280 | 212 | 50.8 |
| 15 | 1,968 | 894 | 635 | 439 | 45.4 | 950 | 493 | 293 | 164 | 51.9 | 1,018 | 401 | 342 | 275 | 39.4 |
| 16 | 1,736 | 718 | 682 | 336 | 41.4 | 842 | 390 | 333 | 119 | 46.3 | 894 | 328 | 349 | 217 | 36.7 |

| | | Bot | h sexes | | | | | Male | | | | | Female | | |
|---------|--------|------------------------|------------------------|-------------------|-----------------------|-------|----------------------------|------------------------|-------------------|-----------------------|-------|------------------------|------------------------|-------------------|-----------------------|
| Age | Total | Currently attending | Attended previously | Never attended | % Currently attending | Total | Currently attending | Attended previously | Never attended | % Currently attending | Total | Currently attending | Attended previously | Never attended | % Currently attending |
| 17 | 1,718 | 589 | 788 | 341 | 34.3 | 838 | 323 | 391 | 124 | 38.5 | 880 | 266 | 397 | 217 | 30.2 |
| 18 | 2,017 | 461 | 1,091 | 465 | 22.9 | 871 | 240 | 490 | 141 | 27.6 | 1,146 | 221 | 601 | 324 | 19.3 |
| 19 | 1,423 | 274 | 834 | 315 | 19.3 | 639 | 141 | 379 | 119 | 22.1 | 784 | 133 | 455 | 196 | 17.0 |
| 20 | 1,811 | 191 | 1,064 | 556 | 10.5 | 751 | 99 | 465 | 187 | 13.2 | 1,060 | 92 | 599 | 369 | 8.7 |
| 21 | 1,172 | 110 | 771 | 291 | 9.4 | 476 | 49 | 326 | 101 | 10.3 | 696 | 61 | 445 | 190 | 8.8 |
| 22 | 1,465 | 89 | 969 | 407 | 6.1 | 612 | 40 | 428 | 144 | 6.5 | 853 | 49 | 541 | 263 | 5.7 |
| 23 | 1,418 | 52 | 982 | 384 | 3.7 | 588 | 25 | 440 | 123 | 4.3 | 830 | 27 | 542 | 261 | 3.3 |
| 24 | 1,256 | 50 | 874 | 332 | 4.0 | 524 | 26 | 375 | 123 | 5.0 | 732 | 24 | 499 | 209 | 3.3 |
| 25 | 1,945 | 39 | 1,211 | 695 | 2.0 | 843 | 22 | 573 | 248 | 2.6 | 1,102 | 17 | 638 | 447 | 1.5 |
| 26 | 1,288 | 38 | 898 | 352 | 3.0 | 519 | 18 | 374 | 127 | 3.5 | 769 | 20 | 524 | 225 | 2.6 |
| 27 | 1,452 | 21 | 989 | 442 | 1.4 | 627 | 11 | 452 | 164 | 1.8 | 825 | 10 | 537 | 278 | 1.2 |
| 28 | 1,513 | 18 | 1,030 | 465 | 1.2 | 642 | 8 | 477 | 157 | 1.2 | 871 | 10 | 553 | 308 | 1.1 |
| 29 | 1,201 | 17 | 844 | 340 | 1.4 | 533 | 9 | 401 | 123 | 1.7 | 668 | 8 | 443 | 217 | 1.2 |
| 30 - 34 | 6,176 | 60 | 4,169 | 1,947 | 1.0 | 2,781 | 27 | 2,064 | 690 | 1.0 | 3,395 | 33 | 2,105 | 1,257 | 1.0 |
| 35 - 39 | 5,620 | 40 | 3,662 | 1,918 | 0.7 | 2,600 | 19 | 1,855 | 726 | 0.7 | 3,020 | 21 | 1,807 | 1,192 | 0.7 |
| 40 - 44 | 5,008 | 23 | 3,351 | 1,634 | 0.5 | 2,387 | 12 | 1,777 | 598 | 0.5 | 2,621 | 11 | 1,574 | 1,036 | 0.4 |
| 45 - 49 | 4,450 | 18 | 2,856 | 1,576 | 0.4 | 2,143 | 9 | 1,552 | 582 | 0.4 | 2,307 | 9 | 1,304 | 994 | 0.4 |
| 50+ | 12,759 | 86 | 7,277 | 5,396 | 0.7 | 5,972 | 42 | 4,004 | 1,926 | 0.7 | 6,787 | 44 | 3,273 | 3,470 | 0.6 |

| | | Bot | h sexes | | | | | Male | | | | | Female | | |
|----------|---------|---------------------|------------------------|-------------------|-----------------------|---------|----------------------------|------------------------|-------------------|-----------------------|---------|----------------------------|------------------------|-------------------|-----------------------|
| Age | Total | Currently attending | Attended previously | Never attended | % Currently attending | Total | Currently attending | Attended previously | Never attended | % Currently attending | Total | Currently attending | Attended previously | Never attended | % Currently attending |
| KYAUKPYU | 385,048 | 83,709 | 233,773 | 67,566 | 21.7 | 175,156 | 41,813 | 112,833 | 20,510 | 23.9 | 209,892 | 41,896 | 120,940 | 47,056 | 20.0 |
| 5 | 8,929 | 3,262 | 368 | 5,299 | 36.5 | 4,582 | 1,654 | 191 | 2,737 | 36.1 | 4,347 | 1,608 | 177 | 2,562 | 37.0 |
| 6 | 9,325 | 7,360 | 560 | 1,405 | 78.9 | 4,770 | 3,749 | 287 | 734 | 78.6 | 4,555 | 3,611 | 273 | 671 | 79.3 |
| 7 | 9,395 | 8,071 | 719 | 605 | 85.9 | 4,852 | 4,191 | 348 | 313 | 86.4 | 4,543 | 3,880 | 371 | 292 | 85.4 |
| 8 | 9,097 | 7,871 | 727 | 499 | 86.5 | 4,453 | 3,839 | 360 | 254 | 86.2 | 4,644 | 4,032 | 367 | 245 | 86.8 |
| 9 | 8,663 | 7,670 | 664 | 329 | 88.5 | 4,436 | 3,929 | 336 | 171 | 88.6 | 4,227 | 3,741 | 328 | 158 | 88.5 |
| 10 | 9,204 | 7,938 | 873 | 393 | 86.2 | 4,621 | 4,020 | 419 | 182 | 87.0 | 4,583 | 3,918 | 454 | 211 | 85.5 |
| 11 | 8,161 | 7,069 | 850 | 242 | 86.6 | 4,085 | 3,563 | 413 | 109 | 87.2 | 4,076 | 3,506 | 437 | 133 | 86.0 |
| 12 | 9,668 | 7,918 | 1,377 | 373 | 81.9 | 4,738 | 3,938 | 654 | 146 | 83.1 | 4,930 | 3,980 | 723 | 227 | 80.7 |
| 13 | 9,848 | 7,459 | 1,981 | 408 | 75.7 | 4,833 | 3,733 | 935 | 165 | 77.2 | 5,015 | 3,726 | 1,046 | 243 | 74.3 |
| 14 | 7,946 | 5,334 | 2,293 | 319 | 67.1 | 3,750 | 2,588 | 1,034 | 128 | 69.0 | 4,196 | 2,746 | 1,259 | 191 | 65.4 |
| 15 | 7,402 | 3,889 | 3,098 | 415 | 52.5 | 3,570 | 1,957 | 1,461 | 152 | 54.8 | 3,832 | 1,932 | 1,637 | 263 | 50.4 |
| 16 | 6,389 | 2,719 | 3,286 | 384 | 42.6 | 2,936 | 1,277 | 1,527 | 132 | 43.5 | 3,453 | 1,442 | 1,759 | 252 | 41.8 |
| 17 | 5,799 | 1,896 | 3,535 | 368 | 32.7 | 2,749 | 940 | 1,682 | 127 | 34.2 | 3,050 | 956 | 1,853 | 241 | 31.3 |
| 18 | 7,715 | 1,494 | 5,540 | 681 | 19.4 | 3,565 | 712 | 2,621 | 232 | 20.0 | 4,150 | 782 | 2,919 | 449 | 18.8 |
| 19 | 5,218 | 849 | 3,983 | 386 | 16.3 | 2,359 | 409 | 1,829 | 121 | 17.3 | 2,859 | 440 | 2,154 | 265 | 15.4 |
| 20 | 7,368 | 649 | 5,882 | 837 | 8.8 | 3,179 | 313 | 2,627 | 239 | 9.8 | 4,189 | 336 | 3,255 | 598 | 8.0 |
| 21 | 4,529 | 314 | 3,849 | 366 | 6.9 | 1,972 | 157 | 1,719 | 96 | 8.0 | 2,557 | 157 | 2,130 | 270 | 6.1 |
| 22 | 5,496 | 252 | 4,737 | 507 | 4.6 | 2,375 | 116 | 2,114 | 145 | 4.9 | 3,121 | 136 | 2,623 | 362 | 4.4 |
| 23 | 5,410 | 150 | 4,673 | 587 | 2.8 | 2,333 | 79 | 2,109 | 145 | 3.4 | 3,077 | 71 | 2,564 | 442 | 2.3 |
| 24 | 4,672 | 106 | 4,100 | 466 | 2.3 | 1,938 | 40 | 1,791 | 107 | 2.1 | 2,734 | 66 | 2,309 | 359 | 2.4 |
| 25 | 7,318 | 106 | 6,134 | 1,078 | 1.4 | 3,168 | 47 | 2,831 | 290 | 1.5 | 4,150 | 59 | 3,303 | 788 | 1.4 |

| | | Bot | h sexes | | | | | Male | | | | | Female | | |
|---------|---------|------------------------|------------------------|-------------------|-----------------------|---------|----------------------------|------------------------|-------------------|-----------------------|---------|----------------------------|------------------------|-------------------|-----------------------|
| Age | Total | Currently attending | Attended previously | Never attended | % Currently attending | Total | Currently attending | Attended previously | Never attended | % Currently attending | Total | Currently attending | Attended previously | Never attended | % Currently attending |
| 26 | 4,817 | 70 | 4,137 | 610 | 1.5 | 2,055 | 36 | 1,850 | 169 | 1.8 | 2,762 | 34 | 2,287 | 441 | 1.2 |
| 27 | 5,296 | 68 | 4,553 | 675 | 1.3 | 2,306 | 31 | 2,106 | 169 | 1.3 | 2,990 | 37 | 2,447 | 506 | 1.2 |
| 28 | 6,663 | 94 | 5,570 | 999 | 1.4 | 2,850 | 44 | 2,570 | 236 | 1.5 | 3,813 | 50 | 3,000 | 763 | 1.3 |
| 29 | 4,904 | 62 | 4,251 | 591 | 1.3 | 2,136 | 21 | 1,964 | 151 | 1.0 | 2,768 | 41 | 2,287 | 440 | 1.5 |
| 30 - 34 | 29,367 | 196 | 24,907 | 4,264 | 0.7 | 13,177 | 75 | 11,973 | 1,129 | 0.6 | 16,190 | 121 | 12,934 | 3,135 | 0.7 |
| 35 - 39 | 29,187 | 157 | 24,716 | 4,314 | 0.5 | 13,093 | 71 | 11,902 | 1,120 | 0.5 | 16,094 | 86 | 12,814 | 3,194 | 0.5 |
| 40 - 44 | 27,512 | 134 | 23,173 | 4,205 | 0.5 | 12,022 | 47 | 10,941 | 1,034 | 0.4 | 15,490 | 87 | 12,232 | 3,171 | 0.6 |
| 45 - 49 | 25,180 | 112 | 20,259 | 4,809 | 0.4 | 11,115 | 53 | 9,964 | 1,098 | 0.5 | 14,065 | 59 | 10,295 | 3,711 | 0.4 |
| 50+ | 94,570 | 440 | 62,978 | 31,152 | 0.5 | 41,138 | 184 | 32,275 | 8,679 | 0.4 | 53,432 | 256 | 30,703 | 22,473 | 0.5 |
| THANDWE | 315,861 | 58,711 | 228,443 | 28,707 | 18.6 | 150,357 | 28,951 | 110,574 | 10,832 | 19.3 | 165,504 | 29,760 | 117,869 | 17,875 | 18.0 |
| 5 | 6,092 | 1,839 | 252 | 4,001 | 30.2 | 3,154 | 901 | 122 | 2,131 | 28.6 | 2,938 | 938 | 130 | 1,870 | 31.9 |
| 6 | 6,067 | 4,702 | 468 | 897 | 77.5 | 3,049 | 2,354 | 222 | 473 | 77.2 | 3,018 | 2,348 | 246 | 424 | 77.8 |
| 7 | 6,382 | 5,474 | 585 | 323 | 85.8 | 3,257 | 2,807 | 295 | 155 | 86.2 | 3,125 | 2,667 | 290 | 168 | 85.3 |
| 8 | 6,340 | 5,507 | 610 | 223 | 86.9 | 3,109 | 2,714 | 292 | 103 | 87.3 | 3,231 | 2,793 | 318 | 120 | 86.4 |
| 9 | 6,138 | 5,330 | 658 | 150 | 86.8 | 3,112 | 2,664 | 363 | 85 | 85.6 | 3,026 | 2,666 | 295 | 65 | 88.1 |
| 10 | 6,221 | 5,358 | 708 | 155 | 86.1 | 3,217 | 2,772 | 370 | 75 | 86.2 | 3,004 | 2,586 | 338 | 80 | 86.1 |
| 11 | 5,938 | 5,025 | 784 | 129 | 84.6 | 2,948 | 2,490 | 401 | 57 | 84.5 | 2,990 | 2,535 | 383 | 72 | 84.8 |
| 12 | 6,682 | 5,293 | 1,212 | 177 | 79.2 | 3,367 | 2,679 | 600 | 88 | 79.6 | 3,315 | 2,614 | 612 | 89 | 78.9 |
| 13 | 7,160 | 5,262 | 1,706 | 192 | 73.5 | 3,566 | 2,605 | 871 | 90 | 73.1 | 3,594 | 2,657 | 835 | 102 | 73.9 |
| 14 | 6,314 | 3,873 | 2,270 | 171 | 61.3 | 3,066 | 1,837 | 1,147 | 82 | 59.9 | 3,248 | 2,036 | 1,123 | 89 | 62.7 |
| 15 | 5,904 | 2,932 | 2,786 | 186 | 49.7 | 2,970 | 1,448 | 1,430 | 92 | 48.8 | 2,934 | 1,484 | 1,356 | 94 | 50.6 |
| 16 | 5,424 | 2,117 | 3,125 | 182 | 39.0 | 2,614 | 953 | 1,568 | 93 | 36.5 | 2,810 | 1,164 | 1,557 | 89 | 41.4 |

| | | Bot | h sexes | | | | l | Male | | | | | Female | | |
|---------|--------|------------------------|------------------------|-------------------|-----------------------|--------|---------------------|------------------------|-------------------|-----------------------|--------|------------------------|------------------------|-------------------|-----------------------|
| Age | Total | Currently attending | Attended previously | Never attended | % Currently attending | Total | Currently attending | Attended previously | Never attended | % Currently attending | Total | Currently attending | Attended previously | Never attended | % Currently attending |
| 17 | 5,223 | 1,613 | 3,456 | 154 | 30.9 | 2,543 | 744 | 1,726 | 73 | 29.3 | 2,680 | 869 | 1,730 | 81 | 32.4 |
| 18 | 6,138 | 1,259 | 4,633 | 246 | 20.5 | 2,917 | 554 | 2,262 | 101 | 19.0 | 3,221 | 705 | 2,371 | 145 | 21.9 |
| 19 | 4,803 | 805 | 3,815 | 183 | 16.8 | 2,293 | 368 | 1,834 | 91 | 16.0 | 2,510 | 437 | 1,981 | 92 | 17.4 |
| 20 | 5,959 | 587 | 5,040 | 332 | 9.9 | 2,762 | 251 | 2,377 | 134 | 9.1 | 3,197 | 336 | 2,663 | 198 | 10.5 |
| 21 | 4,295 | 298 | 3,815 | 182 | 6.9 | 2,001 | 150 | 1,779 | 72 | 7.5 | 2,294 | 148 | 2,036 | 110 | 6.5 |
| 22 | 4,890 | 204 | 4,433 | 253 | 4.2 | 2,237 | 104 | 2,024 | 109 | 4.6 | 2,653 | 100 | 2,409 | 144 | 3.8 |
| 23 | 4,928 | 144 | 4,528 | 256 | 2.9 | 2,252 | 64 | 2,090 | 98 | 2.8 | 2,676 | 80 | 2,438 | 158 | 3.0 |
| 24 | 4,461 | 109 | 4,133 | 219 | 2.4 | 2,068 | 52 | 1,932 | 84 | 2.5 | 2,393 | 57 | 2,201 | 135 | 2.4 |
| 25 | 6,088 | 84 | 5,608 | 396 | 1.4 | 2,832 | 38 | 2,641 | 153 | 1.3 | 3,256 | 46 | 2,967 | 243 | 1.4 |
| 26 | 4,542 | 50 | 4,234 | 258 | 1.1 | 2,149 | 25 | 2,023 | 101 | 1.2 | 2,393 | 25 | 2,211 | 157 | 1.0 |
| 27 | 5,002 | 61 | 4,633 | 308 | 1.2 | 2,400 | 33 | 2,232 | 135 | 1.4 | 2,602 | 28 | 2,401 | 173 | 1.1 |
| 28 | 5,677 | 57 | 5,244 | 376 | 1.0 | 2,775 | 22 | 2,606 | 147 | 0.8 | 2,902 | 35 | 2,638 | 229 | 1.2 |
| 29 | 4,540 | 38 | 4,245 | 257 | 0.8 | 2,121 | 14 | 2,007 | 100 | 0.7 | 2,419 | 24 | 2,238 | 157 | 1.0 |
| 30 - 34 | 26,027 | 142 | 24,442 | 1,443 | 0.5 | 12,563 | 77 | 11,938 | 548 | 0.6 | 13,464 | 65 | 12,504 | 895 | 0.5 |
| 35 - 39 | 25,417 | 86 | 23,993 | 1,338 | 0.3 | 12,295 | 36 | 11,719 | 540 | 0.3 | 13,122 | 50 | 12,274 | 798 | 0.4 |
| 40 - 44 | 24,148 | 71 | 22,745 | 1,332 | 0.3 | 11,668 | 37 | 11,172 | 459 | 0.3 | 12,480 | 34 | 11,573 | 873 | 0.3 |
| 45 - 49 | 21,811 | 64 | 20,113 | 1,634 | 0.3 | 10,400 | 32 | 9,834 | 534 | 0.3 | 11,411 | 32 | 10,279 | 1,100 | 0.3 |
| 50+ | 77,250 | 327 | 64,169 | 12,754 | 0.4 | 34,652 | 126 | 30,697 | 3,829 | 0.4 | 42,598 | 201 | 33,472 | 8,925 | 0.5 |

Table D-4: Population in conventional households 5 - 29 years, by sex, school/college attendance

| | | Both | sexes | | | Ma | ale | | | Fem | ale | |
|------------------------|---------|----------------------------|------------------------|-------------------|---------|----------------------------|------------------------|-------------------|---------|---------------------|------------------------|-------------------|
| | Total | Currently attending | Attended previously | Never attended | Total | Currently attending | Attended previously | Never attended | Total | Currently attending | Attended previously | Never attended |
| RAKHINE | 954,669 | 402,991 | 446,700 | 104,978 | 446,794 | 204,321 | 199,951 | 42,522 | 507,875 | 198,670 | 246,749 | 62,456 |
| SITTWAY | 262,251 | 107,800 | 126,418 | 28,033 | 121,370 | 55,145 | 55,187 | 11,038 | 140,881 | 52,655 | 71,231 | 16,995 |
| Sittway | 66,216 | 25,094 | 33,850 | 7,272 | 31,232 | 12,679 | 15,539 | 3,014 | 34,984 | 12,415 | 18,311 | 4,258 |
| Ponnagyun | 64,274 | 27,554 | 30,599 | 6,121 | 29,523 | 14,137 | 13,102 | 2,284 | 34,751 | 13,417 | 17,497 | 3,837 |
| Pauktaw | 76,500 | 29,008 | 38,556 | 8,936 | 35,482 | 14,794 | 17,198 | 3,490 | 41,018 | 14,214 | 21,358 | 5,446 |
| Yathedaung | 55,261 | 26,144 | 23,413 | 5,704 | 25,133 | 13,535 | 9,348 | 2,250 | 30,128 | 12,609 | 14,065 | 3,454 |
| MYAUK U | 326,248 | 137,151 | 153,102 | 35,995 | 150,433 | 69,944 | 66,160 | 14,329 | 175,815 | 67,207 | 86,942 | 21,666 |
| Myauk U | 93,106 | 36,781 | 46,911 | 9,414 | 43,042 | 19,086 | 20,027 | 3,929 | 50,064 | 17,695 | 26,884 | 5,485 |
| Kyauktaw | 82,366 | 35,690 | 38,979 | 7,697 | 37,353 | 18,094 | 16,163 | 3,096 | 45,013 | 17,596 | 22,816 | 4,601 |
| Minbya | 84,173 | 33,818 | 39,767 | 10,588 | 38,820 | 17,193 | 17,367 | 4,260 | 45,353 | 16,625 | 22,400 | 6,328 |
| Myebon | 66,603 | 30,862 | 27,445 | 8,296 | 31,218 | 15,571 | 12,603 | 3,044 | 35,385 | 15,291 | 14,842 | 5,252 |
| MAUNGTAW | 45,730 | 17,349 | 16,459 | 11,922 | 21,601 | 9,206 | 7,612 | 4,783 | 24,129 | 8,143 | 8,847 | 7,139 |
| Maungtaw | 17,759 | 6,218 | 6,339 | 5,202 | 8,587 | 3,283 | 3,129 | 2,175 | 9,172 | 2,935 | 3,210 | 3,027 |
| Buthidaung | 26,602 | 10,633 | 9,768 | 6,201 | 12,345 | 5,641 | 4,305 | 2,399 | 14,257 | 4,992 | 5,463 | 3,802 |
| Taungpyoletwe(Sub-TSP) | 1,369 | 498 | 352 | 519 | 669 | 282 | 178 | 209 | 700 | 216 | 174 | 310 |

| | | Both s | exes | | | Ma | ale | | | Fem | nale | |
|--------------------|---------|---------------------|------------------------|-------------------|--------|----------------------------|------------------------|-------------------|--------|----------------------------|------------------------|-------------------|
| | Total | Currently attending | Attended previously | Never attended | Total | Currently attending | Attended previously | Never attended | Total | Currently attending | Attended previously | Never attended |
| KYAUKPYU | 179,232 | 82,670 | 77,740 | 18,822 | 84,611 | 41,383 | 35,778 | 7,450 | 94,621 | 41,287 | 41,962 | 11,372 |
| Kyaukpyu | 68,810 | 32,180 | 29,185 | 7,445 | 32,688 | 16,271 | 13,688 | 2,729 | 36,122 | 15,909 | 15,497 | 4,716 |
| Mannaung | 17,986 | 8,303 | 8,726 | 957 | 7,980 | 3,922 | 3,595 | 463 | 10,006 | 4,381 | 5,131 | 494 |
| Yanbye | 38,213 | 18,964 | 16,405 | 2,844 | 18,004 | 9,340 | 7,397 | 1,267 | 20,209 | 9,624 | 9,008 | 1,577 |
| An | 54,223 | 23,223 | 23,424 | 7,576 | 25,939 | 11,850 | 11,098 | 2,991 | 28,284 | 11,373 | 12,326 | 4,585 |
| THANDWE | 141,208 | 58,021 | 72,981 | 10,206 | 68,779 | 28,643 | 35,214 | 4,922 | 72,429 | 29,378 | 37,767 | 5,284 |
| Thandwe | 49,070 | 19,224 | 26,568 | 3,278 | 24,026 | 9,555 | 12,876 | 1,595 | 25,044 | 9,669 | 13,692 | 1,683 |
| Taungup | 47,637 | 20,710 | 23,339 | 3,588 | 23,039 | 10,168 | 11,119 | 1,752 | 24,598 | 10,542 | 12,220 | 1,836 |
| Gwa | 16,291 | 6,389 | 8,901 | 1,001 | 7,925 | 3,078 | 4,353 | 494 | 8,366 | 3,311 | 4,548 | 507 |
| Maei(Sub-Tsp) | 19,652 | 8,412 | 9,496 | 1,744 | 9,608 | 4,296 | 4,535 | 777 | 10,044 | 4,116 | 4,961 | 967 |
| Kyeintali(Sub-Tsp) | 8,558 | 3,286 | 4,677 | 595 | 4,181 | 1,546 | 2,331 | 304 | 4,377 | 1,740 | 2,346 | 291 |

Table D-5a: Population 5 years and over (including institutions) by highest level of education completed, sex and special age group - urban and rural

| | | | | | Highest o | grade | | | | |
|------------|-----------|---------|------------------------------------|-----------------------------------|-----------------------------------|---------|------------------------|-------------------------|---------------------|-------|
| Age | Total | None | Primary school (grade 1 - 5) | Middle school (grade 6 - 9) | High school (grade 10 - 11) | Diploma | University/ College | Post-graduate and above | Vocational training | Other |
| RAKHINE | | | | | | | | | | |
| Both sexes | 1,919,720 | 319,231 | 984,148 | 382,695 | 142,031 | 4,575 | 76,903 | 2,879 | 1,929 | 5,329 |
| 5 | 44,814 | 31,101 | 13,707 | - | - | - | - | - | - | 6 |
| 6 | 44,806 | 10,862 | 33,939 | - | - | - | - | - | - | 5 |
| 7 | 47,255 | 5,255 | 41,996 | - | - | - | - | - | - | 4 |
| 8 | 46,263 | 3,503 | 42,752 | - | - | - | - | - | - | 8 |
| 9 | 45,590 | 2,585 | 42,229 | 760 | - | - | - | - | - | 16 |
| 10 | 48,178 | 2,663 | 39,435 | 6,032 | - | - | - | - | - | 48 |
| 11 | 43,885 | 1,992 | 25,715 | 16,157 | - | - | - | - | - | 21 |
| 12 | 52,806 | 2,832 | 23,287 | 26,649 | - | - | - | - | - | 38 |
| 13 | 54,913 | 3,220 | 18,328 | 32,482 | 826 | - | - | - | - | 57 |
| 14 | 45,736 | 2,706 | 13,448 | 24,724 | 4,784 | - | - | - | 2 | 72 |
| 15 | 43,732 | 3,317 | 13,823 | 16,344 | 10,136 | - | 44 | - | 7 | 61 |
| 16 | 37,996 | 2,867 | 12,649 | 11,319 | 10,609 | 25 | 461 | - | 23 | 43 |
| 17 | 35,354 | 2,646 | 11,952 | 9,947 | 8,849 | 86 | 1,743 | - | 74 | 57 |
| 18 | 45,936 | 4,361 | 17,674 | 12,712 | 8,040 | 195 | 2,768 | - | 121 | 65 |
| 19 | 32,473 | 2,709 | 11,811 | 8,786 | 5,628 | 296 | 3,008 | 19 | 164 | 52 |
| 20 | 39,143 | 4,455 | 15,056 | 9,984 | 5,697 | 329 | 3,374 | 30 | 159 | 59 |
| 21 | 27,312 | 2,496 | 10,010 | 6,918 | 4,354 | 238 | 3,086 | 71 | 92 | 47 |
| 22 | 32,084 | 3,325 | 12,712 | 7,829 | 4,534 | 209 | 3,279 | 83 | 64 | 49 |
| 23 | 32,480 | 3,417 | 13,218 | 7,665 | 4,512 | 166 | 3,286 | 103 | 62 | 51 |
| 24 | 29,243 | 3,097 | 11,808 | 6,701 | 4,238 | 149 | 3,021 | 105 | 63 | 61 |

| | | | | | Highest g | jrade | | | | |
|--------------------------|-----------|---------|------------------------------------|-----------------------------------|-----------------------------------|---------|------------------------|-------------------------|---------------------|-------|
| Age | Total | None | Primary school (grade 1 - 5) | Middle school (grade 6 - 9) | High school (grade 10 - 11) | Diploma | University/ College | Post-graduate and above | Vocational training | Other |
| 25 | 40,347 | 5,646 | 17,446 | 8,732 | 4,795 | 142 | 3,351 | 129 | 41 | 65 |
| 26 | 28,120 | 3,396 | 12,032 | 5,908 | 3,546 | 151 | 2,873 | 130 | 33 | 51 |
| 27 | 30,353 | 4,031 | 13,425 | 6,016 | 3,432 | 165 | 3,055 | 146 | 33 | 50 |
| 28 | 35,268 | 5,097 | 16,251 | 6,811 | 3,589 | 143 | 3,157 | 121 | 30 | 69 |
| 29 | 26,807 | 3,415 | 12,152 | 5,309 | 2,909 | 137 | 2,696 | 130 | 23 | 36 |
| 30 - 34 | 148,649 | 21,076 | 72,162 | 29,185 | 13,204 | 546 | 11,602 | 408 | 173 | 293 |
| 35 - 39 | 134,866 | 20,423 | 70,845 | 24,889 | 9,581 | 422 | 7,870 | 419 | 143 | 274 |
| 40 - 44 | 127,614 | 19,137 | 67,166 | 27,325 | 7,017 | 262 | 6,003 | 305 | 133 | 266 |
| 45 - 49 | 118,666 | 21,721 | 62,989 | 21,468 | 6,876 | 291 | 4,576 | 216 | 135 | 394 |
| 50+ | 399,031 | 115,880 | 214,131 | 42,043 | 14,875 | 623 | 7,650 | 464 | 354 | 3,011 |
| Total 25 years and above | 1,089,721 | 219,822 | 558,599 | 177,686 | 69,824 | 2,882 | 52,833 | 2,468 | 1,098 | 4,509 |
| Male | 899,073 | 108,957 | 453,178 | 212,315 | 77,973 | 2,871 | 37,604 | 1,236 | 1,158 | 3,781 |
| 5 | 22,806 | 15,991 | 6,813 | - | - | - | - | - | - | 2 |
| 6 | 22,696 | 5,533 | 17,161 | - | - | - | - | - | - | 2 |
| 7 | 24,353 | 2,676 | 21,674 | - | - | - | - | - | - | 3 |
| 8 | 22,904 | 1,701 | 21,198 | - | - | - | - | - | - | 5 |
| 9 | 23,452 | 1,361 | 21,710 | 371 | - | - | - | - | - | 10 |
| 10 | 24,607 | 1,363 | 20,241 | 2,970 | - | - | - | - | - | 33 |
| 11 | 22,336 | 1,003 | 13,332 | 7,987 | - | - | - | - | - | 14 |
| 12 | 26,696 | 1,360 | 11,873 | 13,436 | - | - | - | - | - | 27 |
| 13 | 27,841 | 1,553 | 9,312 | 16,557 | 380 | - | - | - | - | 39 |
| 14 | 22,674 | 1,226 | 6,317 | 12,862 | 2,210 | - | - | - | 1 | 58 |
| 15 | 21,748 | 1,425 | 6,366 | 8,953 | 4,943 | - | 14 | - | 1 | 46 |
| 16 | 18,347 | 1,154 | 5,627 | 6,138 | 5,157 | 9 | 210 | - | 14 | 38 |
| 17 | 16,979 | 1,030 | 5,195 | 5,328 | 4,586 | 30 | 731 | - | 41 | 38 |

| | | | | | Highest g | _j rade | | | | |
|--------------------------|-----------|---------|------------------------------------|-----------------------------------|-----------------------------------|-------------------|------------------------|-------------------------|------------------------|-------|
| Age | Total | None | Primary school (grade 1 - 5) | Middle school (grade 6 - 9) | High school (grade 10 - 11) | Diploma | University/ College | Post-graduate and above | Vocational training | Other |
| 18 | 21,503 | 1,622 | 7,510 | 6,735 | 4,228 | 86 | 1,219 | - | 51 | 52 |
| 19 | 15,251 | 1,075 | 4,880 | 4,614 | 3,039 | 144 | 1,369 | 9 | 89 | 32 |
| 20 | 17,406 | 1,536 | 5,901 | 5,096 | 3,055 | 156 | 1,515 | 11 | 87 | 49 |
| 21 | 12,327 | 848 | 3,906 | 3,552 | 2,365 | 127 | 1,417 | 33 | 40 | 39 |
| 22 | 14,019 | 1,111 | 4,883 | 3,917 | 2,385 | 116 | 1,506 | 33 | 32 | 36 |
| 23 | 14,259 | 1,059 | 5,098 | 3,903 | 2,448 | 104 | 1,552 | 26 | 32 | 37 |
| 24 | 12,588 | 935 | 4,435 | 3,318 | 2,346 | 87 | 1,348 | 38 | 36 | 45 |
| 25 | 17,976 | 1,815 | 7,062 | 4,650 | 2,689 | 90 | 1,537 | 60 | 23 | 50 |
| 26 | 12,450 | 1,063 | 4,836 | 3,060 | 1,983 | 91 | 1,304 | 54 | 21 | 38 |
| 27 | 13,525 | 1,259 | 5,416 | 3,227 | 1,919 | 105 | 1,485 | 58 | 16 | 40 |
| 28 | 15,545 | 1,399 | 6,512 | 3,757 | 2,092 | 93 | 1,567 | 53 | 16 | 56 |
| 29 | 12,011 | 1,019 | 4,949 | 2,918 | 1,674 | 85 | 1,265 | 58 | 13 | 30 |
| 30 - 34 | 67,652 | 6,281 | 30,746 | 16,609 | 7,483 | 374 | 5,628 | 182 | 106 | 243 |
| 35 - 39 | 62,476 | 6,189 | 31,493 | 14,837 | 5,432 | 290 | 3,778 | 143 | 100 | 214 |
| 40 - 44 | 57,881 | 5,223 | 28,969 | 16,147 | 4,096 | 183 | 2,882 | 95 | 83 | 203 |
| 45 - 49 | 55,017 | 5,868 | 28,348 | 13,586 | 4,025 | 212 | 2,465 | 106 | 105 | 302 |
| 50+ | 179,748 | 33,279 | 101,415 | 27,787 | 9,438 | 489 | 4,812 | 277 | 251 | 2,000 |
| Total 25 years and above | 494,281 | 63,395 | 249,746 | 106,578 | 40,831 | 2,012 | 26,723 | 1,086 | 734 | 3,176 |
| Female | 1,020,647 | 210,274 | 530,970 | 170,380 | 64,058 | 1,704 | 39,299 | 1,643 | 771 | 1,548 |
| 5 | 22,008 | 15,110 | 6,894 | - | - | - | - | - | - | 4 |
| 6 | 22,110 | 5,329 | 16,778 | - | - | - | - | - | - | 3 |
| 7 | 22,902 | 2,579 | 20,322 | - | - | - | - | - | - | 1 |
| 8 | 23,359 | 1,802 | 21,554 | - | - | - | - | - | - | 3 |
| 9 | 22,138 | 1,224 | 20,519 | 389 | - | - | - | - | - | 6 |
| 10 | 23,571 | 1,300 | 19,194 | 3,062 | - | - | - | - | - | 15 |

| | | | | | Highest g | _j rade | | | | |
|--------------------------|---------|---------|------------------------------------|-----------------------------------|-----------------------------------|-------------------|------------------------|-------------------------|---------------------|-------|
| Age | Total | None | Primary school (grade 1 - 5) | Middle school (grade 6 - 9) | High school (grade 10 - 11) | Diploma | University/ College | Post-graduate and above | Vocational training | Other |
| 11 | 21,549 | 989 | 12,383 | 8,170 | - | - | - | - | - | 7 |
| 12 | 26,110 | 1,472 | 11,414 | 13,213 | - | - | - | - | - | 11 |
| 13 | 27,072 | 1,667 | 9,016 | 15,925 | 446 | - | - | - | - | 18 |
| 14 | 23,062 | 1,480 | 7,131 | 11,862 | 2,574 | - | - | - | 1 | 14 |
| 15 | 21,984 | 1,892 | 7,457 | 7,391 | 5,193 | - | 30 | - | 6 | 15 |
| 16 | 19,649 | 1,713 | 7,022 | 5,181 | 5,452 | 16 | 251 | - | 9 | 5 |
| 17 | 18,375 | 1,616 | 6,757 | 4,619 | 4,263 | 56 | 1,012 | - | 33 | 19 |
| 18 | 24,433 | 2,739 | 10,164 | 5,977 | 3,812 | 109 | 1,549 | - | 70 | 13 |
| 19 | 17,222 | 1,634 | 6,931 | 4,172 | 2,589 | 152 | 1,639 | 10 | 75 | 20 |
| 20 | 21,737 | 2,919 | 9,155 | 4,888 | 2,642 | 173 | 1,859 | 19 | 72 | 10 |
| 21 | 14,985 | 1,648 | 6,104 | 3,366 | 1,989 | 111 | 1,669 | 38 | 52 | 8 |
| 22 | 18,065 | 2,214 | 7,829 | 3,912 | 2,149 | 93 | 1,773 | 50 | 32 | 13 |
| 23 | 18,221 | 2,358 | 8,120 | 3,762 | 2,064 | 62 | 1,734 | 77 | 30 | 14 |
| 24 | 16,655 | 2,162 | 7,373 | 3,383 | 1,892 | 62 | 1,673 | 67 | 27 | 16 |
| 25 | 22,371 | 3,831 | 10,384 | 4,082 | 2,106 | 52 | 1,814 | 69 | 18 | 15 |
| 26 | 15,670 | 2,333 | 7,196 | 2,848 | 1,563 | 60 | 1,569 | 76 | 12 | 13 |
| 27 | 16,828 | 2,772 | 8,009 | 2,789 | 1,513 | 60 | 1,570 | 88 | 17 | 10 |
| 28 | 19,723 | 3,698 | 9,739 | 3,054 | 1,497 | 50 | 1,590 | 68 | 14 | 13 |
| 29 | 14,796 | 2,396 | 7,203 | 2,391 | 1,235 | 52 | 1,431 | 72 | 10 | 6 |
| 30 - 34 | 80,997 | 14,795 | 41,416 | 12,576 | 5,721 | 172 | 5,974 | 226 | 67 | 50 |
| 35 - 39 | 72,390 | 14,234 | 39,352 | 10,052 | 4,149 | 132 | 4,092 | 276 | 43 | 60 |
| 40 - 44 | 69,733 | 13,914 | 38,197 | 11,178 | 2,921 | 79 | 3,121 | 210 | 50 | 63 |
| 45 - 49 | 63,649 | 15,853 | 34,641 | 7,882 | 2,851 | 79 | 2,111 | 110 | 30 | 92 |
| 50+ | 219,283 | 82,601 | 112,716 | 14,256 | 5,437 | 134 | 2,838 | 187 | 103 | 1,011 |
| Total 25 years and above | 595,440 | 156,427 | 308,853 | 71,108 | 28,993 | 870 | 26,110 | 1,382 | 364 | 1,333 |

Table D-5b: Population 5 years and over (including institutions) by highest level of education completed, sex and special age group – urban

| | | | | | Highest | grade | | | | |
|------------|---------|--------|------------------------------------|-----------------------------------|-----------------------------------|---------|------------------------|-------------------------|---------------------|-------|
| Age | Total | None | Primary school (grade 1 - 5) | Middle school (grade 6 - 9) | High school (grade 10 - 11) | Diploma | University/ College | Post-graduate and above | Vocational training | Other |
| RAKHINE | | | | | | | | | | |
| Both sexes | 328,755 | 39,506 | 121,187 | 76,835 | 46,952 | 1,667 | 39,596 | 1,448 | 808 | 756 |
| 5 | 5,770 | 4,663 | 1,107 | - | - | - | - | - | - | - |
| 6 | 5,799 | 1,771 | 4,028 | - | - | - | - | - | - | - |
| 7 | 6,204 | 797 | 5,407 | - | - | - | - | - | - | - |
| 8 | 6,358 | 536 | 5,820 | - | - | - | - | - | - | 2 |
| 9 | 6,280 | 418 | 5,727 | 134 | - | - | - | - | - | 1 |
| 10 | 6,658 | 446 | 5,037 | 1,138 | - | - | - | - | - | 37 |
| 11 | 6,487 | 378 | 3,106 | 3,003 | - | - | - | - | - | - |
| 12 | 7,664 | 487 | 2,600 | 4,575 | - | - | - | - | - | 2 |
| 13 | 8,872 | 546 | 2,333 | 5,704 | 282 | - | - | - | - | 7 |
| 14 | 7,654 | 494 | 1,732 | 3,996 | 1,420 | - | - | - | - | 12 |
| 15 | 7,300 | 494 | 1,673 | 2,252 | 2,852 | - | 18 | - | 2 | 9 |
| 16 | 6,805 | 460 | 1,535 | 1,608 | 2,959 | 10 | 216 | - | 9 | 8 |
| 17 | 6,761 | 472 | 1,515 | 1,446 | 2,397 | 36 | 843 | - | 44 | 8 |
| 18 | 7,987 | 715 | 2,049 | 1,778 | 2,069 | 58 | 1,249 | - | 59 | 10 |
| 19 | 6,374 | 479 | 1,416 | 1,316 | 1,542 | 114 | 1,405 | 9 | 82 | 11 |
| 20 | 6,991 | 675 | 1,692 | 1,385 | 1,516 | 115 | 1,506 | 10 | 82 | 10 |
| 21 | 5,509 | 389 | 1,200 | 1,118 | 1,240 | 83 | 1,402 | 33 | 42 | 2 |
| 22 | 6,077 | 520 | 1,452 | 1,202 | 1,234 | 75 | 1,524 | 37 | 24 | 9 |
| 23 | 5,996 | 496 | 1,474 | 1,136 | 1,244 | 52 | 1,516 | 46 | 27 | 5 |
| 24 | 5,504 | 456 | 1,298 | 1,017 | 1,189 | 49 | 1,420 | 38 | 26 | 11 |

| | | | | | Highest | grade | | | | |
|--------------------------|---------|--------|------------------------------------|-----------------------------------|-----------------------------------|---------|------------------------|-------------------------|---------------------|-------|
| Age | Total | None | Primary school (grade 1 - 5) | Middle school (grade 6 - 9) | High school (grade 10 - 11) | Diploma | University/ College | Post-graduate and above | Vocational training | Other |
| 25 | 6,887 | 717 | 1,881 | 1,300 | 1,317 | 41 | 1,560 | 48 | 12 | 11 |
| 26 | 5,273 | 483 | 1,364 | 974 | 952 | 59 | 1,364 | 54 | 14 | 9 |
| 27 | 5,565 | 545 | 1,492 | 962 | 967 | 52 | 1,472 | 60 | 11 | 4 |
| 28 | 6,306 | 638 | 1,865 | 1,213 | 998 | 49 | 1,478 | 49 | 10 | 6 |
| 29 | 5,083 | 443 | 1,337 | 974 | 879 | 58 | 1,324 | 52 | 10 | 6 |
| 30 - 34 | 27,199 | 2,507 | 8,401 | 5,826 | 4,134 | 190 | 5,868 | 166 | 55 | 52 |
| 35 - 39 | 24,424 | 2,250 | 8,212 | 5,768 | 3,403 | 143 | 4,324 | 232 | 52 | 40 |
| 40 - 44 | 23,549 | 2,057 | 7,812 | 6,882 | 3,031 | 99 | 3,392 | 195 | 45 | 36 |
| 45 - 49 | 21,841 | 2,177 | 7,578 | 5,867 | 3,202 | 115 | 2,654 | 137 | 59 | 52 |
| 50+ | 69,578 | 11,997 | 29,044 | 14,261 | 8,125 | 269 | 5,061 | 282 | 143 | 396 |
| Total 25 years and above | 195,705 | 23,814 | 68,986 | 44,027 | 27,008 | 1,075 | 28,497 | 1,275 | 411 | 612 |
| Male | 153,886 | 14,463 | 52,753 | 41,148 | 24,904 | 1,027 | 18,143 | 492 | 484 | 472 |
| 5 | 2,933 | 2,381 | 552 | - | - | - | - | - | - | - |
| 6 | 2,961 | 936 | 2,025 | - | - | - | - | - | - | - |
| 7 | 3,144 | 390 | 2,754 | - | - | - | - | - | - | - |
| 8 | 3,212 | 248 | 2,963 | - | - | - | - | - | - | 1 |
| 9 | 3,232 | 217 | 2,955 | 60 | - | - | - | - | - | - |
| 10 | 3,443 | 237 | 2,618 | 565 | - | - | - | - | - | 23 |
| 11 | 3,341 | 202 | 1,637 | 1,502 | - | - | - | - | - | - |
| 12 | 3,999 | 268 | 1,387 | 2,343 | - | - | - | - | - | 1 |
| 13 | 4,460 | 278 | 1,263 | 2,793 | 124 | - | - | - | - | 2 |
| 14 | 3,957 | 244 | 917 | 2,130 | 660 | - | - | - | - | 6 |
| 15 | 3,659 | 235 | 806 | 1,253 | 1,351 | - | 7 | - | - | 7 |
| 16 | 3,372 | 190 | 765 | 973 | 1,334 | 2 | 94 | - | 7 | 7 |
| 17 | 3,346 | 196 | 716 | 827 | 1,214 | 15 | 345 | - | 27 | 6 |

| | | | | | Highest | grade | | | | |
|--------------------------|---------|--------|------------------------------------|-----------------------------------|-----------------------------------|---------|------------------------|-------------------------|---------------------|-------|
| Age | Total | None | Primary school (grade 1 - 5) | Middle school (grade 6 - 9) | High school (grade 10 - 11) | Diploma | University/ College | Post-graduate and above | Vocational training | Other |
| 18 | 3,863 | 281 | 935 | 969 | 1,096 | 31 | 520 | - | 24 | 7 |
| 19 | 3,110 | 224 | 613 | 741 | 805 | 62 | 611 | 5 | 44 | 5 |
| 20 | 3,273 | 296 | 679 | 773 | 795 | 52 | 626 | 2 | 45 | 5 |
| 21 | 2,718 | 164 | 531 | 627 | 688 | 45 | 625 | 15 | 22 | 1 |
| 22 | 2,872 | 206 | 599 | 643 | 683 | 45 | 665 | 11 | 13 | 7 |
| 23 | 2,816 | 186 | 589 | 606 | 703 | 32 | 669 | 11 | 15 | 5 |
| 24 | 2,527 | 174 | 505 | 523 | 658 | 29 | 605 | 10 | 12 | 11 |
| 25 | 3,249 | 278 | 816 | 699 | 713 | 23 | 688 | 18 | 8 | 6 |
| 26 | 2,424 | 186 | 556 | 524 | 530 | 37 | 565 | 9 | 9 | 8 |
| 27 | 2,603 | 190 | 637 | 519 | 539 | 33 | 662 | 13 | 6 | 4 |
| 28 | 2,883 | 210 | 734 | 651 | 538 | 31 | 691 | 17 | 6 | 5 |
| 29 | 2,332 | 157 | 534 | 539 | 497 | 35 | 546 | 13 | 7 | 4 |
| 30 - 34 | 12,806 | 931 | 3,579 | 3,181 | 2,253 | 123 | 2,615 | 52 | 31 | 41 |
| 35 - 39 | 11,418 | 766 | 3,505 | 3,192 | 1,844 | 95 | 1,900 | 54 | 37 | 25 |
| 40 - 44 | 10,726 | 627 | 3,151 | 3,676 | 1,640 | 63 | 1,462 | 48 | 28 | 31 |
| 45 - 49 | 9,766 | 632 | 2,899 | 3,120 | 1,632 | 78 | 1,267 | 58 | 43 | 37 |
| 50+ | 29,441 | 2,933 | 10,533 | 7,719 | 4,607 | 196 | 2,980 | 156 | 100 | 217 |
| Total 25 years and above | 87,648 | 6,910 | 26,944 | 23,820 | 14,793 | 714 | 13,376 | 438 | 275 | 378 |
| Female | 174,869 | 25,043 | 68,434 | 35,687 | 22,048 | 640 | 21,453 | 956 | 324 | 284 |
| 5 | 2,837 | 2,282 | 555 | - | - | - | - | - | - | - |
| 6 | 2,838 | 835 | 2,003 | - | - | - | - | - | - | - |
| 7 | 3,060 | 407 | 2,653 | - | - | - | - | - | - | - |
| 8 | 3,146 | 288 | 2,857 | - | - | - | - | - | - | 1 |
| 9 | 3,048 | 201 | 2,772 | 74 | - | - | - | - | - | 1 |

| | | | | | Highest | grade | | | | |
|--------------------------|---------|--------|------------------------------------|-----------------------------------|-----------------------------------|---------|------------------------|-------------------------|---------------------|-------|
| Age | Total | None | Primary school (grade 1 - 5) | Middle school (grade 6 - 9) | High school (grade 10 - 11) | Diploma | University/ College | Post-graduate and above | Vocational training | Other |
| 10 | 3,215 | 209 | 2,419 | 573 | - | - | - | - | - | 14 |
| 11 | 3,146 | 176 | 1,469 | 1,501 | - | - | - | - | - | - |
| 12 | 3,665 | 219 | 1,213 | 2,232 | - | - | - | - | - | 1 |
| 13 | 4,412 | 268 | 1,070 | 2,911 | 158 | - | - | - | - | 5 |
| 14 | 3,697 | 250 | 815 | 1,866 | 760 | - | - | - | - | 6 |
| 15 | 3,641 | 259 | 867 | 999 | 1,501 | - | 11 | - | 2 | 2 |
| 16 | 3,433 | 270 | 770 | 635 | 1,625 | 8 | 122 | - | 2 | 1 |
| 17 | 3,415 | 276 | 799 | 619 | 1,183 | 21 | 498 | - | 17 | 2 |
| 18 | 4,124 | 434 | 1,114 | 809 | 973 | 27 | 729 | - | 35 | 3 |
| 19 | 3,264 | 255 | 803 | 575 | 737 | 52 | 794 | 4 | 38 | 6 |
| 20 | 3,718 | 379 | 1,013 | 612 | 721 | 63 | 880 | 8 | 37 | 5 |
| 21 | 2,791 | 225 | 669 | 491 | 552 | 38 | 777 | 18 | 20 | 1 |
| 22 | 3,205 | 314 | 853 | 559 | 551 | 30 | 859 | 26 | 11 | 2 |
| 23 | 3,180 | 310 | 885 | 530 | 541 | 20 | 847 | 35 | 12 | - |
| 24 | 2,977 | 282 | 793 | 494 | 531 | 20 | 815 | 28 | 14 | - |
| 25 | 3,638 | 439 | 1,065 | 601 | 604 | 18 | 872 | 30 | 4 | 5 |
| 26 | 2,849 | 297 | 808 | 450 | 422 | 22 | 799 | 45 | 5 | 1 |
| 27 | 2,962 | 355 | 855 | 443 | 428 | 19 | 810 | 47 | 5 | - |
| 28 | 3,423 | 428 | 1,131 | 562 | 460 | 18 | 787 | 32 | 4 | 1 |
| 29 | 2,751 | 286 | 803 | 435 | 382 | 23 | 778 | 39 | 3 | 2 |
| 30 - 34 | 14,393 | 1,576 | 4,822 | 2,645 | 1,881 | 67 | 3,253 | 114 | 24 | 11 |
| 35 - 39 | 13,006 | 1,484 | 4,707 | 2,576 | 1,559 | 48 | 2,424 | 178 | 15 | 15 |
| 40 - 44 | 12,823 | 1,430 | 4,661 | 3,206 | 1,391 | 36 | 1,930 | 147 | 17 | 5 |
| 45 - 49 | 12,075 | 1,545 | 4,679 | 2,747 | 1,570 | 37 | 1,387 | 79 | 16 | 15 |
| 50+ | 40,137 | 9,064 | 18,511 | 6,542 | 3,518 | 73 | 2,081 | 126 | 43 | 179 |
| Total 25 years and above | 108,057 | 16,904 | 42,042 | 20,207 | 12,215 | 361 | 15,121 | 837 | 136 | 234 |

Table D-5c: Population 5 years and over (including institutions) by highest level of education completed, sex and special age group – rural

| | | | | | Highest gra | ade | | | | |
|------------|-----------|---------|---------------------------------|-----------------------------------|-----------------------------------|---------|------------------------|--------------------------------|------------------------|-------|
| Age | Total | None | Primary school (grade 1 - 5) | Middle school (grade 6 - 9) | High school (grade 10 - 11) | Diploma | University/ College | Post- graduate and above | Vocational training | Other |
| RAKHINE | | | | | | | | | | |
| Both sexes | 1,590,965 | 279,725 | 862,961 | 305,860 | 95,079 | 2,908 | 37,307 | 1,431 | 1,121 | 4,573 |
| 5 | 39,044 | 26,438 | 12,600 | - | - | - | - | - | - | 6 |
| 6 | 39,007 | 9,091 | 29,911 | - | - | - | - | - | - | 5 |
| 7 | 41,051 | 4,458 | 36,589 | - | - | - | - | - | - | 4 |
| 8 | 39,905 | 2,967 | 36,932 | - | - | - | - | - | - | 6 |
| 9 | 39,310 | 2,167 | 36,502 | 626 | - | - | - | - | - | 15 |
| 10 | 41,520 | 2,217 | 34,398 | 4,894 | - | - | - | - | - | 11 |
| 11 | 37,398 | 1,614 | 22,609 | 13,154 | - | - | - | - | - | 21 |
| 12 | 45,142 | 2,345 | 20,687 | 22,074 | - | - | - | - | - | 36 |
| 13 | 46,041 | 2,674 | 15,995 | 26,778 | 544 | - | - | - | - | 50 |
| 14 | 38,082 | 2,212 | 11,716 | 20,728 | 3,364 | - | - | - | 2 | 60 |
| 15 | 36,432 | 2,823 | 12,150 | 14,092 | 7,284 | - | 26 | - | 5 | 52 |
| 16 | 31,191 | 2,407 | 11,114 | 9,711 | 7,650 | 15 | 245 | - | 14 | 35 |
| 17 | 28,593 | 2,174 | 10,437 | 8,501 | 6,452 | 50 | 900 | - | 30 | 49 |
| 18 | 37,949 | 3,646 | 15,625 | 10,934 | 5,971 | 137 | 1,519 | - | 62 | 55 |
| 19 | 26,099 | 2,230 | 10,395 | 7,470 | 4,086 | 182 | 1,603 | 10 | 82 | 41 |
| 20 | 32,152 | 3,780 | 13,364 | 8,599 | 4,181 | 214 | 1,868 | 20 | 77 | 49 |
| 21 | 21,803 | 2,107 | 8,810 | 5,800 | 3,114 | 155 | 1,684 | 38 | 50 | 45 |
| 22 | 26,007 | 2,805 | 11,260 | 6,627 | 3,300 | 134 | 1,755 | 46 | 40 | 40 |
| 23 | 26,484 | 2,921 | 11,744 | 6,529 | 3,268 | 114 | 1,770 | 57 | 35 | 46 |
| 24 | 23,739 | 2,641 | 10,510 | 5,684 | 3,049 | 100 | 1,601 | 67 | 37 | 50 |

Table D-5c: Population 5 years and over (including institutions) by highest level of education completed, sex and special age group – rural

| | | | | | Highest gra | ade | | | | |
|--------------------------|---------|---------|---------------------------------|-----------------------------------|-----------------------------------|---------|------------------------|--------------------------------|------------------------|-------|
| Age | Total | None | Primary school (grade 1 - 5) | Middle school (grade 6 - 9) | High school (grade 10 - 11) | Diploma | University/ College | Post- graduate and above | Vocational training | Other |
| 25 | 33,460 | 4,929 | 15,565 | 7,432 | 3,478 | 101 | 1,791 | 81 | 29 | 54 |
| 26 | 22,847 | 2,913 | 10,668 | 4,934 | 2,594 | 92 | 1,509 | 76 | 19 | 42 |
| 27 | 24,788 | 3,486 | 11,933 | 5,054 | 2,465 | 113 | 1,583 | 86 | 22 | 46 |
| 28 | 28,962 | 4,459 | 14,386 | 5,598 | 2,591 | 94 | 1,679 | 72 | 20 | 63 |
| 29 | 21,724 | 2,972 | 10,815 | 4,335 | 2,030 | 79 | 1,372 | 78 | 13 | 30 |
| 30 - 34 | 121,450 | 18,569 | 63,761 | 23,359 | 9,070 | 356 | 5,734 | 242 | 118 | 241 |
| 35 - 39 | 110,442 | 18,173 | 62,633 | 19,121 | 6,178 | 279 | 3,546 | 187 | 91 | 234 |
| 40 - 44 | 104,065 | 17,080 | 59,354 | 20,443 | 3,986 | 163 | 2,611 | 110 | 88 | 230 |
| 45 - 49 | 96,825 | 19,544 | 55,411 | 15,601 | 3,674 | 176 | 1,922 | 79 | 76 | 342 |
| 50+ | 329,453 | 103,883 | 185,087 | 27,782 | 6,750 | 354 | 2,589 | 182 | 211 | 2,615 |
| Total 25 years and above | 894,016 | 196,008 | 489,613 | 133,659 | 42,816 | 1,807 | 24,336 | 1,193 | 687 | 3,897 |
| Male | 745,187 | 94,494 | 400,425 | 171,167 | 53,069 | 1,844 | 19,461 | 744 | 674 | 3,309 |
| 5 | 19,873 | 13,610 | 6,261 | - | - | - | - | - | - | 2 |
| 6 | 19,735 | 4,597 | 15,136 | - | - | - | - | - | - | 2 |
| 7 | 21,209 | 2,286 | 18,920 | - | - | - | - | - | - | 3 |
| 8 | 19,692 | 1,453 | 18,235 | - | - | - | - | - | - | 4 |
| 9 | 20,220 | 1,144 | 18,755 | 311 | - | - | - | - | - | 10 |
| 10 | 21,164 | 1,126 | 17,623 | 2,405 | - | - | - | - | - | 10 |
| 11 | 18,995 | 801 | 11,695 | 6,485 | - | - | - | - | - | 14 |
| 12 | 22,697 | 1,092 | 10,486 | 11,093 | - | - | - | - | - | 26 |
| 13 | 23,381 | 1,275 | 8,049 | 13,764 | 256 | - | - | - | - | 37 |
| 14 | 18,717 | 982 | 5,400 | 10,732 | 1,550 | - | - | - | 1 | 52 |
| 15 | 18,089 | 1,190 | 5,560 | 7,700 | 3,592 | - | 7 | - | 1 | 39 |
| 16 | 14,975 | 964 | 4,862 | 5,165 | 3,823 | 7 | 116 | - | 7 | 31 |
| 17 | 13,633 | 834 | 4,479 | 4,501 | 3,372 | 15 | 386 | - | 14 | 32 |

| | | | | | Highest gra | ade | | | | |
|--------------------------|---------|---------|---------------------------------|-----------------------------------|-----------------------------------|---------|------------------------|--------------------------------|------------------------|-------|
| Age | Total | None | Primary school (grade 1 - 5) | Middle school (grade 6 - 9) | High school (grade 10 - 11) | Diploma | University/ College | Post- graduate and above | Vocational training | Other |
| 18 | 17,640 | 1,341 | 6,575 | 5,766 | 3,132 | 55 | 699 | - | 27 | 45 |
| 19 | 12,141 | 851 | 4,267 | 3,873 | 2,234 | 82 | 758 | 4 | 45 | 27 |
| 20 | 14,133 | 1,240 | 5,222 | 4,323 | 2,260 | 104 | 889 | 9 | 42 | 44 |
| 21 | 9,609 | 684 | 3,375 | 2,925 | 1,677 | 82 | 792 | 18 | 18 | 38 |
| 22 | 11,147 | 905 | 4,284 | 3,274 | 1,702 | 71 | 841 | 22 | 19 | 29 |
| 23 | 11,443 | 873 | 4,509 | 3,297 | 1,745 | 72 | 883 | 15 | 17 | 32 |
| 24 | 10,061 | 761 | 3,930 | 2,795 | 1,688 | 58 | 743 | 28 | 24 | 34 |
| 25 | 14,727 | 1,537 | 6,246 | 3,951 | 1,976 | 67 | 849 | 42 | 15 | 44 |
| 26 | 10,026 | 877 | 4,280 | 2,536 | 1,453 | 54 | 739 | 45 | 12 | 30 |
| 27 | 10,922 | 1,069 | 4,779 | 2,708 | 1,380 | 72 | 823 | 45 | 10 | 36 |
| 28 | 12,662 | 1,189 | 5,778 | 3,106 | 1,554 | 62 | 876 | 36 | 10 | 51 |
| 29 | 9,679 | 862 | 4,415 | 2,379 | 1,177 | 50 | 719 | 45 | 6 | 26 |
| 30 - 34 | 54,846 | 5,350 | 27,167 | 13,428 | 5,230 | 251 | 3,013 | 130 | 75 | 202 |
| 35 - 39 | 51,058 | 5,423 | 27,988 | 11,645 | 3,588 | 195 | 1,878 | 89 | 63 | 189 |
| 40 - 44 | 47,155 | 4,596 | 25,818 | 12,471 | 2,456 | 120 | 1,420 | 47 | 55 | 172 |
| 45 - 49 | 45,251 | 5,236 | 25,449 | 10,466 | 2,393 | 134 | 1,198 | 48 | 62 | 265 |
| 50+ | 150,307 | 30,346 | 90,882 | 20,068 | 4,831 | 293 | 1,832 | 121 | 151 | 1,783 |
| Total 25 years and above | 406,633 | 56,485 | 222,802 | 82,758 | 26,038 | 1,298 | 13,347 | 648 | 459 | 2,798 |
| Female | 845,778 | 185,231 | 462,536 | 134,693 | 42,010 | 1,064 | 17,846 | 687 | 447 | 1,264 |
| 5 | 19,171 | 12,828 | 6,339 | - | - | - | - | - | - | 4 |
| 6 | 19,272 | 4,494 | 14,775 | - | - | - | - | - | - | 3 |
| 7 | 19,842 | 2,172 | 17,669 | - | - | - | - | - | - | 1 |
| 8 | 20,213 | 1,514 | 18,697 | - | - | - | - | - | - | 2 |
| 9 | 19,090 | 1,023 | 17,747 | 315 | - | - | - | - | - | 5 |
| 10 | 20,356 | 1,091 | 16,775 | 2,489 | - | - | - | - | - | 1 |

| | | | | | Highest gra | ade | | | | |
|--------------------------|---------|---------|---------------------------------|-----------------------------------|-----------------------------------|---------|------------------------|--------------------------------|------------------------|-------|
| Age | Total | None | Primary school (grade 1 - 5) | Middle school (grade 6 - 9) | High school (grade 10 - 11) | Diploma | University/ College | Post- graduate and above | Vocational training | Other |
| 11 | 18,403 | 813 | 10,914 | 6,669 | - | - | - | - | - | 7 |
| 12 | 22,445 | 1,253 | 10,201 | 10,981 | - | - | - | - | - | 10 |
| 13 | 22,660 | 1,399 | 7,946 | 13,014 | 288 | - | - | - | - | 13 |
| 14 | 19,365 | 1,230 | 6,316 | 9,996 | 1,814 | - | - | - | 1 | 8 |
| 15 | 18,343 | 1,633 | 6,590 | 6,392 | 3,692 | - | 19 | - | 4 | 13 |
| 16 | 16,216 | 1,443 | 6,252 | 4,546 | 3,827 | 8 | 129 | - | 7 | 4 |
| 17 | 14,960 | 1,340 | 5,958 | 4,000 | 3,080 | 35 | 514 | - | 16 | 17 |
| 18 | 20,309 | 2,305 | 9,050 | 5,168 | 2,839 | 82 | 820 | - | 35 | 10 |
| 19 | 13,958 | 1,379 | 6,128 | 3,597 | 1,852 | 100 | 845 | 6 | 37 | 14 |
| 20 | 18,019 | 2,540 | 8,142 | 4,276 | 1,921 | 110 | 979 | 11 | 35 | 5 |
| 21 | 12,194 | 1,423 | 5,435 | 2,875 | 1,437 | 73 | 892 | 20 | 32 | 7 |
| 22 | 14,860 | 1,900 | 6,976 | 3,353 | 1,598 | 63 | 914 | 24 | 21 | 11 |
| 23 | 15,041 | 2,048 | 7,235 | 3,232 | 1,523 | 42 | 887 | 42 | 18 | 14 |
| 24 | 13,678 | 1,880 | 6,580 | 2,889 | 1,361 | 42 | 858 | 39 | 13 | 16 |
| 25 | 18,733 | 3,392 | 9,319 | 3,481 | 1,502 | 34 | 942 | 39 | 14 | 10 |
| 26 | 12,821 | 2,036 | 6,388 | 2,398 | 1,141 | 38 | 770 | 31 | 7 | 12 |
| 27 | 13,866 | 2,417 | 7,154 | 2,346 | 1,085 | 41 | 760 | 41 | 12 | 10 |
| 28 | 16,300 | 3,270 | 8,608 | 2,492 | 1,037 | 32 | 803 | 36 | 10 | 12 |
| 29 | 12,045 | 2,110 | 6,400 | 1,956 | 853 | 29 | 653 | 33 | 7 | 4 |
| 30 - 34 | 66,604 | 13,219 | 36,594 | 9,931 | 3,840 | 105 | 2,721 | 112 | 43 | 39 |
| 35 - 39 | 59,384 | 12,750 | 34,645 | 7,476 | 2,590 | 84 | 1,668 | 98 | 28 | 45 |
| 40 - 44 | 56,910 | 12,484 | 33,536 | 7,972 | 1,530 | 43 | 1,191 | 63 | 33 | 58 |
| 45 - 49 | 51,574 | 14,308 | 29,962 | 5,135 | 1,281 | 42 | 724 | 31 | 14 | 77 |
| 50+ | 179,146 | 73,537 | 94,205 | 7,714 | 1,919 | 61 | 757 | 61 | 60 | 832 |
| Total 25 years and above | 487,383 | 139,523 | 266,811 | 50,901 | 16,778 | 509 | 10,989 | 545 | 228 | 1,099 |

Table D-6a: Population 25 years and over by highest level of education completed and sex (both households and institutions)

| | | | | | Highest | grade | | | | |
|------------|-----------|---------|------------------------------------|-----------------------------------|-----------------------------------|---------|------------------------|-------------------------|------------------------|-------|
| | Total | None | Primary school (grade 1 - 5) | Middle school (grade 6 - 9) | High school (grade 10 - 11) | Diploma | University/ College | Post-graduate and above | Vocational training | Other |
| RAKHINE | 1,089,721 | 219,822 | 558,599 | 177,686 | 69,824 | 2,882 | 52,833 | 2,468 | 1,098 | 4,509 |
| Male | 494,281 | 63,395 | 249,746 | 106,578 | 40,831 | 2,012 | 26,723 | 1,086 | 734 | 3,176 |
| Female | 595,440 | 156,427 | 308,853 | 71,108 | 28,993 | 870 | 26,110 | 1,382 | 364 | 1,333 |
| SITTWAY | 262,866 | 48,813 | 140,950 | 38,077 | 15,869 | 594 | 15,994 | 1,093 | 223 | 1,253 |
| Male | 115,240 | 11,808 | 61,132 | 23,262 | 9,354 | 452 | 7,788 | 398 | 152 | 894 |
| Female | 147,626 | 37,005 | 79,818 | 14,815 | 6,515 | 142 | 8,206 | 695 | 71 | 359 |
| Sittway | 79,024 | 10,187 | 28,270 | 18,047 | 10,535 | 246 | 10,708 | 817 | 95 | 119 |
| Male | 35,707 | 2,688 | 10,979 | 10,409 | 6,055 | 200 | 4,994 | 268 | 65 | 49 |
| Female | 43,317 | 7,499 | 17,291 | 7,638 | 4,480 | 46 | 5,714 | 549 | 30 | 70 |
| Ponnagyun | 62,668 | 11,796 | 38,773 | 7,465 | 1,962 | 128 | 2,021 | 72 | 36 | 415 |
| Male | 27,544 | 2,353 | 17,577 | 4,820 | 1,262 | 102 | 1,061 | 39 | 23 | 307 |
| Female | 35,124 | 9,443 | 21,196 | 2,645 | 700 | 26 | 960 | 33 | 13 | 108 |
| Pauktaw | 66,918 | 14,808 | 42,371 | 6,092 | 1,497 | 112 | 1,502 | 44 | 38 | 454 |
| Male | 29,801 | 3,911 | 19,749 | 3,978 | 962 | 72 | 757 | 15 | 32 | 325 |
| Female | 37,117 | 10,897 | 22,622 | 2,114 | 535 | 40 | 745 | 29 | 6 | 129 |
| Yathedaung | 54,256 | 12,022 | 31,536 | 6,473 | 1,875 | 108 | 1,763 | 160 | 54 | 265 |
| Male | 22,188 | 2,856 | 12,827 | 4,055 | 1,075 | 78 | 976 | 76 | 32 | 213 |
| Female | 32,068 | 9,166 | 18,709 | 2,418 | 800 | 30 | 787 | 84 | 22 | 52 |
| MYAUK U | 327,454 | 76,223 | 176,264 | 48,439 | 13,973 | 623 | 9,985 | 370 | 265 | 1,312 |
| Male | 144,695 | 21,538 | 78,086 | 29,401 | 8,535 | 474 | 5,308 | 208 | 181 | 964 |
| Female | 182,759 | 54,685 | 98,178 | 19,038 | 5,438 | 149 | 4,677 | 162 | 84 | 348 |

| | | Highest grade Primary Middle High | | | | | | | | | | | | |
|------------------------|--------|------------------------------------|------------------------------------|-----------------------------------|-----------------------------------|---------|------------------------|-------------------------|------------------------|-------|--|--|--|--|
| | Total | None | Primary school (grade 1 - 5) | Middle school (grade 6 - 9) | High school (grade 10 - 11) | Diploma | University/ College | Post-graduate and above | Vocational training | Other | | | | |
| Myauk U | 93,104 | 17,598 | 53,701 | 14,521 | 3,943 | 190 | 2,837 | 85 | 59 | 170 | | | | |
| Male | 40,740 | 4,888 | 22,823 | 8,626 | 2,475 | 137 | 1,584 | 55 | 37 | 115 | | | | |
| Female | 52,364 | 12,710 | 30,878 | 5,895 | 1,468 | 53 | 1,253 | 30 | 22 | 55 | | | | |
| Kyauktaw | 87,275 | 17,097 | 46,671 | 15,273 | 4,604 | 170 | 2,958 | 155 | 100 | 247 | | | | |
| Male | 37,002 | 4,155 | 19,363 | 8,911 | 2,648 | 137 | 1,472 | 75 | 77 | 164 | | | | |
| Female | 50,273 | 12,942 | 27,308 | 6,362 | 1,956 | 33 | 1,486 | 80 | 23 | 83 | | | | |
| Minbya | 80,874 | 19,836 | 44,496 | 10,321 | 3,184 | 107 | 2,334 | 80 | 51 | 465 | | | | |
| Male | 36,072 | 5,986 | 19,921 | 6,397 | 1,983 | 89 | 1,272 | 53 | 37 | 334 | | | | |
| Female | 44,802 | 13,850 | 24,575 | 3,924 | 1,201 | 18 | 1,062 | 27 | 14 | 131 | | | | |
| Myebon | 66,201 | 21,692 | 31,396 | 8,324 | 2,242 | 156 | 1,856 | 50 | 55 | 430 | | | | |
| Male | 30,881 | 6,509 | 15,979 | 5,467 | 1,429 | 111 | 980 | 25 | 30 | 351 | | | | |
| Female | 35,320 | 15,183 | 15,417 | 2,857 | 813 | 45 | 876 | 25 | 25 | 79 | | | | |
| MAUNGTAW | 45,754 | 15,903 | 13,748 | 7,471 | 4,004 | 210 | 3,982 | 162 | 43 | 231 | | | | |
| Male | 23,104 | 6,173 | 6,719 | 4,808 | 2,544 | 153 | 2,406 | 103 | 24 | 174 | | | | |
| Female | 22,650 | 9,730 | 7,029 | 2,663 | 1,460 | 57 | 1,576 | 59 | 19 | 57 | | | | |
| Maungtaw | 18,520 | 6,355 | 4,250 | 3,270 | 2,032 | 118 | 2,282 | 63 | 24 | 126 | | | | |
| Male | 9,526 | 2,478 | 1,987 | 2,102 | 1,350 | 92 | 1,382 | 33 | 15 | 87 | | | | |
| Female | 8,994 | 3,877 | 2,263 | 1,168 | 682 | 26 | 900 | 30 | 9 | 39 | | | | |
| Buthidaung | 26,181 | 8,921 | 9,321 | 4,117 | 1,911 | 81 | 1,613 | 97 | 18 | 102 | | | | |
| Male | 13,014 | 3,418 | 4,621 | 2,644 | 1,153 | 54 | 962 | 69 | 8 | 85 | | | | |
| Female | 13,167 | 5,503 | 4,700 | 1,473 | 758 | 27 | 651 | 28 | 10 | 17 | | | | |
| Taungpyoletwe(Sub-TSP) | 1,053 | 627 | 177 | 84 | 61 | 11 | 87 | 2 | 1 | 3 | | | | |
| Male | 564 | 277 | 111 | 62 | 41 | 7 | 62 | 1 | 1 | 2 | | | | |
| Female | 489 | 350 | 66 | 22 | 20 | 4 | 25 | 1 | - | 1 | | | | |

| | | | | | Highest | grade | | | | |
|----------|---------|--------|------------------------------------|-----------------------------------|-----------------------------------|---------|------------------------|-------------------------|------------------------|-------|
| | Total | None | Primary school (grade 1 - 5) | Middle school (grade 6 - 9) | High school (grade 10 - 11) | Diploma | University/ College | Post-graduate and above | Vocational training | Other |
| KYAUKPYU | 244,621 | 56,334 | 123,799 | 36,895 | 14,665 | 673 | 10,929 | 363 | 341 | 622 |
| Male | 110,930 | 15,937 | 56,934 | 22,357 | 8,757 | 442 | 5,678 | 198 | 213 | 414 |
| Female | 133,691 | 40,397 | 66,865 | 14,538 | 5,908 | 231 | 5,251 | 165 | 128 | 208 |
| Kyaukpyu | 89,450 | 27,767 | 38,958 | 12,049 | 5,484 | 238 | 4,461 | 121 | 62 | 310 |
| Male | 41,009 | 7,522 | 19,414 | 7,689 | 3,428 | 174 | 2,441 | 75 | 46 | 220 |
| Female | 48,441 | 20,245 | 19,544 | 4,360 | 2,056 | 64 | 2,020 | 46 | 16 | 90 |
| Mannaung | 38,068 | 3,348 | 23,274 | 6,885 | 2,609 | 107 | 1,730 | 35 | 64 | 16 |
| Male | 16,114 | 933 | 9,389 | 3,646 | 1,325 | 67 | 711 | 14 | 21 | 8 |
| Female | 21,954 | 2,415 | 13,885 | 3,239 | 1,284 | 40 | 1,019 | 21 | 43 | 8 |
| Yanbye | 56,814 | 8,871 | 31,757 | 10,237 | 3,138 | 193 | 2,320 | 89 | 115 | 94 |
| Male | 24,520 | 2,289 | 12,942 | 6,053 | 1,830 | 114 | 1,140 | 32 | 73 | 47 |
| Female | 32,294 | 6,582 | 18,815 | 4,184 | 1,308 | 79 | 1,180 | 57 | 42 | 47 |
| An | 60,289 | 16,348 | 29,810 | 7,724 | 3,434 | 135 | 2,418 | 118 | 100 | 202 |
| Male | 29,287 | 5,193 | 15,189 | 4,969 | 2,174 | 87 | 1,386 | 77 | 73 | 139 |
| Female | 31,002 | 11,155 | 14,621 | 2,755 | 1,260 | 48 | 1,032 | 41 | 27 | 63 |
| THANDWE | 209,026 | 22,549 | 103,838 | 46,804 | 21,313 | 782 | 11,943 | 480 | 226 | 1,091 |
| Male | 100,312 | 7,939 | 46,875 | 26,750 | 11,641 | 491 | 5,543 | 179 | 164 | 730 |
| Female | 108,714 | 14,610 | 56,963 | 20,054 | 9,672 | 291 | 6,400 | 301 | 62 | 361 |
| Thandwe | 81,231 | 7,590 | 38,706 | 19,006 | 9,379 | 370 | 5,590 | 267 | 124 | 199 |
| Male | 38,867 | 2,767 | 17,319 | 10,620 | 5,037 | 246 | 2,553 | 102 | 98 | 125 |
| Female | 42,364 | 4,823 | 21,387 | 8,386 | 4,342 | 124 | 3,037 | 165 | 26 | 74 |
| Taungup | 63,788 | 8,147 | 31,914 | 13,243 | 6,049 | 226 | 3,864 | 152 | 55 | 138 |
| Male | 30,273 | 2,943 | 13,987 | 7,822 | 3,385 | 129 | 1,810 | 57 | 35 | 105 |
| Female | 33,515 | 5,204 | 17,927 | 5,421 | 2,664 | 97 | 2,054 | 95 | 20 | 33 |

| | | Highest grade | | | | | | | | | | | |
|--------------------|--------|---------------|------------------------------------|-----------------------------------|-----------------------------------|---------|------------------------|-------------------------|------------------------|-------|--|--|--|
| | Total | None | Primary school (grade 1 - 5) | Middle school (grade 6 - 9) | High school (grade 10 - 11) | Diploma | University/ College | Post-graduate and above | Vocational training | Other | | | |
| Gwa | 25,743 | 1,747 | 12,170 | 6,918 | 2,872 | 97 | 1,280 | 40 | 25 | 594 | | | |
| Male | 12,801 | 680 | 5,665 | 3,852 | 1,545 | 56 | 586 | 15 | 17 | 385 | | | |
| Female | 12,942 | 1,067 | 6,505 | 3,066 | 1,327 | 41 | 694 | 25 | 8 | 209 | | | |
| Maei(Sub-Tsp) | 23,192 | 4,231 | 13,481 | 3,546 | 1,213 | 28 | 523 | 8 | 9 | 153 | | | |
| Male | 11,164 | 1,237 | 6,534 | 2,216 | 758 | 21 | 276 | 4 | 6 | 112 | | | |
| Female | 12,028 | 2,994 | 6,947 | 1,330 | 455 | 7 | 247 | 4 | 3 | 41 | | | |
| Kyeintali(Sub-Tsp) | 15,072 | 834 | 7,567 | 4,091 | 1,800 | 61 | 686 | 13 | 13 | 7 | | | |
| Male | 7,207 | 312 | 3,370 | 2,240 | 916 | 39 | 318 | 1 | 8 | 3 | | | |
| Female | 7,865 | 522 | 4,197 | 1,851 | 884 | 22 | 368 | 12 | 5 | 4 | | | |

Table D-6b: Population 25 years and over in conventional households by highest level of education completed and sex

| | | | | | Highest gr | ade | | | | |
|------------|-----------|---------|------------------------------------|-----------------------------------|--------------------------------|---------|------------------------|--------------------------------|------------------------|-------|
| | Total | None | Primary school (grade 1 - 5) | Middle school (grade 6 - 9) | High school (grade 10 - 11) | Diploma | University/ College | Post- graduate and above | Vocational training | Other |
| RAKHINE | 1,054,437 | 215,490 | 548,351 | 170,034 | 64,632 | 2,060 | 46,702 | 1,940 | 998 | 4,230 |
| Male | 465,288 | 60,147 | 242,107 | 99,917 | 36,096 | 1,237 | 21,503 | 708 | 642 | 2,931 |
| Female | 589,149 | 155,343 | 306,244 | 70,117 | 28,536 | 823 | 25,199 | 1,232 | 356 | 1,299 |
| SITTWAY | 255,778 | 47,623 | 139,088 | 36,738 | 14,901 | 386 | 14,680 | 945 | 202 | 1,215 |
| Male | 109,193 | 10,874 | 59,622 | 22,052 | 8,441 | 247 | 6,659 | 308 | 133 | 857 |
| Female | 146,585 | 36,749 | 79,466 | 14,686 | 6,460 | 139 | 8,021 | 637 | 69 | 358 |
| Sittway | 74,777 | 9,397 | 27,415 | 17,220 | 9,866 | 128 | 9,863 | 694 | 79 | 115 |
| Male | 32,058 | 2,060 | 10,265 | 9,658 | 5,421 | 83 | 4,272 | 203 | 51 | 45 |
| Female | 42,719 | 7,337 | 17,150 | 7,562 | 4,445 | 45 | 5,591 | 491 | 28 | 70 |
| Ponnagyun | 61,733 | 11,670 | 38,453 | 7,290 | 1,867 | 91 | 1,864 | 65 | 33 | 400 |
| Male | 26,764 | 2,264 | 17,322 | 4,668 | 1,177 | 65 | 923 | 32 | 20 | 293 |
| Female | 34,969 | 9,406 | 21,131 | 2,622 | 690 | 26 | 941 | 33 | 13 | 107 |
| Pauktaw | 66,018 | 14,676 | 42,009 | 5,938 | 1,386 | 84 | 1,393 | 42 | 38 | 452 |
| Male | 29,061 | 3,814 | 19,473 | 3,839 | 854 | 44 | 669 | 13 | 32 | 323 |
| Female | 36,957 | 10,862 | 22,536 | 2,099 | 532 | 40 | 724 | 29 | 6 | 129 |
| Yathedaung | 53,250 | 11,880 | 31,211 | 6,290 | 1,782 | 83 | 1,560 | 144 | 52 | 248 |
| Male | 21,310 | 2,736 | 12,562 | 3,887 | 989 | 55 | 795 | 60 | 30 | 196 |
| Female | 31,940 | 9,144 | 18,649 | 2,403 | 793 | 28 | 765 | 84 | 22 | 52 |
| MYAUK U | 321,931 | 75,255 | 174,544 | 47,404 | 13,189 | 459 | 9,223 | 312 | 257 | 1,288 |
| Male | 140,133 | 20,835 | 76,779 | 28,493 | 7,817 | 313 | 4,623 | 155 | 173 | 945 |
| Female | 181,798 | 54,420 | 97,765 | 18,911 | 5,372 | 146 | 4,600 | 157 | 84 | 343 |

| | | | | | Highest gr | ade | | | | |
|------------------------|--------|--------|------------------------------------|-----------------------------------|--------------------------------|---------|------------------------|--------------------------------|---------------------|-------|
| | Total | None | Primary school (grade 1 - 5) | Middle school (grade 6 - 9) | High school (grade 10 - 11) | Diploma | University/ College | Post- graduate and above | Vocational training | Other |
| Myauk U | 91,494 | 17,296 | 53,202 | 14,249 | 3,736 | 131 | 2,589 | 70 | 57 | 164 |
| Male | 39,430 | 4,675 | 22,460 | 8,385 | 2,280 | 79 | 1,363 | 41 | 35 | 112 |
| Female | 52,064 | 12,621 | 30,742 | 5,864 | 1,456 | 52 | 1,226 | 29 | 22 | 52 |
| Kyauktaw | 85,987 | 16,809 | 46,347 | 15,060 | 4,396 | 130 | 2,764 | 141 | 98 | 242 |
| Male | 35,912 | 3,942 | 19,099 | 8,725 | 2,455 | 98 | 1,296 | 63 | 75 | 159 |
| Female | 50,075 | 12,867 | 27,248 | 6,335 | 1,941 | 32 | 1,468 | 78 | 23 | 83 |
| Minbya | 79,344 | 19,610 | 44,052 | 9,992 | 2,955 | 63 | 2,106 | 56 | 48 | 462 |
| Male | 34,729 | 5,793 | 19,552 | 6,097 | 1,778 | 46 | 1,067 | 31 | 34 | 331 |
| Female | 44,615 | 13,817 | 24,500 | 3,895 | 1,177 | 17 | 1,039 | 25 | 14 | 131 |
| Myebon | 65,106 | 21,540 | 30,943 | 8,103 | 2,102 | 135 | 1,764 | 45 | 54 | 420 |
| Male | 30,062 | 6,425 | 15,668 | 5,286 | 1,304 | 90 | 897 | 20 | 29 | 343 |
| Female | 35,044 | 15,115 | 15,275 | 2,817 | 798 | 45 | 867 | 25 | 25 | 77 |
| MAUNGTAW | 41,412 | 15,281 | 13,094 | 6,510 | 3,365 | 129 | 2,764 | 73 | 34 | 162 |
| Male | 19,047 | 5,600 | 6,094 | 3,863 | 1,927 | 73 | 1,335 | 32 | 15 | 108 |
| Female | 22,365 | 9,681 | 7,000 | 2,647 | 1,438 | 56 | 1,429 | 41 | 19 | 54 |
| Maungtaw | 16,589 | 6,301 | 4,068 | 2,826 | 1,648 | 70 | 1,519 | 28 | 18 | 111 |
| Male | 7,774 | 2,428 | 1,819 | 1,670 | 985 | 44 | 733 | 12 | 9 | 74 |
| Female | 8,815 | 3,873 | 2,249 | 1,156 | 663 | 26 | 786 | 16 | 9 | 37 |
| Buthidaung | 23,840 | 8,354 | 8,850 | 3,601 | 1,664 | 53 | 1,209 | 45 | 16 | 48 |
| Male | 10,766 | 2,896 | 4,165 | 2,132 | 909 | 26 | 580 | 20 | 6 | 32 |
| Female | 13,074 | 5,458 | 4,685 | 1,469 | 755 | 27 | 629 | 25 | 10 | 16 |
| Taungpyoletwe(Sub-TSP) | 983 | 626 | 176 | 83 | 53 | 6 | 36 | - | - | 3 |
| Male | 507 | 276 | 110 | 61 | 33 | 3 | 22 | - | - | 2 |
| Female | 476 | 350 | 66 | 22 | 20 | 3 | 14 | - | - | 1 |

| | | Highest grade | | | | | | | | | | | |
|----------|---------|---------------|------------------------------------|-----------------------------------|--------------------------------|---------|------------------------|--------------------------------|------------------------|-------|--|--|--|
| | Total | None | Primary school (grade 1 - 5) | Middle school (grade 6 - 9) | High school (grade 10 - 11) | Diploma | University/ College | Post- graduate and above | Vocational training | Other | | | |
| KYAUKPYU | 234,814 | 55,457 | 120,562 | 34,603 | 13,207 | 514 | 9,349 | 274 | 309 | 539 | | | |
| Male | 103,060 | 15,388 | 54,653 | 20,432 | 7,421 | 287 | 4,236 | 118 | 181 | 344 | | | |
| Female | 131,754 | 40,069 | 65,909 | 14,171 | 5,786 | 227 | 5,113 | 156 | 128 | 195 | | | |
| Kyaukpyu | 84,037 | 27,270 | 37,175 | 10,834 | 4,712 | 151 | 3,513 | 88 | 46 | 248 | | | |
| Male | 36,803 | 7,223 | 18,217 | 6,715 | 2,734 | 89 | 1,584 | 44 | 30 | 167 | | | |
| Female | 47,234 | 20,047 | 18,958 | 4,119 | 1,978 | 62 | 1,929 | 44 | 16 | 81 | | | |
| Mannaung | 37,398 | 3,314 | 23,032 | 6,706 | 2,507 | 86 | 1,649 | 27 | 63 | 14 | | | |
| Male | 15,520 | 908 | 9,186 | 3,479 | 1,230 | 47 | 638 | 6 | 20 | 6 | | | |
| Female | 21,878 | 2,406 | 13,846 | 3,227 | 1,277 | 39 | 1,011 | 21 | 43 | 8 | | | |
| Yanbye | 55,472 | 8,785 | 31,247 | 9,895 | 2,939 | 168 | 2,161 | 83 | 109 | 85 | | | |
| Male | 23,449 | 2,227 | 12,591 | 5,772 | 1,650 | 89 | 988 | 26 | 67 | 39 | | | |
| Female | 32,023 | 6,558 | 18,656 | 4,123 | 1,289 | 79 | 1,173 | 57 | 42 | 46 | | | |
| An | 57,907 | 16,088 | 29,108 | 7,168 | 3,049 | 109 | 2,026 | 76 | 91 | 192 | | | |
| Male | 27,288 | 5,030 | 14,659 | 4,466 | 1,807 | 62 | 1,026 | 42 | 64 | 132 | | | |
| Female | 30,619 | 11,058 | 14,449 | 2,702 | 1,242 | 47 | 1,000 | 34 | 27 | 60 | | | |
| THANDWE | 200,502 | 21,874 | 101,063 | 44,779 | 19,970 | 572 | 10,686 | 336 | 196 | 1,026 | | | |
| Male | 93,855 | 7,450 | 44,959 | 25,077 | 10,490 | 317 | 4,650 | 95 | 140 | 677 | | | |
| Female | 106,647 | 14,424 | 56,104 | 19,702 | 9,480 | 255 | 6,036 | 241 | 56 | 349 | | | |
| Thandwe | 76,110 | 7,204 | 37,054 | 17,842 | 8,615 | 219 | 4,728 | 169 | 103 | 176 | | | |
| Male | 35,253 | 2,506 | 16,255 | 9,713 | 4,410 | 126 | 2,000 | 47 | 82 | 114 | | | |
| Female | 40,857 | 4,698 | 20,799 | 8,129 | 4,205 | 93 | 2,728 | 122 | 21 | 62 | | | |
| Taungup | 61,555 | 7,979 | 31,189 | 12,645 | 5,691 | 203 | 3,576 | 112 | 49 | 111 | | | |
| Male | 28,403 | 2,808 | 13,443 | 7,285 | 3,059 | 108 | 1,560 | 33 | 29 | 78 | | | |
| Female | 33,152 | 5,171 | 17,746 | 5,360 | 2,632 | 95 | 2,016 | 79 | 20 | 33 | | | |

| | | Highest grade | | | | | | | | | | | | |
|--------------------|--------|---------------|------------------------------------|-----------------------------------|--------------------------------|---------|------------------------|--------------------------------|------------------------|-------|--|--|--|--|
| | Total | None | Primary school (grade 1 - 5) | Middle school (grade 6 - 9) | High school (grade 10 - 11) | Diploma | University/ College | Post- graduate and above | Vocational training | Other | | | | |
| Gwa | 25,192 | 1,691 | 11,981 | 6,805 | 2,776 | 81 | 1,218 | 36 | 23 | 581 | | | | |
| Male | 12,335 | 636 | 5,504 | 3,756 | 1,461 | 43 | 535 | 12 | 16 | 372 | | | | |
| Female | 12,857 | 1,055 | 6,477 | 3,049 | 1,315 | 38 | 683 | 24 | 7 | 209 | | | | |
| Maei(Sub-Tsp) | 22,845 | 4,183 | 13,377 | 3,456 | 1,144 | 18 | 500 | 6 | 9 | 152 | | | | |
| Male | 10,853 | 1,196 | 6,455 | 2,129 | 689 | 11 | 254 | 2 | 6 | 111 | | | | |
| Female | 11,992 | 2,987 | 6,922 | 1,327 | 455 | 7 | 246 | 4 | 3 | 41 | | | | |
| Kyeintali(Sub-Tsp) | 14,800 | 817 | 7,462 | 4,031 | 1,744 | 51 | 664 | 13 | 12 | 6 | | | | |
| Male | 7,011 | 304 | 3,302 | 2,194 | 871 | 29 | 301 | 1 | 7 | 2 | | | | |
| Female | 7,789 | 513 | 4,160 | 1,837 | 873 | 22 | 363 | 12 | 5 | 4 | | | | |

Table D-6c: Population 25 years and over in institutions by highest level of education completed and sex

| | | | | | Highest gra | ade | | | | |
|------------|--------|-------|------------------------------------|-----------------------------------|--------------------------------|---------|------------------------|--------------------------------|---------------------|-------|
| | Total | None | Primary school (grade 1 - 5) | Middle school (grade 6 - 9) | High school (grade 10 - 11) | Diploma | University/ College | Post- graduate and above | Vocational training | Other |
| RAKHINE | 35,284 | 4,332 | 10,248 | 7,652 | 5,192 | 822 | 6,131 | 528 | 100 | 279 |
| Male | 28,993 | 3,248 | 7,639 | 6,661 | 4,735 | 775 | 5,220 | 378 | 92 | 245 |
| Female | 6,291 | 1,084 | 2,609 | 991 | 457 | 47 | 911 | 150 | 8 | 34 |
| SITTWAY | 7,088 | 1,190 | 1,862 | 1,339 | 968 | 208 | 1,314 | 148 | 21 | 38 |
| Male | 6,047 | 934 | 1,510 | 1,210 | 913 | 205 | 1,129 | 90 | 19 | 37 |
| Female | 1,041 | 256 | 352 | 129 | 55 | 3 | 185 | 58 | 2 | 1 |
| Sittway | 4,247 | 790 | 855 | 827 | 669 | 118 | 845 | 123 | 16 | 4 |
| Male | 3,649 | 628 | 714 | 751 | 634 | 117 | 722 | 65 | 14 | 4 |
| Female | 598 | 162 | 141 | 76 | 35 | 1 | 123 | 58 | 2 | - |
| Ponnagyun | 935 | 126 | 320 | 175 | 95 | 37 | 157 | 7 | 3 | 15 |
| Male | 780 | 89 | 255 | 152 | 85 | 37 | 138 | 7 | 3 | 14 |
| Female | 155 | 37 | 65 | 23 | 10 | - | 19 | - | - | 1 |
| Pauktaw | 900 | 132 | 362 | 154 | 111 | 28 | 109 | 2 | - | 2 |
| Male | 740 | 97 | 276 | 139 | 108 | 28 | 88 | 2 | - | 2 |
| Female | 160 | 35 | 86 | 15 | 3 | - | 21 | - | - | - |
| Yathedaung | 1,006 | 142 | 325 | 183 | 93 | 25 | 203 | 16 | 2 | 17 |
| Male | 878 | 120 | 265 | 168 | 86 | 23 | 181 | 16 | 2 | 17 |
| Female | 128 | 22 | 60 | 15 | 7 | 2 | 22 | - | - | - |
| MYAUK U | 5,523 | 968 | 1,720 | 1,035 | 784 | 164 | 762 | 58 | 8 | 24 |
| Male | 4,562 | 703 | 1,307 | 908 | 718 | 161 | 685 | 53 | 8 | 19 |
| Female | 961 | 265 | 413 | 127 | 66 | 3 | 77 | 5 | - | 5 |

| | | | | | Highest gra | ade | | | | |
|------------------------|-------|------|------------------------------------|-----------------------------------|--------------------------------|---------|------------------------|--------------------------------|---------------------|-------|
| | Total | None | Primary school (grade 1 - 5) | Middle school (grade 6 - 9) | High school (grade 10 - 11) | Diploma | University/ College | Post- graduate and above | Vocational training | Other |
| Myauk U | 1,610 | 302 | 499 | 272 | 207 | 59 | 248 | 15 | 2 | 6 |
| Male | 1,310 | 213 | 363 | 241 | 195 | 58 | 221 | 14 | 2 | 3 |
| Female | 300 | 89 | 136 | 31 | 12 | 1 | 27 | 1 | - | 3 |
| Kyauktaw | 1,288 | 288 | 324 | 213 | 208 | 40 | 194 | 14 | 2 | 5 |
| Male | 1,090 | 213 | 264 | 186 | 193 | 39 | 176 | 12 | 2 | 5 |
| Female | 198 | 75 | 60 | 27 | 15 | 1 | 18 | 2 | - | - |
| Minbya | 1,530 | 226 | 444 | 329 | 229 | 44 | 228 | 24 | 3 | 3 |
| Male | 1,343 | 193 | 369 | 300 | 205 | 43 | 205 | 22 | 3 | 3 |
| Female | 187 | 33 | 75 | 29 | 24 | 1 | 23 | 2 | - | - |
| Myebon | 1,095 | 152 | 453 | 221 | 140 | 21 | 92 | 5 | 1 | 10 |
| Male | 819 | 84 | 311 | 181 | 125 | 21 | 83 | 5 | 1 | 8 |
| Female | 276 | 68 | 142 | 40 | 15 | - | 9 | - | - | 2 |
| MAUNGTAW | 4,342 | 622 | 654 | 961 | 639 | 81 | 1,218 | 89 | 9 | 69 |
| Male | 4,057 | 573 | 625 | 945 | 617 | 80 | 1,071 | 71 | 9 | 66 |
| Female | 285 | 49 | 29 | 16 | 22 | 1 | 147 | 18 | - | 3 |
| Maungtaw | 1,931 | 54 | 182 | 444 | 384 | 48 | 763 | 35 | 6 | 15 |
| Male | 1,752 | 50 | 168 | 432 | 365 | 48 | 649 | 21 | 6 | 13 |
| Female | 179 | 4 | 14 | 12 | 19 | - | 114 | 14 | - | 2 |
| Buthidaung | 2,341 | 567 | 471 | 516 | 247 | 28 | 404 | 52 | 2 | 54 |
| Male | 2,248 | 522 | 456 | 512 | 244 | 28 | 382 | 49 | 2 | 53 |
| Female | 93 | 45 | 15 | 4 | 3 | - | 22 | 3 | - | 1 |
| Taungpyoletwe(Sub-TSP) | 70 | 1 | 1 | 1 | 8 | 5 | 51 | 2 | 1 | - |
| Male | 57 | 1 | 1 | 1 | 8 | 4 | 40 | 1 | 1 | - |
| Female | 13 | - | - | - | - | 1 | 11 | 1 | - | - |

| | | | | | Highest gra | ade | | | | |
|----------|-------|------|------------------------------------|-----------------------------------|--------------------------------|---------|------------------------|--------------------------------|------------------------|-------|
| | Total | None | Primary school (grade 1 - 5) | Middle school (grade 6 - 9) | High school (grade 10 - 11) | Diploma | University/ College | Post- graduate and above | Vocational training | Other |
| KYAUKPYU | 9,807 | 877 | 3,237 | 2,292 | 1,458 | 159 | 1,580 | 89 | 32 | 83 |
| Male | 7,870 | 549 | 2,281 | 1,925 | 1,336 | 155 | 1,442 | 80 | 32 | 70 |
| Female | 1,937 | 328 | 956 | 367 | 122 | 4 | 138 | 9 | - | 13 |
| Kyaukpyu | 5,413 | 497 | 1,783 | 1,215 | 772 | 87 | 948 | 33 | 16 | 62 |
| Male | 4,206 | 299 | 1,197 | 974 | 694 | 85 | 857 | 31 | 16 | 53 |
| Female | 1,207 | 198 | 586 | 241 | 78 | 2 | 91 | 2 | - | 9 |
| Mannaung | 670 | 34 | 242 | 179 | 102 | 21 | 81 | 8 | 1 | 2 |
| Male | 594 | 25 | 203 | 167 | 95 | 20 | 73 | 8 | 1 | 2 |
| Female | 76 | 9 | 39 | 12 | 7 | 1 | 8 | - | - | - |
| Yanbye | 1,342 | 86 | 510 | 342 | 199 | 25 | 159 | 6 | 6 | 9 |
| Male | 1,071 | 62 | 351 | 281 | 180 | 25 | 152 | 6 | 6 | 8 |
| Female | 271 | 24 | 159 | 61 | 19 | - | 7 | - | - | 1 |
| An | 2,382 | 260 | 702 | 556 | 385 | 26 | 392 | 42 | 9 | 10 |
| Male | 1,999 | 163 | 530 | 503 | 367 | 25 | 360 | 35 | 9 | 7 |
| Female | 383 | 97 | 172 | 53 | 18 | 1 | 32 | 7 | - | 3 |

| | | | | | Highest gra | ade | | | | |
|--------------------|-------|------|------------------------------------|-----------------------------------|--------------------------------|---------|------------------------|--------------------------------|---------------------|-------|
| | Total | None | Primary school (grade 1 - 5) | Middle school (grade 6 - 9) | High school (grade 10 - 11) | Diploma | University/ College | Post- graduate and above | Vocational training | Other |
| THANDWE | 8,524 | 675 | 2,775 | 2,025 | 1,343 | 210 | 1,257 | 144 | 30 | 65 |
| Male | 6,457 | 489 | 1,916 | 1,673 | 1,151 | 174 | 893 | 84 | 24 | 53 |
| Female | 2,067 | 186 | 859 | 352 | 192 | 36 | 364 | 60 | 6 | 12 |
| Thandwe | 5,121 | 386 | 1,652 | 1,164 | 764 | 151 | 862 | 98 | 21 | 23 |
| Male | 3,614 | 261 | 1,064 | 907 | 627 | 120 | 553 | 55 | 16 | 11 |
| Female | 1,507 | 125 | 588 | 257 | 137 | 31 | 309 | 43 | 5 | 12 |
| Taungup | 2,233 | 168 | 725 | 598 | 358 | 23 | 288 | 40 | 6 | 27 |
| Male | 1,870 | 135 | 544 | 537 | 326 | 21 | 250 | 24 | 6 | 27 |
| Female | 363 | 33 | 181 | 61 | 32 | 2 | 38 | 16 | - | - |
| Gwa | 551 | 56 | 189 | 113 | 96 | 16 | 62 | 4 | 2 | 13 |
| Male | 466 | 44 | 161 | 96 | 84 | 13 | 51 | 3 | 1 | 13 |
| Female | 85 | 12 | 28 | 17 | 12 | 3 | 11 | 1 | 1 | - |
| Maei(Sub-Tsp) | 347 | 48 | 104 | 90 | 69 | 10 | 23 | 2 | - | 1 |
| Male | 311 | 41 | 79 | 87 | 69 | 10 | 22 | 2 | - | 1 |
| Female | 36 | 7 | 25 | 3 | - | - | 1 | - | - | - |
| Kyeintali(Sub-Tsp) | 272 | 17 | 105 | 60 | 56 | 10 | 22 | - | 1 | 1 |
| Male | 196 | 8 | 68 | 46 | 45 | 10 | 17 | - | 1 | 1 |
| Female | 76 | 9 | 37 | 14 | 11 | | 5 | - | - | - |



Series E: Economic Characteristics

Table E-1a: Population 10 years and over by usual activity status, labour force participation rate, unemployment rate and employment to population ratio by sex and age group, Rakhine State

| | Usual activity status | | | | | | |
|------------------------|-----------------------|----------|------------|-----------------------|-------------------------------------|-----------------------|------------------------------------|
| Age | Total | Employed | Unemployed | Economically inactive | Labour force participation rate (%) | Unemployment rate (%) | Employment to population ratio (%) |
| Rakhine Urban/Rural | | | | | | | |
| Both sexes | | | | | | | |
| 10 -14 | 245,518 | 12,848 | 9,002 | 223,668 | 8.9 | 41.2 | 5.2 |
| 15 - 19 | 195,491 | 56,570 | 28,529 | 110,392 | 43.5 | 33.5 | 28.9 |
| 20 - 24 | 160,262 | 74,862 | 20,876 | 64,524 | 59.7 | 21.8 | 46.7 |
| 25 - 29 | 160,895 | 87,516 | 12,087 | 61,292 | 61.9 | 12.1 | 54.4 |
| 30 - 34 | 148,649 | 87,150 | 6,523 | 54,976 | 63.0 | 7.0 | 58.6 |
| 35 - 39 | 134,866 | 82,795 | 3,890 | 48,181 | 64.3 | 4.5 | 61.4 |
| 40 - 44 | 127,614 | 78,762 | 2,718 | 46,134 | 63.8 | 3.3 | 61.7 |
| 45 - 49 | 118,666 | 73,582 | 2,087 | 42,997 | 63.8 | 2.8 | 62.0 |
| 50 - 54 | 107,296 | 64,989 | 1,619 | 40,688 | 62.1 | 2.4 | 60.6 |
| 55 - 59 | 85,220 | 49,319 | 1,090 | 34,811 | 59.2 | 2.2 | 57.9 |
| 60 - 64 | 66,602 | 31,550 | 605 | 34,447 | 48.3 | 1.9 | 47.4 |
| 65 - 69 | 50,205 | 18,924 | 377 | 30,904 | 38.4 | 2.0 | 37.7 |
| 70 - 74 | 34,517 | 8,261 | 143 | 26,113 | 24.3 | 1.7 | 23.9 |
| 75 - 79 | 26,589 | 4,093 | 90 | 22,406 | 15.7 | 2.2 | 15.4 |
| 80 - 84 | 17,369 | 1,382 | 39 | 15,948 | 8.2 | 2.7 | 8.0 |
| 85 - 89 | 7,928 | 432 | 18 | 7,478 | 5.7 | 4.0 | 5.4 |
| 90 + | 3,305 | 134 | 5 | 3,166 | 4.2 | 3.6 | 4.1 |
| Total 15+ | 1,445,474 | 720,321 | 80,696 | 644,457 | 55.4 | 10.1 | 49.8 |
| Total 10+ | 1,690,992 | 733,169 | 89,698 | 868,125 | 48.7 | 10.9 | 43.4 |
| Population Age 10 - 17 | 362,600 | 40,268 | 24,865 | 297,467 | 18.0 | 38.2 | 11.1 |
| Population Age 15 - 64 | 1,305,561 | 687,095 | 80,024 | 538,442 | 58.8 | 10.4 | 52.6 |

| | | Usual | activity status | | | | |
|------------------------|---------|----------|-----------------|-----------------------|-------------------------------------|-----------------------|------------------------------------|
| Age | Total | Employed | Unemployed | Economically inactive | Labour force participation rate (%) | Unemployment rate (%) | Employment to population ratio (%) |
| Male | | | | | | | |
| 10 -14 | 124,154 | 7,139 | 4,808 | 112,207 | 9.6 | 40.2 | 5.8 |
| 15 - 19 | 93,828 | 34,489 | 15,888 | 43,451 | 53.7 | 31.5 | 36.8 |
| 20 - 24 | 70,599 | 46,974 | 11,346 | 12,279 | 82.6 | 19.5 | 66.5 |
| 25 - 29 | 71,507 | 57,185 | 6,719 | 7,603 | 89.4 | 10.5 | 80.0 |
| 30 - 34 | 67,652 | 57,796 | 3,793 | 6,063 | 91.0 | 6.2 | 85.4 |
| 35 - 39 | 62,476 | 54,978 | 2,412 | 5,086 | 91.9 | 4.2 | 88.0 |
| 40 - 44 | 57,881 | 51,630 | 1,745 | 4,506 | 92.2 | 3.3 | 89.2 |
| 45 - 49 | 55,017 | 49,248 | 1,363 | 4,406 | 92.0 | 2.7 | 89.5 |
| 50 - 54 | 49,600 | 43,829 | 1,083 | 4,688 | 90.5 | 2.4 | 88.4 |
| 55 - 59 | 39,655 | 33,928 | 727 | 5,000 | 87.4 | 2.1 | 85.6 |
| 60 - 64 | 30,409 | 22,244 | 433 | 7,732 | 74.6 | 1.9 | 73.1 |
| 65 - 69 | 22,452 | 13,743 | 260 | 8,449 | 62.4 | 1.9 | 61.2 |
| 70 - 74 | 15,091 | 6,164 | 103 | 8,824 | 41.5 | 1.6 | 40.8 |
| 75 - 79 | 11,592 | 3,120 | 55 | 8,417 | 27.4 | 1.7 | 26.9 |
| 80 - 84 | 6,965 | 1,015 | 16 | 5,934 | 14.8 | 1.6 | 14.6 |
| 85 - 89 | 2,908 | 286 | 9 | 2,613 | 10.1 | 3.1 | 9.8 |
| 90 + | 1,076 | 80 | 2 | 994 | 7.6 | 2.4 | 7.4 |
| Total 15+ | 658,708 | 476,709 | 45,954 | 136,045 | 79.3 | 8.8 | 72.4 |
| Total 10+ | 782,862 | 483,848 | 50,762 | 248,252 | 68.3 | 9.5 | 61.8 |
| Population Age 10 - 17 | 181,228 | 23,478 | 13,662 | 144,088 | 20.5 | 36.8 | 13.0 |
| Population Age 15 - 64 | 598,624 | 452,301 | 45,509 | 100,814 | 83.2 | 9.1 | 75.6 |

| | | Usua | l activity status | | | | |
|------------------------|---------|----------|-------------------|-----------------------|-------------------------------------|-----------------------|------------------------------------|
| Age | Total | Employed | Unemployed | Economically inactive | Labour force participation rate (%) | Unemployment rate (%) | Employment to population ratio (%) |
| Female | | | | | | | |
| 10 -14 | 121,364 | 5,709 | 4,194 | 111,461 | 8.2 | 42.4 | 4.7 |
| 15 - 19 | 101,663 | 22,081 | 12,641 | 66,941 | 34.2 | 36.4 | 21.7 |
| 20 - 24 | 89,663 | 27,888 | 9,530 | 52,245 | 41.7 | 25.5 | 31.1 |
| 25 - 29 | 89,388 | 30,331 | 5,368 | 53,689 | 39.9 | 15.0 | 33.9 |
| 30 - 34 | 80,997 | 29,354 | 2,730 | 48,913 | 39.6 | 8.5 | 36.2 |
| 35 - 39 | 72,390 | 27,817 | 1,478 | 43,095 | 40.5 | 5.0 | 38.4 |
| 40 - 44 | 69,733 | 27,132 | 973 | 41,628 | 40.3 | 3.5 | 38.9 |
| 45 - 49 | 63,649 | 24,334 | 724 | 38,591 | 39.4 | 2.9 | 38.2 |
| 50 - 54 | 57,696 | 21,160 | 536 | 36,000 | 37.6 | 2.5 | 36.7 |
| 55 - 59 | 45,565 | 15,391 | 363 | 29,811 | 34.6 | 2.3 | 33.8 |
| 60 - 64 | 36,193 | 9,306 | 172 | 26,715 | 26.2 | 1.8 | 25.7 |
| 65 - 69 | 27,753 | 5,181 | 117 | 22,455 | 19.1 | 2.2 | 18.7 |
| 70 - 74 | 19,426 | 2,097 | 40 | 17,289 | 11.0 | 1.9 | 10.8 |
| 75 - 79 | 14,997 | 973 | 35 | 13,989 | 6.7 | 3.5 | 6.5 |
| 80 - 84 | 10,404 | 367 | 23 | 10,014 | 3.7 | 5.9 | 3.5 |
| 85 - 89 | 5,020 | 146 | 9 | 4,865 | 3.1 | 5.8 | 2.9 |
| 90 + | 2,229 | 54 | 3 | 2,172 | 2.6 | 5.3 | 2.4 |
| Total 15+ | 786,766 | 243,612 | 34,742 | 508,412 | 35.4 | 12.5 | 31.0 |
| Total 10+ | 908,130 | 249,321 | 38,936 | 619,873 | 31.7 | 13.5 | 27.5 |
| Population Age 10 - 17 | 181,372 | 16,790 | 11,203 | 153,379 | 15.4 | 40.0 | 9.3 |
| Population Age 15 - 64 | 706,937 | 234,794 | 34,515 | 437,628 | 38.1 | 12.8 | 33.2 |

Table E-1b: Population 10 years and over by usual activity status, labour force participation rate, unemployment rate and employment to population ratio by sex and age group, Rakhine – urban

| | | Usual a | activity status | | | | |
|---------------------------|---------|----------|-----------------|-----------------------|---|-----------------------|------------------------------------|
| Age | Total | Employed | Unemployed | Economically inactive | Labour force participation rate (%) | Unemployment rate (%) | Employment to population ratio (%) |
| Rakhine Urban | | | | | | | |
| Both sexes | | | | | | | |
| 10 -14 | 37,335 | 1,555 | 926 | 34,854 | 6.6 | 37.3 | 4.2 |
| 15 - 19 | 35,227 | 8,736 | 3,087 | 23,404 | 33.6 | 26.1 | 24.8 |
| 20 - 24 | 30,077 | 14,040 | 3,750 | 12,287 | 59.1 | 21.1 | 46.7 |
| 25 - 29 | 29,114 | 16,633 | 2,303 | 10,178 | 65.0 | 12.2 | 57.1 |
| 30 - 34 | 27,199 | 16,788 | 1,239 | 9,172 | 66.3 | 6.9 | 61.7 |
| 35 - 39 | 24,424 | 15,612 | 699 | 8,113 | 66.8 | 4.3 | 63.9 |
| 40 - 44 | 23,549 | 15,299 | 481 | 7,769 | 67.0 | 3.0 | 65.0 |
| 45 - 49 | 21,841 | 13,886 | 337 | 7,618 | 65.1 | 2.4 | 63.6 |
| 50 - 54 | 19,034 | 11,477 | 227 | 7,330 | 61.5 | 1.9 | 60.3 |
| 55 - 59 | 15,267 | 8,305 | 166 | 6,796 | 55.5 | 2.0 | 54.4 |
| 60 - 64 | 11,816 | 4,362 | 72 | 7,382 | 37.5 | 1.6 | 36.9 |
| 65 - 69 | 8,506 | 2,231 | 29 | 6,246 | 26.6 | 1.3 | 26.2 |
| 70 - 74 | 5,244 | 868 | 10 | 4,366 | 16.7 | 1.1 | 16.6 |
| 75 - 79 | 4,351 | 422 | 16 | 3,913 | 10.1 | 3.7 | 9.7 |
| 80 - 84 | 3,046 | 164 | 5 | 2,877 | 5.5 | 3.0 | 5.4 |
| 85 - 89 | 1,614 | 52 | 1 | 1,561 | 3.3 | 1.9 | 3.2 |
| 90 + | 700 | 33 | 2 | 665 | 5.0 | 5.7 | 4.7 |
| Total 15+ | 261,009 | 128,908 | 12,424 | 119,677 | 54.1 | 8.8 | 49.4 |
| Total 10+ | 298,344 | 130,463 | 13,350 | 154,531 | 48.2 | 9.3 | 43.7 |
| Population Age 10 - 17 | 58,201 | 5,663 | 2,503 | 50,035 | 14.0 | 30.7 | 9.7 |
| Population Age 15 - 64 | 237,548 | 125,138 | 12,361 | 100,049 | 57.9 | 9.0 | 52.7 |

| | | Usual a | ctivity status | | | | |
|---------------------------|---------|----------|----------------|-----------------------|---|-----------------------|------------------------------------|
| Age | Total | Employed | Unemployed | Economically inactive | Labour force participation rate (%) | Unemployment rate (%) | Employment to population ratio (%) |
| Male | | | | | | | |
| 10 -14 | 19,200 | 906 | 541 | 17,753 | 7.5 | 37.4 | 4.7 |
| 15 - 19 | 17,350 | 5,361 | 1,756 | 10,233 | 41.0 | 24.7 | 30.9 |
| 20 - 24 | 14,206 | 8,884 | 1,883 | 3,439 | 75.8 | 17.5 | 62.5 |
| 25 - 29 | 13,491 | 10,328 | 1,228 | 1,935 | 85.7 | 10.6 | 76.6 |
| 30 - 34 | 12,806 | 10,507 | 776 | 1,523 | 88.1 | 6.9 | 82.0 |
| 35 - 39 | 11,418 | 9,692 | 453 | 1,273 | 88.9 | 4.5 | 84.9 |
| 40 - 44 | 10,726 | 9,229 | 362 | 1,135 | 89.4 | 3.8 | 86.0 |
| 45 - 49 | 9,766 | 8,314 | 248 | 1,204 | 87.7 | 2.9 | 85.1 |
| 50 - 54 | 8,445 | 6,980 | 175 | 1,290 | 84.7 | 2.4 | 82.7 |
| 55 - 59 | 6,677 | 5,120 | 126 | 1,431 | 78.6 | 2.4 | 76.7 |
| 60 - 64 | 5,092 | 2,828 | 55 | 2,209 | 56.6 | 1.9 | 55.5 |
| 65 - 69 | 3,570 | 1,454 | 20 | 2,096 | 41.3 | 1.4 | 40.7 |
| 70 - 74 | 2,168 | 596 | 7 | 1,565 | 27.8 | 1.2 | 27.5 |
| 75 - 79 | 1,696 | 284 | 8 | 1,404 | 17.2 | 2.7 | 16.7 |
| 80 - 84 | 1,063 | 102 | 1 | 960 | 9.7 | 1.0 | 9.6 |
| 85 - 89 | 527 | 27 | 1 | 499 | 5.3 | 3.6 | 5.1 |
| 90 + | 203 | 17 | - | 186 | 8.4 | - | 8.4 |
| Total 15+ | 119,204 | 79,723 | 7,099 | 32,382 | 72.8 | 8.2 | 66.9 |
| Total 10+ | 138,404 | 80,629 | 7,640 | 50,135 | 63.8 | 8.7 | 58.3 |
| Population Age 10 - 17 | 29,577 | 3,347 | 1,476 | 24,754 | 16.3 | 30.6 | 11.3 |
| Population Age 15 - 64 | 109,977 | 77,243 | 7,062 | 25,672 | 76.7 | 8.4 | 70.2 |

| | | Usual a | ectivity status | | | | |
|---------------------------|---------|----------|-----------------|-----------------------|---|-----------------------|------------------------------------|
| Age | Total | Employed | Unemployed | Economically inactive | Labour force participation rate (%) | Unemployment rate (%) | Employment to population ratio (%) |
| Female | | | | | | | |
| 10 -14 | 18,135 | 649 | 385 | 17,101 | 5.7 | 37.2 | 3.6 |
| 15 - 19 | 17,877 | 3,375 | 1,331 | 13,171 | 26.3 | 28.3 | 18.9 |
| 20 - 24 | 15,871 | 5,156 | 1,867 | 8,848 | 44.3 | 26.6 | 32.5 |
| 25 - 29 | 15,623 | 6,305 | 1,075 | 8,243 | 47.2 | 14.6 | 40.4 |
| 30 - 34 | 14,393 | 6,281 | 463 | 7,649 | 46.9 | 6.9 | 43.6 |
| 35 - 39 | 13,006 | 5,920 | 246 | 6,840 | 47.4 | 4.0 | 45.5 |
| 40 - 44 | 12,823 | 6,070 | 119 | 6,634 | 48.3 | 1.9 | 47.3 |
| 45 - 49 | 12,075 | 5,572 | 89 | 6,414 | 46.9 | 1.6 | 46.1 |
| 50 - 54 | 10,589 | 4,497 | 52 | 6,040 | 43.0 | 1.1 | 42.5 |
| 55 - 59 | 8,590 | 3,185 | 40 | 5,365 | 37.5 | 1.2 | 37.1 |
| 60 - 64 | 6,724 | 1,534 | 17 | 5,173 | 23.1 | 1.1 | 22.8 |
| 65 - 69 | 4,936 | 777 | 9 | 4,150 | 15.9 | 1.1 | 15.7 |
| 70 - 74 | 3,076 | 272 | 3 | 2,801 | 8.9 | 1.1 | 8.8 |
| 75 - 79 | 2,655 | 138 | 8 | 2,509 | 5.5 | 5.5 | 5.2 |
| 80 - 84 | 1,983 | 62 | 4 | 1,917 | 3.3 | 6.1 | 3.1 |
| 85 - 89 | 1,087 | 25 | - | 1,062 | 2.3 | - | 2.3 |
| 90 + | 497 | 16 | 2 | 479 | 3.6 | 11.1 | 3.2 |
| Total 15+ | 141,805 | 49,185 | 5,325 | 87,295 | 38.4 | 9.8 | 34.7 |
| Total 10+ | 159,940 | 49,834 | 5,710 | 104,396 | 34.7 | 10.3 | 31.2 |
| Population Age 10 - 17 | 28,624 | 2,316 | 1,027 | 25,281 | 11.7 | 30.7 | 8.1 |
| Population Age 15 - 64 | 127,571 | 47,895 | 5,299 | 74,377 | 41.7 | 10.0 | 37.5 |

Table E-1c: Population 10 years and over by usual activity status, labour force participation rate, unemployment rate and employment to population ratio by sex and age group, Rakhine – rural

| | | Usual | activity status | | | | |
|---------------------------|-----------|----------|-----------------|-----------------------|-------------------------------------|-----------------------|------------------------------------|
| Age | Total | Employed | Unemployed | Economically inactive | Labour force participation rate (%) | Unemployment rate (%) | Employment to population ratio (%) |
| Rakhine Rural | | | | | | | |
| Both sexes | | | | | | | |
| 10 -14 | 208,183 | 11,293 | 8,076 | 188,814 | 9.3 | 41.7 | 5.4 |
| 15 - 19 | 160,264 | 47,834 | 25,442 | 86,988 | 45.7 | 34.7 | 29.8 |
| 20 - 24 | 130,185 | 60,822 | 17,126 | 52,237 | 59.9 | 22.0 | 46.7 |
| 25 - 29 | 131,781 | 70,883 | 9,784 | 51,114 | 61.2 | 12.1 | 53.8 |
| 30 - 34 | 121,450 | 70,362 | 5,284 | 45,804 | 62.3 | 7.0 | 57.9 |
| 35 - 39 | 110,442 | 67,183 | 3,191 | 40,068 | 63.7 | 4.5 | 60.8 |
| 40 - 44 | 104,065 | 63,463 | 2,237 | 38,365 | 63.1 | 3.4 | 61.0 |
| 45 - 49 | 96,825 | 59,696 | 1,750 | 35,379 | 63.5 | 2.8 | 61.7 |
| 50 - 54 | 88,262 | 53,512 | 1,392 | 33,358 | 62.2 | 2.5 | 60.6 |
| 55 - 59 | 69,953 | 41,014 | 924 | 28,015 | 60.0 | 2.2 | 58.6 |
| 60 - 64 | 54,786 | 27,188 | 533 | 27,065 | 50.6 | 1.9 | 49.6 |
| 65 - 69 | 41,699 | 16,693 | 348 | 24,658 | 40.9 | 2.0 | 40.0 |
| 70 - 74 | 29,273 | 7,393 | 133 | 21,747 | 25.7 | 1.8 | 25.3 |
| 75 - 79 | 22,238 | 3,671 | 74 | 18,493 | 16.8 | 2.0 | 16.5 |
| 80 - 84 | 14,323 | 1,218 | 34 | 13,071 | 8.7 | 2.7 | 8.5 |
| 85 - 89 | 6,314 | 380 | 17 | 5,917 | 6.3 | 4.3 | 6.0 |
| 90 + | 2,605 | 101 | 3 | 2,501 | 4.0 | 2.9 | 3.9 |
| Total 15+ | 1,184,465 | 591,413 | 68,272 | 524,780 | 55.7 | 10.3 | 49.9 |
| Total 10+ | 1,392,648 | 602,706 | 76,348 | 713,594 | 48.8 | 11.2 | 43.3 |
| Population Age 10 - 17 | 304,399 | 34,605 | 22,362 | 247,432 | 18.7 | 39.3 | 11.4 |
| Population Age 15 - 64 | 1,068,013 | 561,957 | 67,663 | 438,393 | 59.0 | 10.7 | 52.6 |

| | | Usual | activity status | | | | |
|---------------------------|---------|----------|-----------------|-----------------------|-------------------------------------|-----------------------|------------------------------------|
| Age | Total | Employed | Unemployed | Economically inactive | Labour force participation rate (%) | Unemployment rate (%) | Employment to population ratio (%) |
| Male | | | | | | | |
| 10 -14 | 104,954 | 6,233 | 4,267 | 94,454 | 10.0 | 40.6 | 5.9 |
| 15 - 19 | 76,478 | 29,128 | 14,132 | 33,218 | 56.6 | 32.7 | 38.1 |
| 20 - 24 | 56,393 | 38,090 | 9,463 | 8,840 | 84.3 | 19.9 | 67.5 |
| 25 - 29 | 58,016 | 46,857 | 5,491 | 5,668 | 90.2 | 10.5 | 80.8 |
| 30 - 34 | 54,846 | 47,289 | 3,017 | 4,540 | 91.7 | 6.0 | 86.2 |
| 35 - 39 | 51,058 | 45,286 | 1,959 | 3,813 | 92.5 | 4.1 | 88.7 |
| 40 - 44 | 47,155 | 42,401 | 1,383 | 3,371 | 92.9 | 3.2 | 89.9 |
| 45 - 49 | 45,251 | 40,934 | 1,115 | 3,202 | 92.9 | 2.7 | 90.5 |
| 50 - 54 | 41,155 | 36,849 | 908 | 3,398 | 91.7 | 2.4 | 89.5 |
| 55 - 59 | 32,978 | 28,808 | 601 | 3,569 | 89.2 | 2.0 | 87.4 |
| 60 - 64 | 25,317 | 19,416 | 378 | 5,523 | 78.2 | 1.9 | 76.7 |
| 65 - 69 | 18,882 | 12,289 | 240 | 6,353 | 66.4 | 1.9 | 65.1 |
| 70 - 74 | 12,923 | 5,568 | 96 | 7,259 | 43.8 | 1.7 | 43.1 |
| 75 - 79 | 9,896 | 2,836 | 47 | 7,013 | 29.1 | 1.6 | 28.7 |
| 80 - 84 | 5,902 | 913 | 15 | 4,974 | 15.7 | 1.6 | 15.5 |
| 85 - 89 | 2,381 | 259 | 8 | 2,114 | 11.2 | 3.0 | 10.9 |
| 90 + | 873 | 63 | 2 | 808 | 7.4 | 3.1 | 7.2 |
| Total 15+ | 539,504 | 396,986 | 38,855 | 103,663 | 80.8 | 8.9 | 73.6 |
| Total 10+ | 644,458 | 403,219 | 43,122 | 198,117 | 69.3 | 9.7 | 62.6 |
| Population Age 10 - 17 | 151,651 | 20,131 | 12,186 | 119,334 | 21.3 | 37.7 | 13.3 |
| Population Age 15 - 64 | 488,647 | 375,058 | 38,447 | 75,142 | 84.6 | 9.3 | 76.8 |

| | | Usual | activity status | | | | |
|---------------------------|---------|----------|-----------------|-----------------------|-------------------------------------|-----------------------|------------------------------------|
| Age | Total | Employed | Unemployed | Economically inactive | Labour force participation rate (%) | Unemployment rate (%) | Employment to population ratio (%) |
| Female | | | | | | | |
| 10 -14 | 103,229 | 5,060 | 3,809 | 94,360 | 8.6 | 42.9 | 4.9 |
| 15 - 19 | 83,786 | 18,706 | 11,310 | 53,770 | 35.8 | 37.7 | 22.3 |
| 20 - 24 | 73,792 | 22,732 | 7,663 | 43,397 | 41.2 | 25.2 | 30.8 |
| 25 - 29 | 73,765 | 24,026 | 4,293 | 45,446 | 38.4 | 15.2 | 32.6 |
| 30 - 34 | 66,604 | 23,073 | 2,267 | 41,264 | 38.0 | 8.9 | 34.6 |
| 35 - 39 | 59,384 | 21,897 | 1,232 | 36,255 | 38.9 | 5.3 | 36.9 |
| 40 - 44 | 56,910 | 21,062 | 854 | 34,994 | 38.5 | 3.9 | 37.0 |
| 45 - 49 | 51,574 | 18,762 | 635 | 32,177 | 37.6 | 3.3 | 36.4 |
| 50 - 54 | 47,107 | 16,663 | 484 | 29,960 | 36.4 | 2.8 | 35.4 |
| 55 - 59 | 36,975 | 12,206 | 323 | 24,446 | 33.9 | 2.6 | 33.0 |
| 60 - 64 | 29,469 | 7,772 | 155 | 21,542 | 26.9 | 2.0 | 26.4 |
| 65 - 69 | 22,817 | 4,404 | 108 | 18,305 | 19.8 | 2.4 | 19.3 |
| 70 - 74 | 16,350 | 1,825 | 37 | 14,488 | 11.4 | 2.0 | 11.2 |
| 75 - 79 | 12,342 | 835 | 27 | 11,480 | 7.0 | 3.1 | 6.8 |
| 80 - 84 | 8,421 | 305 | 19 | 8,097 | 3.8 | 5.9 | 3.6 |
| 85 - 89 | 3,933 | 121 | 9 | 3,803 | 3.3 | 6.9 | 3.1 |
| 90 + | 1,732 | 38 | 1 | 1,693 | 2.3 | 2.6 | 2.2 |
| Total 15+ | 644,961 | 194,427 | 29,417 | 421,117 | 34.7 | 13.1 | 30.1 |
| Total 10+ | 748,190 | 199,487 | 33,226 | 515,477 | 31.1 | 14.3 | 26.7 |
| Population Age 10 - 17 | 152,748 | 14,474 | 10,176 | 128,098 | 16.1 | 41.3 | 9.5 |
| Population Age 15 - 64 | 579,366 | 186,899 | 29,216 | 363,251 | 37.3 | 13.5 | 32.3 |

Table E-2: Population 10 years and over by usual activity status and sex

| | | | | | | Usual a | ctivity st | atus | | | | | |
|------------|-----------|--------------------------|-----------------------|----------|-----------------------|-------------------------|-------------|----------------------|----------------------|---------------------|-----------------------------------|---------------|--------|
| | Total | Employee (government) | Employee (private) | Employer | Own account worker | Unpaid family worker | Sought work | Did not seek work | Full time student | Household worker | Pensioner, retired, elderly | III, disabled | Other |
| RAKHINE | 1,690,992 | 59,276 | 167,683 | 46,458 | 332,503 | 127,249 | 89,698 | 16,951 | 257,454 | 391,025 | 99,459 | 11,319 | 91,917 |
| Male | 782,862 | 38,676 | 124,873 | 37,201 | 237,334 | 45,764 | 50,762 | 8,797 | 131,598 | 11,217 | 37,171 | 5,370 | 54,099 |
| Female | 908,130 | 20,600 | 42,810 | 9,257 | 95,169 | 81,485 | 38,936 | 8,154 | 125,856 | 379,808 | 62,288 | 5,949 | 37,818 |
| SITTWAY | 431,880 | 17,528 | 39,923 | 13,023 | 62,159 | 24,936 | 28,553 | 5,409 | 71,992 | 111,390 | 24,161 | 2,707 | 30,099 |
| Male | 195,883 | 10,807 | 30,297 | 10,654 | 44,825 | 10,406 | 16,188 | 2,983 | 37,423 | 3,769 | 9,117 | 1,281 | 18,133 |
| Female | 235,997 | 6,721 | 9,626 | 2,369 | 17,334 | 14,530 | 12,365 | 2,426 | 34,569 | 107,621 | 15,044 | 1,426 | 11,966 |
| Sittway | 124,375 | 11,367 | 16,227 | 2,628 | 18,734 | 3,559 | 6,340 | 1,419 | 21,406 | 27,861 | 7,451 | 691 | 6,692 |
| Male | 58,375 | 7,190 | 11,486 | 1,838 | 11,827 | 1,696 | 3,570 | 854 | 10,904 | 839 | 3,179 | 368 | 4,624 |
| Female | 66,000 | 4,177 | 4,741 | 790 | 6,907 | 1,863 | 2,770 | 565 | 10,502 | 27,022 | 4,272 | 323 | 2,068 |
| Ponnagyun | 103,376 | 1,928 | 4,502 | 2,271 | 16,997 | 5,879 | 7,804 | 1,081 | 17,075 | 29,521 | 5,789 | 576 | 9,953 |
| Male | 46,570 | 1,104 | 3,709 | 2,017 | 13,317 | 2,807 | 4,641 | 571 | 8,901 | 1,108 | 2,142 | 281 | 5,972 |
| Female | 56,806 | 824 | 793 | 254 | 3,680 | 3,072 | 3,163 | 510 | 8,174 | 28,413 | 3,647 | 295 | 3,981 |
| Pauktaw | 115,547 | 1,706 | 14,067 | 4,583 | 15,897 | 7,624 | 8,296 | 1,631 | 17,427 | 31,970 | 5,399 | 640 | 6,307 |
| Male | 52,798 | 898 | 11,427 | 4,048 | 12,018 | 2,869 | 4,500 | 902 | 9,148 | 1,128 | 1,902 | 301 | 3,657 |
| Female | 62,749 | 808 | 2,640 | 535 | 3,879 | 4,755 | 3,796 | 729 | 8,279 | 30,842 | 3,497 | 339 | 2,650 |
| Yathedaung | 88,582 | 2,527 | 5,127 | 3,541 | 10,531 | 7,874 | 6,113 | 1,278 | 16,084 | 22,038 | 5,522 | 800 | 7,147 |
| Male | 38,140 | 1,615 | 3,675 | 2,751 | 7,663 | 3,034 | 3,477 | 656 | 8,470 | 694 | 1,894 | 331 | 3,880 |
| Female | 50,442 | 912 | 1,452 | 790 | 2,868 | 4,840 | 2,636 | 622 | 7,614 | 21,344 | 3,628 | 469 | 3,267 |

| | | | | | | Usual a | ctivity st | atus | | | | | |
|----------|---------|--------------------------|-----------------------|----------|-----------------------|-------------------------|-------------|----------------------|----------------------|---------------------|-----------------------------------|---------------|--------|
| | Total | Employee (government) | Employee (private) | Employer | Own account worker | Unpaid family worker | Sought work | Did not seek work | Full time student | Household worker | Pensioner, retired, elderly | III, disabled | Other |
| MYAUK U | 529,977 | 12,020 | 58,794 | 21,163 | 89,724 | 46,294 | 34,335 | 5,497 | 83,511 | 120,015 | 26,919 | 3,521 | 28,184 |
| Male | 239,512 | 7,904 | 42,745 | 17,419 | 62,899 | 13,726 | 18,527 | 2,765 | 42,839 | 3,521 | 9,428 | 1,638 | 16,101 |
| Female | 290,465 | 4,116 | 16,049 | 3,744 | 26,825 | 32,568 | 15,808 | 2,732 | 40,672 | 116,494 | 17,491 | 1,883 | 12,083 |
| Myauk U | 151,799 | 3,139 | 24,654 | 7,309 | 21,675 | 10,333 | 9,848 | 1,604 | 22,531 | 37,807 | 8,038 | 1,118 | 3,743 |
| Male | 68,325 | 2,044 | 18,037 | 6,144 | 13,741 | 3,550 | 5,485 | 802 | 11,848 | 807 | 2,800 | 530 | 2,537 |
| Female | 83,474 | 1,095 | 6,617 | 1,165 | 7,934 | 6,783 | 4,363 | 802 | 10,683 | 37,000 | 5,238 | 588 | 1,206 |
| Kyauktaw | 138,340 | 3,923 | 11,570 | 5,592 | 23,312 | 15,400 | 6,445 | 1,201 | 23,432 | 30,850 | 7,666 | 801 | 8,148 |
| Male | 60,468 | 2,578 | 7,961 | 4,407 | 16,316 | 4,769 | 3,465 | 630 | 11,905 | 928 | 2,675 | 354 | 4,480 |
| Female | 77,872 | 1,345 | 3,609 | 1,185 | 6,996 | 10,631 | 2,980 | 571 | 11,527 | 29,922 | 4,991 | 447 | 3,668 |
| Minbya | 133,596 | 3,383 | 14,496 | 4,946 | 18,546 | 10,795 | 12,420 | 1,564 | 19,965 | 29,013 | 6,232 | 926 | 11,310 |
| Male | 61,006 | 2,412 | 10,809 | 4,087 | 13,629 | 2,957 | 6,335 | 707 | 10,230 | 1,064 | 2,173 | 421 | 6,182 |
| Female | 72,590 | 971 | 3,687 | 859 | 4,917 | 7,838 | 6,085 | 857 | 9,735 | 27,949 | 4,059 | 505 | 5,128 |
| Myebon | 106,242 | 1,575 | 8,074 | 3,316 | 26,191 | 9,766 | 5,622 | 1,128 | 17,583 | 22,345 | 4,983 | 676 | 4,983 |
| Male | 49,713 | 870 | 5,938 | 2,781 | 19,213 | 2,450 | 3,242 | 626 | 8,856 | 722 | 1,780 | 333 | 2,902 |
| Female | 56,529 | 705 | 2,136 | 535 | 6,978 | 7,316 | 2,380 | 502 | 8,727 | 21,623 | 3,203 | 343 | 2,081 |
| MAUNGTAW | 74,899 | 8,672 | 4,103 | 1,812 | 14,346 | 8,005 | 3,115 | 654 | 11,207 | 15,946 | 2,388 | 340 | 4,311 |
| Male | 37,916 | 6,957 | 3,269 | 1,392 | 10,804 | 3,011 | 1,829 | 342 | 6,100 | 582 | 900 | 150 | 2,580 |
| Female | 36,983 | 1,715 | 834 | 420 | 3,542 | 4,994 | 1,286 | 312 | 5,107 | 15,364 | 1,488 | 190 | 1,731 |
| Maungtaw | 30,102 | 4,004 | 2,047 | 754 | 5,898 | 2,994 | 1,286 | 227 | 4,181 | 5,909 | 951 | 117 | 1,734 |
| Male | 15,609 | 3,041 | 1,634 | 573 | 4,321 | 1,147 | 842 | 154 | 2,235 | 274 | 393 | 53 | 942 |
| Female | 14,493 | 963 | 413 | 181 | 1,577 | 1,847 | 444 | 73 | 1,946 | 5,635 | 558 | 64 | 792 |

| | Usual activity status | | | | | | | | | | | | |
|------------------------|-----------------------|--------------------------|-----------------------|----------|-----------------------|-------------------------|-------------|----------------------|----------------------|---------------------|-----------------------------------|---------------|--------|
| | Total | Employee (government) | Employee (private) | Employer | Own account worker | Unpaid family worker | Sought work | Did not seek work | Full time student | Household worker | Pensioner, retired, elderly | III, disabled | Other |
| Buthidaung | 42,894 | 4,513 | 1,986 | 1,030 | 7,993 | 4,749 | 1,762 | 422 | 6,720 | 9,546 | 1,402 | 215 | 2,556 |
| Male | 21,315 | 3,801 | 1,574 | 795 | 6,092 | 1,732 | 947 | 185 | 3,674 | 298 | 497 | 94 | 1,626 |
| Female | 21,579 | 712 | 412 | 235 | 1,901 | 3,017 | 815 | 237 | 3,046 | 9,248 | 905 | 121 | 930 |
| Taungpyoletwe(Sub-TSP) | 1,903 | 155 | 70 | 28 | 455 | 262 | 67 | 5 | 306 | 491 | 35 | 8 | 21 |
| Male | 992 | 115 | 61 | 24 | 391 | 132 | 40 | 3 | 191 | 10 | 10 | 3 | 12 |
| Female | 911 | 40 | 9 | 4 | 64 | 130 | 27 | 2 | 115 | 481 | 25 | 5 | 9 |
| KYAUKPYU | 355,795 | 11,748 | 26,377 | 5,786 | 93,027 | 28,031 | 14,552 | 2,708 | 51,926 | 77,830 | 24,083 | 2,558 | 17,169 |
| Male | 164,644 | 7,409 | 19,067 | 4,193 | 65,721 | 10,538 | 8,512 | 1,549 | 26,085 | 1,988 | 8,873 | 1,175 | 9,534 |
| Female | 191,151 | 4,339 | 7,310 | 1,593 | 27,306 | 17,493 | 6,040 | 1,159 | 25,841 | 75,842 | 15,210 | 1,383 | 7,635 |
| Kyaukpyu | 133,678 | 4,871 | 13,513 | 2,259 | 34,455 | 8,213 | 5,904 | 1,234 | 20,577 | 28,091 | 8,773 | 928 | 4,860 |
| Male | 62,661 | 3,065 | 9,662 | 1,677 | 23,781 | 2,682 | 3,384 | 669 | 10,589 | 687 | 3,164 | 414 | 2,887 |
| Female | 71,017 | 1,806 | 3,851 | 582 | 10,674 | 5,531 | 2,520 | 565 | 9,988 | 27,404 | 5,609 | 514 | 1,973 |
| Mannaung | 48,851 | 1,341 | 1,721 | 898 | 11,665 | 4,498 | 1,416 | 173 | 5,573 | 12,635 | 4,449 | 402 | 4,080 |
| Male | 20,864 | 620 | 1,435 | 687 | 8,885 | 1,542 | 753 | 115 | 2,554 | 304 | 1,712 | 191 | 2,066 |
| Female | 27,987 | 721 | 286 | 211 | 2,780 | 2,956 | 663 | 58 | 3,019 | 12,331 | 2,737 | 211 | 2,014 |
| Yanbye | 80,114 | 1,824 | 4,513 | 1,805 | 19,905 | 9,367 | 3,419 | 628 | 12,153 | 16,048 | 6,522 | 694 | 3,236 |
| Male | 35,750 | 880 | 3,190 | 1,244 | 13,625 | 3,636 | 1,927 | 381 | 5,936 | 412 | 2,373 | 319 | 1,827 |
| Female | 44,364 | 944 | 1,323 | 561 | 6,280 | 5,731 | 1,492 | 247 | 6,217 | 15,636 | 4,149 | 375 | 1,409 |
| An | 93,152 | 3,712 | 6,630 | 824 | 27,002 | 5,953 | 3,813 | 673 | 13,623 | 21,056 | 4,339 | 534 | 4,993 |
| Male | 45,369 | 2,844 | 4,780 | 585 | 19,430 | 2,678 | 2,448 | 384 | 7,006 | 585 | 1,624 | 251 | 2,754 |
| Female | 47,783 | 868 | 1,850 | 239 | 7,572 | 3,275 | 1,365 | 289 | 6,617 | 20,471 | 2,715 | 283 | 2,239 |

| | | | | | | Usual a | ctivity st | atus | | | | | |
|--------------------|---------|--------------------------|-----------------------|----------|-----------------------|-------------------------|-------------|----------------------|----------------------|---------------------|-----------------------------------|---------------|--------|
| | Total | Employee (government) | Employee (private) | Employer | Own account worker | Unpaid family worker | Sought work | Did not seek work | Full time student | Household worker | Pensioner, retired, elderly | III, disabled | Other |
| THANDWE | 298,441 | 9,308 | 38,486 | 4,674 | 73,247 | 19,983 | 9,143 | 2,683 | 38,818 | 65,844 | 21,908 | 2,193 | 12,154 |
| Male | 144,907 | 5,599 | 29,495 | 3,543 | 53,085 | 8,083 | 5,706 | 1,158 | 19,151 | 1,357 | 8,853 | 1,126 | 7,751 |
| Female | 153,534 | 3,709 | 8,991 | 1,131 | 20,162 | 11,900 | 3,437 | 1,525 | 19,667 | 64,487 | 13,055 | 1,067 | 4,403 |
| Thandwe | 113,523 | 4,167 | 19,528 | 1,729 | 24,992 | 6,408 | 2,939 | 606 | 13,377 | 26,235 | 9,181 | 817 | 3,544 |
| Male | 55,019 | 2,427 | 14,478 | 1,260 | 18,257 | 2,635 | 1,855 | 397 | 6,585 | 544 | 3,710 | 426 | 2,445 |
| Female | 58,504 | 1,740 | 5,050 | 469 | 6,735 | 3,773 | 1,084 | 209 | 6,792 | 25,691 | 5,471 | 391 | 1,099 |
| Taungup | 93,903 | 3,069 | 8,618 | 1,033 | 25,150 | 7,676 | 3,244 | 1,738 | 13,762 | 18,234 | 6,416 | 696 | 4,267 |
| Male | 45,280 | 1,934 | 6,628 | 806 | 17,944 | 2,774 | 1,975 | 551 | 6,712 | 449 | 2,670 | 357 | 2,480 |
| Female | 48,623 | 1,135 | 1,990 | 227 | 7,206 | 4,902 | 1,269 | 1,187 | 7,050 | 17,785 | 3,746 | 339 | 1,787 |
| Gwa | 35,836 | 1,175 | 5,456 | 808 | 8,084 | 1,785 | 772 | 78 | 4,199 | 8,826 | 2,190 | 290 | 2,173 |
| Male | 17,837 | 757 | 4,445 | 604 | 6,028 | 815 | 467 | 43 | 2,070 | 114 | 949 | 154 | 1,391 |
| Female | 17,999 | 418 | 1,011 | 204 | 2,056 | 970 | 305 | 35 | 2,129 | 8,712 | 1,241 | 136 | 782 |
| Maei(Sub-Tsp) | 34,866 | 408 | 1,692 | 400 | 11,195 | 2,311 | 1,470 | 213 | 5,167 | 7,992 | 2,182 | 202 | 1,634 |
| Male | 16,951 | 235 | 1,328 | 295 | 7,970 | 1,193 | 967 | 133 | 2,669 | 188 | 819 | 97 | 1,057 |
| Female | 17,915 | 173 | 364 | 105 | 3,225 | 1,118 | 503 | 80 | 2,498 | 7,804 | 1,363 | 105 | 577 |
| Kyeintali(Sub-Tsp) | 20,313 | 489 | 3,192 | 704 | 3,826 | 1,803 | 718 | 48 | 2,313 | 4,557 | 1,939 | 188 | 536 |
| Male | 9,820 | 246 | 2,616 | 578 | 2,886 | 666 | 442 | 34 | 1,115 | 62 | 705 | 92 | 378 |
| Female | 10,493 | 243 | 576 | 126 | 940 | 1,137 | 276 | 14 | 1,198 | 4,495 | 1,234 | 96 | 158 |



Series F: Births and Childhood Deaths

Table F-1: Women in conventional households aged 15 - 54 by children ever born to ever-married women and children dead, by age of mother

| Five-year age groups | Women | Women ever-married | Number of children ever born | Number of children dead |
|----------------------|---------|--------------------|------------------------------|----------------------------|
| RAKHINE | 616,430 | 445,298 | 1,231,533 | 156,480 |
| 15 - 19 | 99,586 | 15,339 | 5,079 | 297 |
| 20 - 24 | 87,942 | 50,348 | 43,883 | 2,622 |
| 25 - 29 | 88,015 | 70,018 | 109,988 | 7,649 |
| 30 - 34 | 80,029 | 69,955 | 164,009 | 13,592 |
| 35 - 39 | 71,562 | 64,551 | 199,060 | 20,383 |
| 40 - 44 | 69,041 | 63,388 | 235,450 | 30,486 |
| 45 - 49 | 63,033 | 58,463 | 239,737 | 38,013 |
| 50 - 54 | 57,222 | 53,236 | 234,327 | 43,438 |
| SITTWAY | 162,906 | 111,322 | 325,496 | 34,716 |
| 15 - 19 | 28,498 | 3,443 | 941 | 42 |
| 20 - 24 | 24,675 | 12,551 | 10,220 | 488 |
| 25 - 29 | 23,901 | 18,147 | 27,441 | 1,458 |
| 30 - 34 | 21,306 | 18,177 | 43,267 | 2,831 |
| 35 - 39 | 17,300 | 15,456 | 50,221 | 4,196 |
| 40 - 44 | 17,663 | 16,157 | 65,567 | 7,108 |
| 45 - 49 | 15,744 | 14,542 | 65,173 | 8,713 |
| 50 - 54 | 13,819 | 12,849 | 62,666 | 9,880 |

| Five-year age groups | Women | Women ever-married | Number of children ever born | Number of children dead |
|----------------------|---------|--------------------|------------------------------|-------------------------|
| MYAUK U | 200,849 | 146,916 | 433,008 | 66,929 |
| 15 - 19 | 34,867 | 5,326 | 1,673 | 104 |
| 20 - 24 | 30,205 | 18,210 | 15,369 | 1,003 |
| 25 - 29 | 29,824 | 24,477 | 39,245 | 3,180 |
| 30 - 34 | 25,674 | 23,050 | 56,945 | 5,574 |
| 35 - 39 | 22,026 | 20,399 | 68,144 | 8,380 |
| 40 - 44 | 20,787 | 19,676 | 80,718 | 12,747 |
| 45 - 49 | 19,506 | 18,583 | 85,413 | 16,512 |
| 50 - 54 | 17,960 | 17,195 | 85,501 | 19,429 |
| MAUNGTAW | 26,466 | 18,798 | 57,327 | 6,521 |
| 15 - 19 | 4,722 | 684 | 331 | 22 |
| 20 - 24 | 4,171 | 2,461 | 2,714 | 170 |
| 25 - 29 | 4,235 | 3,431 | 6,426 | 421 |
| 30 - 34 | 3,395 | 2,965 | 8,187 | 623 |
| 35 - 39 | 3,020 | 2,749 | 10,133 | 992 |
| 40 - 44 | 2,621 | 2,449 | 10,345 | 1,223 |
| 45 - 49 | 2,307 | 2,182 | 10,102 | 1,419 |
| 50 - 54 | 1,995 | 1,877 | 9,089 | 1,651 |

| Five-year age groups | Women | Women ever-married | Number of children ever born | Number of children dead |
|----------------------|---------|--------------------|------------------------------|-------------------------|
| KYAUKPYU | 124,505 | 92,050 | 241,227 | 30,103 |
| 15 - 19 | 17,344 | 2,827 | 1,071 | 53 |
| 20 - 24 | 15,678 | 9,213 | 8,663 | 576 |
| 25 - 29 | 16,483 | 13,059 | 21,062 | 1,593 |
| 30 - 34 | 16,190 | 14,038 | 31,624 | 2,729 |
| 35 - 39 | 16,094 | 14,264 | 40,696 | 4,216 |
| 40 - 44 | 15,490 | 13,867 | 46,103 | 5,938 |
| 45 - 49 | 14,065 | 12,814 | 46,330 | 7,146 |
| 50 - 54 | 13,161 | 11,968 | 45,678 | 7,852 |
| THANDWE | 101,704 | 76,212 | 174,475 | 18,211 |
| 15 - 19 | 14,155 | 3,059 | 1,063 | 76 |
| 20 - 24 | 13,213 | 7,913 | 6,917 | 385 |
| 25 - 29 | 13,572 | 10,904 | 15,814 | 997 |
| 30 - 34 | 13,464 | 11,725 | 23,986 | 1,835 |
| 35 - 39 | 13,122 | 11,683 | 29,866 | 2,599 |
| 40 - 44 | 12,480 | 11,239 | 32,717 | 3,470 |
| 45 - 49 | 11,411 | 10,342 | 32,719 | 4,223 |
| 50 - 54 | 10,287 | 9,347 | 31,393 | 4,626 |

Table F-2: Women in conventional households aged 15 - 49 by number of live births in the last 12 months for ever-married women and number of those newly borns who have died, by age of mother

| Five-year age groups | Women | Women ever-married | Live births last 12 months | Number of newly borns died | Age-specific fertility rate |
|----------------------|---------|--------------------|----------------------------|----------------------------|-----------------------------|
| RAKHINE | 559,208 | 392,062 | 36,918 | 2,043 | 66 |
| 15 - 19 | 99,586 | 15,339 | 2,205 | 145 | 22 |
| 20 - 24 | 87,942 | 50,348 | 8,881 | 541 | 101 |
| 25 - 29 | 88,015 | 70,018 | 10,103 | 482 | 115 |
| 30 - 34 | 80,029 | 69,955 | 7,957 | 380 | 99 |
| 35 - 39 | 71,562 | 64,551 | 5,016 | 288 | 70 |
| 40 - 44 | 69,041 | 63,388 | 2,218 | 157 | 32 |
| 45 - 49 | 63,033 | 58,463 | 538 | 50 | 9 |
| Total fertility rate | | | | | 2.24 |
| SITTWAY | 149,087 | 98,473 | 8,762 | 459 | 59 |
| 15 - 19 | 28,498 | 3,443 | 432 | 20 | 15 |
| 20 - 24 | 24,675 | 12,551 | 2,094 | 121 | 85 |
| 25 - 29 | 23,901 | 18,147 | 2,499 | 129 | 105 |
| 30 - 34 | 21,306 | 18,177 | 1,947 | 83 | 91 |
| 35 - 39 | 17,300 | 15,456 | 1,126 | 55 | 65 |
| 40 - 44 | 17,663 | 16,157 | 524 | 39 | 30 |
| 45 - 49 | 15,744 | 14,542 | 140 | 12 | 9 |
| Total fertility rate | | | | | 2.00 |
| MYAUK U | 182,889 | 129,721 | 12,416 | 791 | 68 |
| 15 - 19 | 34,867 | 5,326 | 748 | 48 | 21 |
| 20 - 24 | 30,205 | 18,210 | 3,060 | 214 | 101 |
| 25 - 29 | 29,824 | 24,477 | 3,542 | 175 | 119 |
| 30 - 34 | 25,674 | 23,050 | 2,562 | 161 | 100 |
| 35 - 39 | 22,026 | 20,399 | 1,601 | 115 | 73 |
| 40 - 44 | 20,787 | 19,676 | 721 | 53 | 35 |
| 45 - 49 | 19,506 | 18,583 | 182 | 25 | 9 |
| Total fertility rate | | | | | 2.29 |

| Five-year age groups | Women | Women ever-married | Live births last 12 months | Number of newly borns died | Age-specific fertility rate |
|----------------------|---------|--------------------|----------------------------|----------------------------|-----------------------------|
| MAUNGTAW | 24,471 | 16,921 | 2,138 | 176 | 87 |
| 15 - 19 | 4,722 | 684 | 127 | 16 | 27 |
| 20 - 24 | 4,171 | 2,461 | 552 | 46 | 132 |
| 25 - 29 | 4,235 | 3,431 | 639 | 45 | 151 |
| 30 - 34 | 3,395 | 2,965 | 407 | 31 | 120 |
| 35 - 39 | 3,020 | 2,749 | 266 | 20 | 88 |
| 40 - 44 | 2,621 | 2,449 | 107 | 15 | 41 |
| 45 - 49 | 2,307 | 2,182 | 40 | 3 | 17 |
| Total fertility rate | | | | | 2.88 |
| KYAUKPYU | 111,344 | 80,082 | 7,776 | 359 | 70 |
| 15 - 19 | 17,344 | 2,827 | 445 | 29 | 26 |
| 20 - 24 | 15,678 | 9,213 | 1,756 | 93 | 112 |
| 25 - 29 | 16,483 | 13,059 | 1,942 | 77 | 118 |
| 30 - 34 | 16,190 | 14,038 | 1,776 | 62 | 110 |
| 35 - 39 | 16,094 | 14,264 | 1,214 | 54 | 75 |
| 40 - 44 | 15,490 | 13,867 | 524 | 37 | 34 |
| 45 - 49 | 14,065 | 12,814 | 119 | 7 | 8 |
| Total fertility rate | | | | | 2.41 |
| THANDWE | 91,417 | 66,865 | 5,826 | 258 | 64 |
| 15 - 19 | 14,155 | 3,059 | 453 | 32 | 32 |
| 20 - 24 | 13,213 | 7,913 | 1,419 | 67 | 107 |
| 25 - 29 | 13,572 | 10,904 | 1,481 | 56 | 109 |
| 30 - 34 | 13,464 | 11,725 | 1,265 | 43 | 94 |
| 35 - 39 | 13,122 | 11,683 | 809 | 44 | 62 |
| 40 - 44 | 12,480 | 11,239 | 342 | 13 | 27 |
| 45 - 49 | 11,411 | 10,342 | 57 | 3 | 5 |
| Total fertility rate | | | | | 2.18 |



Series G: Identity Cards

Table G-1: Population 10 years and over by type of identity card and age group

| | | | | | Type of Ident | tity Card | | | | |
|-------------------------|-----------|---------------------------------|-------------------------------|---------------------------------|----------------------------------|-------------------|-----------------------------------|---------------------------------|---------------------|---------|
| Five-year age groups | Total | Citizenship Scrutiny Card | Associate Scrutiny Card | Naturalised Scrutiny Card | National Registration Card | Religious Card | Temporary Registration Card | Foreign Registration Card | Foreign Passport | None |
| RAKHINE | 1,690,992 | 1,018,963 | 576 | 4,500 | 9,895 | 7,543 | 10,351 | 170 | 1,968 | 637,026 |
| 10 -14 | 245,518 | 24,655 | 19 | 143 | 50 | 606 | 622 | 11 | 273 | 219,139 |
| 15 - 19 | 195,491 | 73,763 | 40 | 196 | 72 | 679 | 1,149 | 16 | 130 | 119,446 |
| 20 - 24 | 160,262 | 108,545 | 64 | 506 | 199 | 571 | 1,366 | 31 | 146 | 48,834 |
| 25 - 29 | 160,895 | 115,831 | 79 | 645 | 237 | 589 | 1,459 | 33 | 284 | 41,738 |
| 30 - 34 | 148,649 | 109,297 | 51 | 546 | 281 | 566 | 1,288 | 27 | 196 | 36,397 |
| 35 - 39 | 134,866 | 99,358 | 58 | 458 | 343 | 579 | 1,117 | 14 | 190 | 32,749 |
| 40 - 44 | 127,614 | 98,663 | 46 | 388 | 633 | 423 | 828 | 5 | 204 | 26,424 |
| 45 - 49 | 118,666 | 93,484 | 44 | 329 | 1,011 | 446 | 643 | 5 | 155 | 22,549 |
| 50 - 54 | 107,296 | 84,890 | 39 | 311 | 1,059 | 457 | 534 | 4 | 104 | 19,898 |
| 55 - 59 | 85,220 | 66,715 | 21 | 251 | 1,026 | 458 | 397 | 6 | 84 | 16,262 |
| 60 - 64 | 66,602 | 50,256 | 25 | 207 | 945 | 496 | 319 | 8 | 83 | 14,263 |
| 65 - 69 | 50,205 | 36,455 | 23 | 156 | 959 | 517 | 225 | 2 | 61 | 11,807 |
| 70 - 74 | 34,517 | 23,146 | 19 | 111 | 963 | 396 | 174 | 3 | 33 | 9,672 |
| 75 - 79 | 26,589 | 17,162 | 22 | 120 | 867 | 358 | 113 | 3 | 13 | 7,931 |
| 80 - 84 | 17,369 | 10,530 | 17 | 91 | 700 | 254 | 76 | 2 | 6 | 5,693 |
| 85 - 89 | 7,928 | 4,529 | 7 | 31 | 367 | 102 | 28 | - | 4 | 2,860 |
| 90 + | 3,305 | 1,684 | 2 | 11 | 183 | 46 | 13 | - | 2 | 1,364 |

Table G-2: Population 10 years and over by type of identity card and Urban/Rural

| | | | | | Type of Ider | ntity Card | | | | |
|------------|-----------|---------------------------------|-------------------------------|---------------------------------|----------------------------------|-------------------|-----------------------------------|---------------------------------|---------------------|---------|
| | Total | Citizenship Scrutiny Card | Associate Scrutiny Card | Naturalised Scrutiny Card | National Registration Card | Religious Card | Temporary Registration Card | Foreign Registration Card | Foreign Passport | None |
| RAKHINE | 1,690,992 | 1,018,963 | 576 | 4,500 | 9,895 | 7,543 | 10,351 | 170 | 1,968 | 637,026 |
| Urban | 298,344 | 212,641 | 118 | 2,127 | 1,580 | 2,629 | 3,099 | 81 | 249 | 75,820 |
| Rural | 1,392,648 | 806,322 | 458 | 2,373 | 8,315 | 4,914 | 7,252 | 89 | 1,719 | 561,206 |
| SITTWAY | 431,880 | 247,086 | 172 | 1,164 | 1,848 | 2,273 | 2,022 | 22 | 305 | 176,988 |
| Urban | 113,463 | 77,027 | 46 | 886 | 731 | 1,187 | 1,133 | 17 | 170 | 32,266 |
| Rural | 318,417 | 170,059 | 126 | 278 | 1,117 | 1,086 | 889 | 5 | 135 | 144,722 |
| Sittway | 124,375 | 80,454 | 57 | 908 | 1,036 | 1,121 | 1,376 | 18 | 194 | 39,211 |
| Urban | 86,228 | 57,460 | 39 | 820 | 686 | 1,036 | 1,084 | 16 | 166 | 24,921 |
| Rural | 38,147 | 22,994 | 18 | 88 | 350 | 85 | 292 | 2 | 28 | 14,290 |
| Ponnagyun | 103,376 | 60,427 | 24 | 77 | 201 | 383 | 242 | 2 | 30 | 41,990 |
| Urban | 10,611 | 7,624 | 4 | 48 | 19 | 46 | 27 | 1 | - | 2,842 |
| Rural | 92,765 | 52,803 | 20 | 29 | 182 | 337 | 215 | 1 | 30 | 39,148 |
| Pauktaw | 115,547 | 55,369 | 55 | 91 | 274 | 406 | 128 | - | 45 | 59,179 |
| Urban | 10,472 | 7,417 | 2 | 5 | 8 | 56 | 5 | - | 2 | 2,977 |
| Rural | 105,075 | 47,952 | 53 | 86 | 266 | 350 | 123 | - | 43 | 56,202 |
| Yathedaung | 88,582 | 50,836 | 36 | 88 | 337 | 363 | 276 | 2 | 36 | 36,608 |
| Urban | 6,152 | 4,526 | 1 | 13 | 18 | 49 | 17 | - | 2 | 1,526 |
| Rural | 82,430 | 46,310 | 35 | 75 | 319 | 314 | 259 | 2 | 34 | 35,082 |
| MYAUK U | 529,977 | 298,122 | 142 | 550 | 1,108 | 2,423 | 1,786 | 5 | 204 | 225,637 |
| Urban | 74,363 | 51,405 | 19 | 137 | 147 | 855 | 814 | - | 41 | 20,945 |
| Rural | 455,614 | 246,717 | 123 | 413 | 961 | 1,568 | 972 | 5 | 163 | 204,692 |

| | | | | | Type of Ider | ntity Card | | | | |
|------------------------|---------|---------------------------------|-------------------------------|---------------------------------|----------------------------------|-------------------|-----------------------------------|---------------------------------|---------------------|--------|
| | Total | Citizenship Scrutiny Card | Associate Scrutiny Card | Naturalised Scrutiny Card | National Registration Card | Religious Card | Temporary Registration Card | Foreign Registration Card | Foreign Passport | None |
| Myauk U | 151,799 | 89,540 | 41 | 46 | 330 | 838 | 316 | 2 | 69 | 60,617 |
| Urban | 29,847 | 21,018 | 11 | 16 | 31 | 361 | 52 | - | 30 | 8,328 |
| Rural | 121,952 | 68,522 | 30 | 30 | 299 | 477 | 264 | 2 | 39 | 52,289 |
| Kyauktaw | 138,340 | 81,016 | 32 | 306 | 265 | 610 | 160 | 1 | 67 | 55,883 |
| Urban | 16,334 | 12,379 | 3 | 59 | 13 | 128 | 18 | - | 7 | 3,727 |
| Rural | 122,006 | 68,637 | 29 | 247 | 252 | 482 | 142 | 1 | 60 | 52,156 |
| Minbya | 133,596 | 72,697 | 35 | 70 | 148 | 686 | 345 | 1 | 35 | 59,579 |
| Urban | 19,035 | 12,641 | 4 | 40 | 13 | 312 | 77 | - | 2 | 5,946 |
| Rural | 114,561 | 60,056 | 31 | 30 | 135 | 374 | 268 | 1 | 33 | 53,633 |
| Myebon | 106,242 | 54,869 | 34 | 128 | 365 | 289 | 965 | 1 | 33 | 49,558 |
| Urban | 9,147 | 5,367 | 1 | 22 | 90 | 54 | 667 | - | 2 | 2,944 |
| Rural | 97,095 | 49,502 | 33 | 106 | 275 | 235 | 298 | 1 | 31 | 46,614 |
| MAUNGTAW | 74,899 | 46,023 | 37 | 2,126 | 293 | 334 | 2,689 | 101 | 42 | 23,254 |
| Urban | 18,271 | 12,912 | 17 | 1,001 | 43 | 151 | 534 | 38 | 13 | 3,562 |
| Rural | 56,628 | 33,111 | 20 | 1,125 | 250 | 183 | 2,155 | 63 | 29 | 19,692 |
| Maungtaw | 30,102 | 18,924 | 21 | 1,645 | 201 | 138 | 1,196 | 10 | 23 | 7,944 |
| Urban | 9,808 | 7,082 | 14 | 567 | 23 | 72 | 178 | 1 | 7 | 1,864 |
| Rural | 20,294 | 11,842 | 7 | 1,078 | 178 | 66 | 1,018 | 9 | 16 | 6,080 |
| Buthidaung | 42,894 | 26,091 | 16 | 455 | 85 | 195 | 1,241 | 64 | 19 | 14,728 |
| Urban | 7,924 | 5,565 | 3 | 420 | 18 | 79 | 219 | 10 | 6 | 1,604 |
| Rural | 34,970 | 20,526 | 13 | 35 | 67 | 116 | 1,022 | 54 | 13 | 13,124 |
| Taungpyoletwe(Sub-TSP) | 1,903 | 1,008 | - | 26 | 7 | 1 | 252 | 27 | - | 582 |
| Urban | 539 | 265 | - | 14 | 2 | - | 137 | 27 | - | 94 |
| Rural | 1,364 | 743 | - | 12 | 5 | 1 | 115 | - | - | 488 |

| | | | | | Type of Ider | ntity Card | | | | |
|----------|---------|---------------------------------|-------------------------------|---------------------------------|----------------------------------|-------------------|-----------------------------------|---------------------------------|---------------------|---------|
| | Total | Citizenship Scrutiny Card | Associate Scrutiny Card | Naturalised Scrutiny Card | National Registration Card | Religious Card | Temporary Registration Card | Foreign Registration Card | Foreign Passport | None |
| KYAUKPYU | 355,795 | 227,541 | 124 | 252 | 2,267 | 1,404 | 1,149 | 9 | 858 | 122,191 |
| Urban | 37,823 | 30,090 | 16 | 31 | 62 | 211 | 114 | 7 | 15 | 7,277 |
| Rural | 317,972 | 197,451 | 108 | 221 | 2,205 | 1,193 | 1,035 | 2 | 843 | 114,914 |
| Kyaukpyu | 133,678 | 80,200 | 50 | 112 | 658 | 532 | 389 | 7 | 679 | 51,051 |
| Urban | 18,107 | 14,109 | 7 | 26 | 40 | 102 | 97 | 7 | 10 | 3,709 |
| Rural | 115,571 | 66,091 | 43 | 86 | 618 | 430 | 292 | - | 669 | 47,342 |
| Mannaung | 48,851 | 40,130 | 15 | 41 | 164 | 217 | 172 | - | 4 | 8,108 |
| Urban | 4,515 | 4,007 | 1 | 1 | 6 | 21 | - | - | 2 | 477 |
| Rural | 44,336 | 36,123 | 14 | 40 | 158 | 196 | 172 | - | 2 | 7,631 |
| Yanbye | 80,114 | 52,574 | 16 | 47 | 1,254 | 400 | 359 | - | 21 | 25,443 |
| Urban | 8,310 | 6,238 | 1 | 2 | 15 | 38 | 4 | - | - | 2,012 |
| Rural | 71,804 | 46,336 | 15 | 45 | 1,239 | 362 | 355 | - | 21 | 23,431 |
| An | 93,152 | 54,637 | 43 | 52 | 191 | 255 | 229 | 2 | 154 | 37,589 |
| Urban | 6,891 | 5,736 | 7 | 2 | 1 | 50 | 13 | - | 3 | 1,079 |
| Rural | 86,261 | 48,901 | 36 | 50 | 190 | 205 | 216 | 2 | 151 | 36,510 |
| THANDWE | 298,441 | 200,191 | 101 | 408 | 4,379 | 1,109 | 2,705 | 33 | 559 | 88,956 |
| Urban | 54,424 | 41,207 | 20 | 72 | 597 | 225 | 504 | 19 | 10 | 11,770 |
| Rural | 244,017 | 158,984 | 81 | 336 | 3,782 | 884 | 2,201 | 14 | 549 | 77,186 |
| Thandwe | 113,523 | 76,978 | 32 | 213 | 3,377 | 468 | 1,727 | 6 | 471 | 30,251 |
| Urban | 12,610 | 9,305 | 5 | 38 | 466 | 50 | 421 | - | 1 | 2,324 |
| Rural | 100,913 | 67,673 | 27 | 175 | 2,911 | 418 | 1,306 | 6 | 470 | 27,927 |
| Taungup | 93,903 | 64,190 | 37 | 66 | 329 | 323 | 434 | 19 | 21 | 28,484 |
| Urban | 24,359 | 19,472 | 4 | 22 | 57 | 115 | 39 | 18 | 6 | 4,626 |
| Rural | 69,544 | 44,718 | 33 | 44 | 272 | 208 | 395 | 1 | 15 | 23,858 |

| | | | | | Type of Ider | ntity Card | | | | |
|--------------------|--------|---------------------------------|-------------------------------|---------------------------------|----------------------------------|-------------------|-----------------------------------|---------------------------------|---------------------|--------|
| | Total | Citizenship Scrutiny Card | Associate Scrutiny Card | Naturalised Scrutiny Card | National Registration Card | Religious Card | Temporary Registration Card | Foreign Registration Card | Foreign Passport | None |
| Gwa | 35,836 | 25,941 | 6 | 70 | 298 | 133 | 384 | 3 | 27 | 8,974 |
| Urban | 8,041 | 6,158 | 2 | 6 | 31 | 27 | 17 | - | 2 | 1,798 |
| Rural | 27,795 | 19,783 | 4 | 64 | 267 | 106 | 367 | 3 | 25 | 7,176 |
| Maei(Sub-Tsp) | 34,866 | 18,088 | 21 | 36 | 136 | 110 | 75 | 3 | 39 | 16,358 |
| Urban | 4,360 | 2,411 | 6 | 3 | 15 | 13 | 13 | - | 1 | 1,898 |
| Rural | 30,506 | 15,677 | 15 | 33 | 121 | 97 | 62 | 3 | 38 | 14,460 |
| Kyeintali(Sub-Tsp) | 20,313 | 14,994 | 5 | 23 | 239 | 75 | 85 | 2 | 1 | 4,889 |
| Urban | 5,054 | 3,861 | 3 | 3 | 28 | 20 | 14 | 1 | - | 1,124 |
| Rural | 15,259 | 11,133 | 2 | 20 | 211 | 55 | 71 | 1 | 1 | 3,765 |



Series H: Disability

Table H-1: Population in conventional households and institutions by disability prevalence rate, type of disability, sex and age group

| | | Total por | oulation | | | With some de | egree of disak | oility |
|-------------------------|-----------|--------------|-------------------------------|--------------------------------------|--------|--------------|----------------|-------------|
| Five-year age groups | Total | Not disabled | With any of 4 disabilities | Disability prevalence rate (%) | Seeing | Hearing | Walking | Remembering |
| RAKHINE | | | | | | | | |
| Both sexes | 2,098,807 | 1,986,628 | 112,179 | 5.3 | 65,576 | 40,660 | 49,980 | 54,550 |
| 0 - 4 | 179,087 | 173,289 | 5,798 | 3.2 | 747 | 850 | 4,376 | 4,845 |
| 5 - 9 | 228,728 | 225,990 | 2,738 | 1.2 | 455 | 548 | 1,257 | 1,846 |
| 10 -14 | 245,518 | 242,797 | 2,721 | 1.1 | 626 | 696 | 932 | 1,557 |
| 15 - 19 | 195,491 | 193,143 | 2,348 | 1.2 | 619 | 606 | 820 | 1,237 |
| 20 - 24 | 160,262 | 157,966 | 2,296 | 1.4 | 509 | 526 | 906 | 1,102 |
| 25 - 29 | 160,895 | 158,284 | 2,611 | 1.6 | 631 | 664 | 920 | 1,175 |
| 30 - 34 | 148,649 | 145,719 | 2,930 | 2.0 | 842 | 716 | 941 | 1,261 |
| 35 - 39 | 134,866 | 131,492 | 3,374 | 2.5 | 1,166 | 809 | 1,009 | 1,328 |
| 40 - 44 | 127,614 | 122,572 | 5,042 | 4.0 | 2,546 | 984 | 1,310 | 1,713 |
| 45 - 49 | 118,666 | 111,736 | 6,930 | 5.8 | 4,195 | 1,287 | 1,666 | 2,161 |
| 50 - 54 | 107,296 | 98,113 | 9,183 | 8.6 | 5,951 | 2,053 | 2,482 | 3,021 |
| 55 - 59 | 85,220 | 75,306 | 9,914 | 11.6 | 6,645 | 2,618 | 3,018 | 3,434 |
| 60 - 64 | 66,602 | 55,383 | 11,219 | 16.8 | 7,768 | 3,820 | 4,221 | 4,532 |
| 65 - 69 | 50,205 | 38,955 | 11,250 | 22.4 | 8,005 | 4,560 | 4,940 | 5,009 |
| 70 - 74 | 34,517 | 23,714 | 10,803 | 31.3 | 7,877 | 5,430 | 5,622 | 5,647 |
| 75 - 79 | 26,589 | 16,787 | 9,802 | 36.9 | 7,207 | 5,629 | 5,911 | 5,712 |
| 80 - 84 | 17,369 | 9,664 | 7,705 | 44.4 | 5,714 | 4,978 | 5,355 | 5,081 |
| 85 - 89 | 7,928 | 4,192 | 3,736 | 47.1 | 2,750 | 2,580 | 2,819 | 2,549 |
| 90 + | 3,305 | 1,526 | 1,779 | 53.8 | 1,323 | 1,306 | 1,475 | 1,340 |

| | | Total pop | oulation | | | With some de | gree of disal | oility |
|-------------------------|---------|--------------|----------------------------|--------------------------------------|--------|--------------|---------------|-------------|
| Five-year age groups | Total | Not disabled | With any of 4 disabilities | Disability prevalence rate (%) | Seeing | Hearing | Walking | Remembering |
| Male | 989,702 | 939,216 | 50,486 | 5.1 | 28,205 | 17,083 | 21,802 | 23,644 |
| 0 - 4 | 90,629 | 87,626 | 3,003 | 3.3 | 390 | 447 | 2,259 | 2,509 |
| 5 - 9 | 116,211 | 114,739 | 1,472 | 1.3 | 258 | 304 | 684 | 973 |
| 10 -14 | 124,154 | 122,669 | 1,485 | 1.2 | 335 | 363 | 503 | 849 |
| 15 - 19 | 93,828 | 92,562 | 1,266 | 1.3 | 311 | 330 | 439 | 675 |
| 20 - 24 | 70,599 | 69,459 | 1,140 | 1.6 | 222 | 266 | 457 | 552 |
| 25 - 29 | 71,507 | 70,246 | 1,261 | 1.8 | 274 | 322 | 468 | 587 |
| 30 - 34 | 67,652 | 66,225 | 1,427 | 2.1 | 382 | 340 | 523 | 620 |
| 35 - 39 | 62,476 | 60,867 | 1,609 | 2.6 | 504 | 355 | 549 | 625 |
| 40 - 44 | 57,881 | 55,656 | 2,225 | 3.8 | 1,031 | 410 | 657 | 747 |
| 45 - 49 | 55,017 | 51,783 | 3,234 | 5.9 | 1,928 | 554 | 815 | 947 |
| 50 - 54 | 49,600 | 45,330 | 4,270 | 8.6 | 2,746 | 856 | 1,146 | 1,253 |
| 55 - 59 | 39,655 | 35,117 | 4,538 | 11.4 | 3,009 | 1,116 | 1,337 | 1,476 |
| 60 - 64 | 30,409 | 25,484 | 4,925 | 16.2 | 3,393 | 1,616 | 1,733 | 1,800 |
| 65 - 69 | 22,452 | 17,571 | 4,881 | 21.7 | 3,409 | 1,862 | 2,062 | 2,044 |
| 70 - 74 | 15,091 | 10,472 | 4,619 | 30.6 | 3,323 | 2,212 | 2,283 | 2,325 |
| 75 - 79 | 11,592 | 7,413 | 4,179 | 36.1 | 3,028 | 2,359 | 2,404 | 2,343 |
| 80 - 84 | 6,965 | 3,961 | 3,004 | 43.1 | 2,204 | 1,975 | 2,015 | 1,937 |
| 85 - 89 | 2,908 | 1,539 | 1,369 | 47.1 | 1,031 | 967 | 994 | 935 |
| 90 + | 1,076 | 497 | 579 | 53.8 | 427 | 429 | 474 | 447 |

| | | Total po | oulation | | | With some de | egree of disal | oility |
|-------------------------|-----------|--------------|----------------------------|--------------------------------------|--------|--------------|----------------|-------------|
| Five-year age groups | Total | Not disabled | With any of 4 disabilities | Disability prevalence rate (%) | Seeing | Hearing | Walking | Remembering |
| Female | 1,109,105 | 1,047,412 | 61,693 | 5.6 | 37,371 | 23,577 | 28,178 | 30,906 |
| 0 - 4 | 88,458 | 85,663 | 2,795 | 3.2 | 357 | 403 | 2,117 | 2,336 |
| 5 - 9 | 112,517 | 111,251 | 1,266 | 1.1 | 197 | 244 | 573 | 873 |
| 10 -14 | 121,364 | 120,128 | 1,236 | 1.0 | 291 | 333 | 429 | 708 |
| 15 - 19 | 101,663 | 100,581 | 1,082 | 1.1 | 308 | 276 | 381 | 562 |
| 20 - 24 | 89,663 | 88,507 | 1,156 | 1.3 | 287 | 260 | 449 | 550 |
| 25 - 29 | 89,388 | 88,038 | 1,350 | 1.5 | 357 | 342 | 452 | 588 |
| 30 - 34 | 80,997 | 79,494 | 1,503 | 1.9 | 460 | 376 | 418 | 641 |
| 35 - 39 | 72,390 | 70,625 | 1,765 | 2.4 | 662 | 454 | 460 | 703 |
| 40 - 44 | 69,733 | 66,916 | 2,817 | 4.0 | 1,515 | 574 | 653 | 966 |
| 45 - 49 | 63,649 | 59,953 | 3,696 | 5.8 | 2,267 | 733 | 851 | 1,214 |
| 50 - 54 | 57,696 | 52,783 | 4,913 | 8.5 | 3,205 | 1,197 | 1,336 | 1,768 |
| 55 - 59 | 45,565 | 40,189 | 5,376 | 11.8 | 3,636 | 1,502 | 1,681 | 1,958 |
| 60 - 64 | 36,193 | 29,899 | 6,294 | 17.4 | 4,375 | 2,204 | 2,488 | 2,732 |
| 65 - 69 | 27,753 | 21,384 | 6,369 | 22.9 | 4,596 | 2,698 | 2,878 | 2,965 |
| 70 - 74 | 19,426 | 13,242 | 6,184 | 31.8 | 4,554 | 3,218 | 3,339 | 3,322 |
| 75 - 79 | 14,997 | 9,374 | 5,623 | 37.5 | 4,179 | 3,270 | 3,507 | 3,369 |
| 80 - 84 | 10,404 | 5,703 | 4,701 | 45.2 | 3,510 | 3,003 | 3,340 | 3,144 |
| 85 - 89 | 5,020 | 2,653 | 2,367 | 47.2 | 1,719 | 1,613 | 1,825 | 1,614 |
| 90 + | 2,229 | 1,029 | 1,200 | 53.8 | 896 | 877 | 1,001 | 893 |

Table H-2: Population (conventional households and institutions) by disability prevalence rate, type of disability and sex

| | | Total po | pulation | | | Type of disability | | | | | |
|------------|-----------|--------------|----------------------------|--------------------------------|--------|--------------------|---------|-------------|--|--|--|
| | Total | Not disabled | With any of 4 disabilities | Disability prevalence rate (%) | Seeing | Hearing | Walking | Remembering | | | |
| RAKHINE | 2,098,807 | 1,986,628 | 112,179 | 5.3 | 65,576 | 40,660 | 49,980 | 54,550 | | | |
| Male | 989,702 | 939,216 | 50,486 | 5.1 | 28,205 | 17,083 | 21,802 | 23,644 | | | |
| Female | 1,109,105 | 1,047,412 | 61,693 | 5.6 | 37,371 | 23,577 | 28,178 | 30,906 | | | |
| SITTWAY | 535,583 | 515,444 | 20,139 | 3.8 | 10,452 | 7,056 | 9,814 | 10,289 | | | |
| Male | 248,670 | 239,835 | 8,835 | 3.6 | 4,305 | 2,852 | 4,240 | 4,378 | | | |
| Female | 286,913 | 275,609 | 11,304 | 3.9 | 6,147 | 4,204 | 5,574 | 5,911 | | | |
| Sittway | 147,899 | 143,762 | 4,137 | 2.8 | 2,040 | 1,241 | 2,107 | 1,644 | | | |
| Male | 70,470 | 68,637 | 1,833 | 2.6 | 800 | 521 | 946 | 741 | | | |
| Female | 77,429 | 75,125 | 2,304 | 3.0 | 1,240 | 720 | 1,161 | 903 | | | |
| Ponnagyun | 129,753 | 126,409 | 3,344 | 2.6 | 1,596 | 1,294 | 1,485 | 1,589 | | | |
| Male | 59,979 | 58,433 | 1,546 | 2.6 | 681 | 549 | 671 | 717 | | | |
| Female | 69,774 | 67,976 | 1,798 | 2.6 | 915 | 745 | 814 | 872 | | | |
| Pauktaw | 145,957 | 143,013 | 2,944 | 2.0 | 1,348 | 1,091 | 1,292 | 1,229 | | | |
| Male | 68,195 | 66,859 | 1,336 | 2.0 | 591 | 469 | 590 | 540 | | | |
| Female | 77,762 | 76,154 | 1,608 | 2.1 | 757 | 622 | 702 | 689 | | | |
| Yathedaung | 111,974 | 102,260 | 9,714 | 8.7 | 5,468 | 3,430 | 4,930 | 5,827 | | | |
| Male | 50,026 | 45,906 | 4,120 | 8.2 | 2,233 | 1,313 | 2,033 | 2,380 | | | |
| Female | 61,948 | 56,354 | 5,594 | 9.0 | 3,235 | 2,117 | 2,897 | 3,447 | | | |
| MYAUK U | 669,131 | 627,522 | 41,609 | 6.2 | 25,547 | 15,147 | 17,756 | 19,234 | | | |
| Male | 309,949 | 291,160 | 18,789 | 6.1 | 11,104 | 6,342 | 7,761 | 8,283 | | | |
| Female | 359,182 | 336,362 | 22,820 | 6.4 | 14,443 | 8,805 | 9,995 | 10,951 | | | |

| | | Total po | pulation | | Type of disability | | | | |
|------------------------|---------|--------------|-------------------------------|--------------------------------|--------------------|---------|---------|-------------|--|
| | Total | Not disabled | With any of 4 disabilities | Disability prevalence rate (%) | Seeing | Hearing | Walking | Remembering | |
| Myauk U | 189,630 | 176,650 | 12,980 | 6.8 | 7,655 | 4,764 | 5,559 | 6,224 | |
| Male | 87,674 | 81,830 | 5,844 | 6.7 | 3,304 | 1,976 | 2,431 | 2,680 | |
| Female | 101,956 | 94,820 | 7,136 | 7.0 | 4,351 | 2,788 | 3,128 | 3,544 | |
| Kyauktaw | 173,100 | 163,389 | 9,711 | 5.6 | 6,086 | 3,698 | 3,997 | 4,328 | |
| Male | 78,041 | 73,703 | 4,338 | 5.6 | 2,576 | 1,549 | 1,729 | 1,877 | |
| Female | 95,059 | 89,686 | 5,373 | 5.7 | 3,510 | 2,149 | 2,268 | 2,451 | |
| Minbya | 169,208 | 158,958 | 10,250 | 6.1 | 6,608 | 3,902 | 4,343 | 4,647 | |
| Male | 78,875 | 74,234 | 4,641 | 5.9 | 2,889 | 1,658 | 1,892 | 2,004 | |
| Female | 90,333 | 84,724 | 5,609 | 6.2 | 3,719 | 2,244 | 2,451 | 2,643 | |
| Myebon | 137,193 | 128,525 | 8,668 | 6.3 | 5,198 | 2,783 | 3,857 | 4,035 | |
| Male | 65,359 | 61,393 | 3,966 | 6.1 | 2,335 | 1,159 | 1,709 | 1,722 | |
| Female | 71,834 | 67,132 | 4,702 | 6.5 | 2,863 | 1,624 | 2,148 | 2,313 | |
| MAUNGTAW | 96,330 | 90,731 | 5,599 | 5.8 | 2,904 | 1,848 | 2,377 | 2,846 | |
| Male | 48,816 | 46,060 | 2,756 | 5.6 | 1,357 | 851 | 1,146 | 1,359 | |
| Female | 47,514 | 44,671 | 2,843 | 6.0 | 1,547 | 997 | 1,231 | 1,487 | |
| Maungtaw | 38,199 | 36,131 | 2,068 | 5.4 | 1,127 | 619 | 794 | 923 | |
| Male | 19,778 | 18,782 | 996 | 5.0 | 520 | 280 | 379 | 446 | |
| Female | 18,421 | 17,349 | 1,072 | 5.8 | 607 | 339 | 415 | 477 | |
| Buthidaung | 55,545 | 52,111 | 3,434 | 6.2 | 1,715 | 1,184 | 1,544 | 1,889 | |
| Male | 27,718 | 26,012 | 1,706 | 6.2 | 802 | 548 | 748 | 895 | |
| Female | 27,827 | 26,099 | 1,728 | 6.2 | 913 | 636 | 796 | 994 | |
| Taungpyoletwe(Sub-TSP) | 2,586 | 2,489 | 97 | 3.8 | 62 | 45 | 39 | 34 | |
| Male | 1,320 | 1,266 | 54 | 4.1 | 35 | 23 | 19 | 18 | |
| Female | 1,266 | 1,223 | 43 | 3.4 | 27 | 22 | 20 | 16 | |

| | | | | Type of disability | | | | | |
|----------|---------|--------------|-------------------------------|--------------------------------|--------|---------|---------|-------------|--|
| | Total | Not disabled | With any of 4 disabilities | Disability prevalence rate (%) | Seeing | Hearing | Walking | Remembering | |
| KYAUKPYU | 439,923 | 412,024 | 27,899 | 6.3 | 16,943 | 10,676 | 13,131 | 15,125 | |
| Male | 207,308 | 195,088 | 12,220 | 5.9 | 7,159 | 4,401 | 5,537 | 6,445 | |
| Female | 232,615 | 216,936 | 15,679 | 6.7 | 9,784 | 6,275 | 7,594 | 8,680 | |
| Kyaukpyu | 165,352 | 155,905 | 9,447 | 5.7 | 5,579 | 3,757 | 4,455 | 5,140 | |
| Male | 78,762 | 74,651 | 4,111 | 5.2 | 2,300 | 1,559 | 1,889 | 2,212 | |
| Female | 86,590 | 81,254 | 5,336 | 6.2 | 3,279 | 2,198 | 2,566 | 2,928 | |
| Mannaung | 56,966 | 51,513 | 5,453 | 9.6 | 3,439 | 2,133 | 2,898 | 3,294 | |
| Male | 24,957 | 22,676 | 2,281 | 9.1 | 1,371 | 828 | 1,180 | 1,351 | |
| Female | 32,009 | 28,837 | 3,172 | 9.9 | 2,068 | 1,305 | 1,718 | 1,943 | |
| Yanbye | 97,891 | 92,368 | 5,523 | 5.6 | 3,268 | 2,036 | 2,602 | 2,781 | |
| Male | 44,766 | 42,397 | 2,369 | 5.3 | 1,339 | 805 | 1,072 | 1,170 | |
| Female | 53,125 | 49,971 | 3,154 | 5.9 | 1,929 | 1,231 | 1,530 | 1,611 | |
| An | 119,714 | 112,238 | 7,476 | 6.2 | 4,657 | 2,750 | 3,176 | 3,910 | |
| Male | 58,823 | 55,364 | 3,459 | 5.9 | 2,149 | 1,209 | 1,396 | 1,712 | |
| Female | 60,891 | 56,874 | 4,017 | 6.6 | 2,508 | 1,541 | 1,780 | 2,198 | |
| THANDWE | 357,840 | 340,907 | 16,933 | 4.7 | 9,730 | 5,933 | 6,902 | 7,056 | |
| Male | 174,959 | 167,073 | 7,886 | 4.5 | 4,280 | 2,637 | 3,118 | 3,179 | |
| Female | 182,881 | 173,834 | 9,047 | 4.9 | 5,450 | 3,296 | 3,784 | 3,877 | |
| Thandwe | 133,484 | 127,609 | 5,875 | 4.4 | 3,325 | 1,850 | 2,292 | 2,140 | |
| Male | 65,122 | 62,439 | 2,683 | 4.1 | 1,435 | 792 | 1,001 | 962 | |
| Female | 68,362 | 65,170 | 3,192 | 4.7 | 1,890 | 1,058 | 1,291 | 1,178 | |
| Taungup | 114,437 | 109,194 | 5,243 | 4.6 | 2,995 | 1,917 | 2,012 | 2,211 | |
| Male | 55,673 | 53,196 | 2,477 | 4.4 | 1,327 | 908 | 916 | 997 | |
| Female | 58,764 | 55,998 | 2,766 | 4.7 | 1,668 | 1,009 | 1,096 | 1,214 | |

| | | Total po | pulation | | Type of disability | | | | |
|--------------------|--------|--------------|----------------------------|--------------------------------|--------------------|---------|---------|-------------|--|
| | Total | Not disabled | With any of 4 disabilities | Disability prevalence rate (%) | Seeing | Hearing | Walking | Remembering | |
| Gwa | 42,434 | 40,755 | 1,679 | 4.0 | 835 | 565 | 788 | 623 | |
| Male | 21,158 | 20,315 | 843 | 4.0 | 405 | 262 | 396 | 293 | |
| Female | 21,276 | 20,440 | 836 | 3.9 | 430 | 303 | 392 | 330 | |
| Maei(Sub-Tsp) | 43,904 | 41,829 | 2,075 | 4.7 | 1,186 | 746 | 914 | 1,097 | |
| Male | 21,584 | 20,626 | 958 | 4.4 | 515 | 317 | 401 | 498 | |
| Female | 22,320 | 21,203 | 1,117 | 5.0 | 671 | 429 | 513 | 599 | |
| Kyeintali(Sub-Tsp) | 23,581 | 21,520 | 2,061 | 8.7 | 1,389 | 855 | 896 | 985 | |
| Male | 11,422 | 10,497 | 925 | 8.1 | 598 | 358 | 404 | 429 | |
| Female | 12,159 | 11,023 | 1,136 | 9.3 | 791 | 497 | 492 | 556 | |



Series I: Housing Conditions

Table I-1: Conventional households by type of housing unit

| | | | | Type of | housing u | nit | | | |
|------------------------|---------|---------------------------|--------------------------|---------------------|--------------|---------|-----------------|------------|-------|
| | Total | Apartment/ Condominium | Bungalow/ Brick house | Semi-pacca house | Wooden house | Bamboo | Hut 2 - 3 years | Hut 1 year | Other |
| RAKHINE | 459,772 | 8,659 | 6,072 | 9,172 | 239,876 | 184,562 | 6,526 | 2,860 | 2,045 |
| SITTWAY | 109,256 | 2,499 | 2,463 | 2,921 | 42,639 | 56,180 | 1,321 | 647 | 586 |
| Sittway | 29,036 | 2,189 | 1,877 | 2,102 | 10,151 | 12,205 | 271 | 161 | 80 |
| Ponnagyun | 25,335 | 22 | 290 | 213 | 11,318 | 13,198 | 179 | 67 | 48 |
| Pauktaw | 30,544 | 35 | 115 | 209 | 12,209 | 16,710 | 562 | 311 | 393 |
| Yathedaung | 24,341 | 253 | 181 | 397 | 8,961 | 14,067 | 309 | 108 | 65 |
| MYAUK U | 145,987 | 1,478 | 1,388 | 1,282 | 54,303 | 83,745 | 2,103 | 872 | 816 |
| Myauk U | 41,525 | 423 | 326 | 254 | 10,288 | 29,532 | 418 | 205 | 79 |
| Kyauktaw | 36,495 | 556 | 427 | 461 | 11,663 | 22,707 | 437 | 175 | 69 |
| Minbya | 36,628 | 482 | 232 | 226 | 15,432 | 19,423 | 520 | 208 | 105 |
| Myebon | 31,339 | 17 | 403 | 341 | 16,920 | 12,083 | 728 | 284 | 563 |
| MAUNGTAW | 19,160 | 1,827 | 426 | 668 | 6,001 | 9,852 | 137 | 102 | 147 |
| Maungtaw | 7,390 | 437 | 228 | 311 | 2,762 | 3,457 | 26 | 65 | 104 |
| Buthidaung | 11,264 | 1,366 | 194 | 347 | 3,016 | 6,178 | 101 | 36 | 26 |
| Taungpyoletwe(Sub-TSP) | 506 | 24 | 4 | 10 | 223 | 217 | 10 | 1 | 17 |
| KYAUKPYU | 101,776 | 1,779 | 865 | 2,011 | 72,839 | 22,810 | 977 | 354 | 141 |
| Kyaukpyu | 37,264 | 822 | 543 | 968 | 25,877 | 8,465 | 410 | 111 | 68 |
| Mannaung | 14,735 | 32 | 60 | 429 | 12,030 | 2,096 | 59 | 19 | 10 |
| Yanbye | 22,418 | 8 | 44 | 216 | 19,679 | 2,321 | 101 | 38 | 11 |
| An | 27,359 | 917 | 218 | 398 | 15,253 | 9,928 | 407 | 186 | 52 |

| | Type of housing unit | | | | | | | | | |
|--------------------|----------------------|---------------------------|--------------------------|---------------------|--------------|--------|-----------------|------------|-------|--|
| | Total | Apartment/ Condominium | Bungalow/ Brick house | Semi-pacca house | Wooden house | Bamboo | Hut 2 - 3 years | Hut 1 year | Other | |
| THANDWE | 83,593 | 1,076 | 930 | 2,290 | 64,094 | 11,975 | 1,988 | 885 | 355 | |
| Thandwe | 31,075 | 417 | 512 | 1,136 | 24,181 | 3,800 | 599 | 300 | 130 | |
| Taungup | 25,239 | 434 | 226 | 728 | 19,457 | 3,315 | 700 | 207 | 172 | |
| Gwa | 11,245 | 181 | 140 | 234 | 7,597 | 2,435 | 367 | 265 | 26 | |
| Maei(Sub-Tsp) | 9,953 | 28 | 20 | 75 | 8,095 | 1,510 | 171 | 42 | 12 | |
| Kyeintali(Sub-Tsp) | 6,081 | 16 | 32 | 117 | 4,764 | 915 | 151 | 71 | 15 | |

Table I-2: Conventional households by type of ownership of housing unit

| | | | | Type of owners | ship | | |
|------------------------|---------|---------|--------|------------------------------|------------------------|--------------------------------|-------|
| | Total | Owner | Renter | Provided free (individually) | Government Quarters | Private Company Quarters | Other |
| RAKHINE | 459,772 | 418,262 | 12,995 | 13,540 | 12,437 | 708 | 1,830 |
| SITTWAY | 109,256 | 99,159 | 2,530 | 3,132 | 3,719 | 112 | 604 |
| Sittway | 29,036 | 22,280 | 1,894 | 1,339 | 3,182 | 89 | 252 |
| Ponnagyun | 25,335 | 24,667 | 204 | 290 | 149 | 13 | 12 |
| Pauktaw | 30,544 | 29,299 | 233 | 570 | 116 | 7 | 319 |
| Yathedaung | 24,341 | 22,913 | 199 | 933 | 272 | 3 | 21 |
| MYAUK U | 145,987 | 134,907 | 2,799 | 5,323 | 2,093 | 89 | 776 |
| Myauk U | 41,525 | 38,534 | 602 | 1,827 | 501 | 30 | 31 |
| Kyauktaw | 36,495 | 34,510 | 383 | 762 | 781 | 20 | 39 |
| Minbya | 36,628 | 34,236 | 646 | 1,003 | 662 | 19 | 62 |
| Myebon | 31,339 | 27,627 | 1,168 | 1,731 | 149 | 20 | 644 |
| MAUNGTAW | 19,160 | 15,970 | 440 | 311 | 2,316 | 29 | 94 |
| Maungtaw | 7,390 | 6,237 | 292 | 139 | 635 | 20 | 67 |
| Buthidaung | 11,264 | 9,276 | 145 | 169 | 1,639 | 9 | 26 |
| Taungpyoletwe(Sub-TSP) | 506 | 457 | 3 | 3 | 42 | - | 1 |
| KYAUKPYU | 101,776 | 93,950 | 2,865 | 2,266 | 2,361 | 153 | 181 |
| Kyaukpyu | 37,264 | 33,584 | 1,361 | 978 | 1,132 | 106 | 103 |
| Mannaung | 14,735 | 14,121 | 236 | 268 | 94 | 5 | 11 |
| Yanbye | 22,418 | 21,643 | 328 | 338 | 91 | 7 | 11 |
| An | 27,359 | 24,602 | 940 | 682 | 1,044 | 35 | 56 |

| | | Type of ownership | | | | | | | | | | |
|--------------------|--------|-------------------|--------|------------------------------|------------------------|--------------------------------|-------|--|--|--|--|--|
| | Total | Owner | Renter | Provided free (individually) | Government Quarters | Private Company Quarters | Other | | | | | |
| THANDWE | 83,593 | 74,276 | 4,361 | 2,508 | 1,948 | 325 | 175 | | | | | |
| Thandwe | 31,075 | 27,516 | 1,682 | 726 | 888 | 190 | 73 | | | | | |
| Taungup | 25,239 | 22,063 | 1,502 | 838 | 689 | 95 | 52 | | | | | |
| Gwa | 11,245 | 9,797 | 598 | 522 | 277 | 34 | 17 | | | | | |
| Maei(Sub-Tsp) | 9,953 | 9,267 | 316 | 281 | 62 | 1 | 26 | | | | | |
| Kyeintali(Sub-Tsp) | 6,081 | 5,633 | 263 | 141 | 32 | 5 | 7 | | | | | |

Table I-3: Conventional households by type of toilet

| | | | | Type of toil | et | | | |
|------------------------|---------|-------|--------------------------------------|-------------------------|-------------------------------|--------------------------------|-------|---------|
| | Total | Flush | Water seal (Improved pit latrine) | Improved sanitation (%) | Pit (Traditional pit latrine) | Bucket (Surface latrine) | Other | None |
| RAKHINE | 459,772 | 2,915 | 143,474 | 31.8 | 6,495 | 13,331 | 4,494 | 289,063 |
| SITTWAY | 109,256 | 725 | 30,235 | 28.3 | 676 | 2,666 | 723 | 74,231 |
| Sittway | 29,036 | 389 | 19,920 | 69.9 | 270 | 366 | 80 | 8,011 |
| Ponnagyun | 25,335 | 85 | 3,364 | 13.6 | 130 | 466 | 180 | 21,110 |
| Pauktaw | 30,544 | 100 | 3,331 | 11.2 | 140 | 1,748 | 315 | 24,910 |
| Yathedaung | 24,341 | 151 | 3,620 | 15.5 | 136 | 86 | 148 | 20,200 |
| MYAUK U | 145,987 | 722 | 26,645 | 18.7 | 1,302 | 6,225 | 2,109 | 108,984 |
| Myauk U | 41,525 | 209 | 8,192 | 20.2 | 472 | 2,487 | 191 | 29,974 |
| Kyauktaw | 36,495 | 266 | 7,643 | 21.7 | 447 | 1,262 | 343 | 26,534 |
| Minbya | 36,628 | 65 | 5,878 | 16.2 | 277 | 1,939 | 341 | 28,128 |
| Myebon | 31,339 | 182 | 4,932 | 16.3 | 106 | 537 | 1,234 | 24,348 |
| MAUNGTAW | 19,160 | 166 | 9,206 | 48.9 | 214 | 133 | 280 | 9,161 |
| Maungtaw | 7,390 | 99 | 4,713 | 65.1 | 163 | 98 | 36 | 2,281 |
| Buthidaung | 11,264 | 65 | 4,306 | 38.8 | 45 | 32 | 243 | 6,573 |
| Taungpyoletwe(Sub-TSP) | 506 | 2 | 187 | 37.4 | 6 | 3 | 1 | 307 |
| KYAUKPYU | 101,776 | 652 | 29,114 | 29.2 | 2,065 | 2,673 | 1,030 | 66,242 |
| Kyaukpyu | 37,264 | 208 | 10,204 | 27.9 | 405 | 564 | 317 | 25,566 |
| Mannaung | 14,735 | 73 | 4,169 | 28.8 | 379 | 415 | 57 | 9,642 |
| Yanbye | 22,418 | 223 | 4,507 | 21.1 | 128 | 312 | 89 | 17,159 |
| An | 27,359 | 148 | 10,234 | 37.9 | 1,153 | 1,382 | 567 | 13,875 |

| | | | | Type of toil | et | | | |
|--------------------|--------|-------|--------------------------------------|-------------------------|-------|-------|-------|--------|
| | Total | Flush | Water seal (Improved pit latrine) | Improved sanitation (%) | • • • | | Other | None |
| THANDWE | 83,593 | 650 | 48,274 | 58.5 | 2,238 | 1,634 | 352 | 30,445 |
| Thandwe | 31,075 | 197 | 21,548 | 70.0 | 794 | 456 | 135 | 7,945 |
| Taungup | 25,239 | 275 | 12,720 | 51.5 | 1,051 | 558 | 95 | 10,540 |
| Gwa | 11,245 | 104 | 6,155 | 55.7 | 229 | 368 | 64 | 4,325 |
| Maei(Sub-Tsp) | 9,953 | 35 | 3,562 | 36.1 | 120 | 232 | 51 | 5,953 |
| Kyeintali(Sub-Tsp) | 6,081 | 39 | 4,289 | 71.2 | 44 | 20 | 7 | 1,682 |

Table I-4a: Conventional households by main construction material for the roof

| | | | | Roof | | | |
|------------------------|---------|-------------------------|--------|------|------------------|-------------------------|-------|
| | Total | Dhani/Theke/ In leaf | Bamboo | Wood | Corrugated sheet | Tile/Brick/ Concrete | Other |
| RAKHINE | 459,772 | 330,447 | 2,921 | 320 | 123,225 | 1,778 | 1,081 |
| SITTWAY | 109,256 | 69,036 | 564 | 111 | 38,372 | 980 | 193 |
| Sittway | 29,036 | 12,270 | 212 | 48 | 15,527 | 931 | 48 |
| Ponnagyun | 25,335 | 16,919 | 82 | 10 | 8,295 | 21 | 8 |
| Pauktaw | 30,544 | 22,723 | 123 | 35 | 7,515 | 18 | 130 |
| Yathedaung | 24,341 | 17,124 | 147 | 18 | 7,035 | 10 | 7 |
| MYAUK U | 145,987 | 106,980 | 1,095 | 109 | 37,359 | 170 | 274 |
| Myauk U | 41,525 | 31,952 | 265 | 45 | 9,232 | 13 | 18 |
| Kyauktaw | 36,495 | 19,379 | 261 | 40 | 16,695 | 96 | 24 |
| Minbya | 36,628 | 29,424 | 528 | 17 | 6,481 | 49 | 129 |
| Myebon | 31,339 | 26,225 | 41 | 7 | 4,951 | 12 | 103 |
| MAUNGTAW | 19,160 | 11,574 | 599 | 21 | 6,386 | 143 | 437 |
| Maungtaw | 7,390 | 3,901 | 141 | 9 | 3,199 | 57 | 83 |
| Buthidaung | 11,264 | 7,327 | 457 | 12 | 3,032 | 86 | 350 |
| Taungpyoletwe(Sub-TSP) | 506 | 346 | 1 | - | 155 | - | 4 |
| KYAUKPYU | 101,776 | 76,619 | 497 | 58 | 24,287 | 227 | 88 |
| Kyaukpyu | 37,264 | 28,103 | 68 | 39 | 8,824 | 191 | 39 |
| Mannaung | 14,735 | 9,568 | 31 | 6 | 5,125 | 3 | 2 |
| Yanbye | 22,418 | 17,373 | 58 | 9 | 4,961 | 8 | 9 |
| An | 27,359 | 21,575 | 340 | 4 | 5,377 | 25 | 38 |

| | | | | Roof | | | |
|--------------------|--------|-------------------------|--------|------|------------------|-------------------------|-------|
| | Total | Dhani/Theke/ In leaf | Bamboo | Wood | Corrugated sheet | Tile/Brick/ Concrete | Other |
| THANDWE | 83,593 | 66,238 | 166 | 21 | 16,821 | 258 | 89 |
| Thandwe | 31,075 | 24,975 | 41 | 12 | 5,884 | 128 | 35 |
| Taungup | 25,239 | 17,775 | 73 | 2 | 7,318 | 37 | 34 |
| Gwa | 11,245 | 9,541 | 13 | 1 | 1,607 | 67 | 16 |
| Maei(Sub-Tsp) | 9,953 | 8,329 | 30 | 5 | 1,584 | 3 | 2 |
| Kyeintali(Sub-Tsp) | 6,081 | 5,618 | 9 | 1 | 428 | 23 | 2 |

Table I-4b: Conventional households by main construction material for the external walls

| | | | | Walls | | | | |
|------------------------|---------|-----------------------------|---------|-------|---------|------------------|-------------------------|-------|
| | Total | Dhani/ Theke/ In leaf | Bamboo | Earth | Wood | Corrugated sheet | Tile/Brick/ Concrete | Other |
| RAKHINE | 459,772 | 36,295 | 273,136 | 594 | 125,799 | 1,213 | 20,876 | 1,859 |
| SITTWAY | 109,256 | 9,155 | 75,399 | 139 | 16,390 | 611 | 6,975 | 587 |
| Sittway | 29,036 | 672 | 18,781 | 34 | 3,654 | 258 | 5,551 | 86 |
| Ponnagyun | 25,335 | 1,999 | 17,776 | 37 | 4,876 | 171 | 446 | 30 |
| Pauktaw | 30,544 | 4,886 | 20,285 | 39 | 4,540 | 75 | 262 | 457 |
| Yathedaung | 24,341 | 1,598 | 18,557 | 29 | 3,320 | 107 | 716 | 14 |
| MYAUK U | 145,987 | 10,297 | 113,067 | 169 | 17,956 | 214 | 3,603 | 681 |
| Myauk U | 41,525 | 2,039 | 34,986 | 41 | 3,485 | 54 | 890 | 30 |
| Kyauktaw | 36,495 | 378 | 28,990 | 68 | 5,678 | 99 | 1,207 | 75 |
| Minbya | 36,628 | 3,745 | 28,465 | 33 | 3,384 | 41 | 855 | 105 |
| Myebon | 31,339 | 4,135 | 20,626 | 27 | 5,409 | 20 | 651 | 471 |
| MAUNGTAW | 19,160 | 302 | 14,991 | 39 | 945 | 42 | 2,755 | 86 |
| Maungtaw | 7,390 | 113 | 5,868 | 12 | 439 | 24 | 872 | 62 |
| Buthidaung | 11,264 | 185 | 8,688 | 7 | 493 | 18 | 1,854 | 19 |
| Taungpyoletwe(Sub-TSP) | 506 | 4 | 435 | 20 | 13 | - | 29 | 5 |
| KYAUKPYU | 101,776 | 6,691 | 47,046 | 152 | 43,240 | 198 | 4,181 | 268 |
| Kyaukpyu | 37,264 | 3,509 | 21,987 | 62 | 9,423 | 79 | 2,065 | 139 |
| Mannaung | 14,735 | 646 | 3,038 | 16 | 10,471 | 39 | 518 | 7 |
| Yanbye | 22,418 | 2,201 | 2,642 | 39 | 17,252 | 46 | 213 | 25 |
| An | 27,359 | 335 | 19,379 | 35 | 6,094 | 34 | 1,385 | 97 |

| | | | | Walls | 3 | | | |
|--------------------|--------|-----------------------------|--------|-------|--------|------------------|-------------------------|-------|
| | Total | Dhani/ Theke/ In leaf | Bamboo | Earth | Wood | Corrugated sheet | Tile/Brick/ Concrete | Other |
| THANDWE | 83,593 | 9,850 | 22,633 | 95 | 47,268 | 148 | 3,362 | 237 |
| Thandwe | 31,075 | 1,999 | 10,288 | 49 | 17,173 | 44 | 1,454 | 68 |
| Taungup | 25,239 | 4,518 | 4,203 | 26 | 15,098 | 60 | 1,215 | 119 |
| Gwa | 11,245 | 1,463 | 3,784 | 9 | 5,435 | 19 | 504 | 31 |
| Maei(Sub-Tsp) | 9,953 | 1,006 | 2,489 | 5 | 6,336 | 22 | 81 | 14 |
| Kyeintali(Sub-Tsp) | 6,081 | 864 | 1,869 | 6 | 3,226 | 3 | 108 | 5 |

Table I-4c: Conventional households by main construction material for the floors

| | | | Floo | rs | | |
|------------------------|---------|---------|-------|---------|-------------------------|-------|
| | Total | Bamboo | Earth | Wood | Tile/Brick/ Concrete | Other |
| RAKHINE | 459,772 | 158,836 | 3,899 | 277,610 | 16,576 | 2,851 |
| SITTWAY | 109,256 | 51,414 | 1,151 | 50,665 | 5,183 | 843 |
| Sittway | 29,036 | 10,981 | 343 | 13,225 | 4,235 | 252 |
| Ponnagyun | 25,335 | 12,514 | 200 | 12,134 | 339 | 148 |
| Pauktaw | 30,544 | 14,359 | 228 | 15,507 | 162 | 288 |
| Yathedaung | 24,341 | 13,560 | 380 | 9,799 | 447 | 155 |
| MYAUK U | 145,987 | 77,992 | 1,022 | 63,425 | 2,810 | 738 |
| Myauk U | 41,525 | 29,410 | 283 | 11,004 | 673 | 155 |
| Kyauktaw | 36,495 | 22,874 | 220 | 12,295 | 871 | 235 |
| Minbya | 36,628 | 16,701 | 292 | 18,714 | 731 | 190 |
| Myebon | 31,339 | 9,007 | 227 | 21,412 | 535 | 158 |
| MAUNGTAW | 19,160 | 7,878 | 852 | 7,627 | 2,524 | 279 |
| Maungtaw | 7,390 | 2,297 | 633 | 3,544 | 773 | 143 |
| Buthidaung | 11,264 | 5,428 | 170 | 3,812 | 1,721 | 133 |
| Taungpyoletwe(Sub-TSP) | 506 | 153 | 49 | 271 | 30 | 3 |
| KYAUKPYU | 101,776 | 14,709 | 542 | 82,282 | 3,640 | 603 |
| Kyaukpyu | 37,264 | 4,443 | 223 | 30,497 | 1,805 | 296 |
| Mannaung | 14,735 | 1,429 | 39 | 12,877 | 277 | 113 |
| Yanbye | 22,418 | 1,240 | 47 | 20,884 | 135 | 112 |
| An | 27,359 | 7,597 | 233 | 18,024 | 1,423 | 82 |

| | | Floors | | | | | | | | | | |
|--------------------|--------|--------|-------|--------|-------------------------|-------|--|--|--|--|--|--|
| | Total | Bamboo | Earth | Wood | Tile/Brick/ Concrete | Other | | | | | | |
| THANDWE | 83,593 | 6,843 | 332 | 73,611 | 2,419 | 388 | | | | | | |
| Thandwe | 31,075 | 2,137 | 174 | 27,606 | 1,038 | 120 | | | | | | |
| Taungup | 25,239 | 1,789 | 76 | 22,426 | 775 | 173 | | | | | | |
| Gwa | 11,245 | 1,502 | 37 | 9,240 | 426 | 40 | | | | | | |
| Maei(Sub-Tsp) | 9,953 | 872 | 30 | 8,935 | 81 | 35 | | | | | | |
| Kyeintali(Sub-Tsp) | 6,081 | 543 | 15 | 5,404 | 99 | 20 | | | | | | |



Series J: Household Amenities

Table J-1: Conventional households by main source of lighting

| | | | | Sou | rce of lighti | ng | | | |
|------------------------|---------|-------------|----------|---------|---------------|---------------------|----------------------|-------------------------|-------|
| | Total | Electricity | Kerosene | Candle | Battery | Generator (private) | Water mill (private) | Solar system/ energy | Other |
| RAKHINE | 459,772 | 59,039 | 54,165 | 271,119 | 17,644 | 40,944 | 797 | 14,726 | 1,338 |
| SITTWAY | 109,256 | 19,122 | 20,701 | 53,334 | 5,235 | 7,708 | 203 | 2,756 | 197 |
| Sittway | 29,036 | 13,789 | 1,176 | 8,645 | 874 | 3,704 | 108 | 652 | 88 |
| Ponnagyun | 25,335 | 1,271 | 3,072 | 17,099 | 1,397 | 1,944 | 38 | 481 | 33 |
| Pauktaw | 30,544 | 1,851 | 11,545 | 13,975 | 1,090 | 1,403 | 46 | 591 | 43 |
| Yathedaung | 24,341 | 2,211 | 4,908 | 13,615 | 1,874 | 657 | 11 | 1,032 | 33 |
| MYAUK U | 145,987 | 11,018 | 15,644 | 92,467 | 7,761 | 11,700 | 242 | 6,588 | 567 |
| Myauk U | 41,525 | 3,255 | 5,861 | 23,970 | 3,907 | 1,850 | 45 | 2,594 | 43 |
| Kyauktaw | 36,495 | 3,774 | 4,756 | 21,941 | 1,437 | 3,173 | 91 | 1,265 | 58 |
| Minbya | 36,628 | 1,638 | 4,435 | 24,213 | 1,325 | 3,153 | 65 | 1,397 | 402 |
| Myebon | 31,339 | 2,351 | 592 | 22,343 | 1,092 | 3,524 | 41 | 1,332 | 64 |
| MAUNGTAW | 19,160 | 5,923 | 6,951 | 3,885 | 233 | 1,134 | 60 | 794 | 180 |
| Maungtaw | 7,390 | 2,983 | 2,015 | 1,372 | 21 | 593 | 13 | 360 | 33 |
| Buthidaung | 11,264 | 2,854 | 4,626 | 2,421 | 212 | 536 | 47 | 422 | 146 |
| Taungpyoletwe(Sub-TSP) | 506 | 86 | 310 | 92 | - | 5 | - | 12 | 1 |
| KYAUKPYU | 101,776 | 10,409 | 8,292 | 73,993 | 1,276 | 5,678 | 99 | 1,939 | 90 |
| Kyaukpyu | 37,264 | 7,657 | 3,807 | 23,314 | 214 | 1,648 | 47 | 554 | 23 |
| Mannaung | 14,735 | 997 | 1,505 | 10,980 | 104 | 910 | 8 | 229 | 2 |
| Yanbye | 22,418 | 517 | 2,841 | 17,810 | 86 | 951 | 10 | 195 | 8 |
| An | 27,359 | 1,238 | 139 | 21,889 | 872 | 2,169 | 34 | 961 | 57 |

| | | | | Sou | ırce of lighti | ng | | | |
|--------------------|--------|-------------|----------|--------|----------------|---------------------|----------------------|-------------------------|-------|
| | Total | Electricity | Kerosene | Candle | Battery | Generator (private) | Water mill (private) | Solar system/ energy | Other |
| THANDWE | 83,593 | 12,567 | 2,577 | 47,440 | 3,139 | 14,724 | 193 | 2,649 | 304 |
| Thandwe | 31,075 | 6,259 | 233 | 16,415 | 700 | 6,496 | 61 | 850 | 61 |
| Taungup | 25,239 | 3,403 | 93 | 15,296 | 352 | 4,803 | 107 | 988 | 197 |
| Gwa | 11,245 | 1,270 | 1,677 | 4,021 | 1,790 | 2,098 | 12 | 339 | 38 |
| Maei(Sub-Tsp) | 9,953 | 808 | 18 | 7,955 | 73 | 846 | 8 | 241 | 4 |
| Kyeintali(Sub-Tsp) | 6,081 | 827 | 556 | 3,753 | 224 | 481 | 5 | 231 | 4 |

Table J-2: Conventional households by source of water for drinking

| | | | | | Source of o | drinking w | ater | | | | |
|------------------------|---------|---------------------|------------------------|--------------------------|----------------------------|--------------------|----------------------------|-------------------------|------------------------------------|------------------|-------|
| | Total | Tap water/ Piped | Tube well, borehole | Protected well/Spring | Unprotected well/Spring | Pool/Pond/ Lake | River/ Stream/ Canal | Waterfall/ Rainwater | Bottled water/Water purifier | Tanker/ Truck | Other |
| RAKHINE | 459,772 | 22,749 | 15,832 | 131,381 | 25,392 | 231,119 | 17,960 | 8,484 | 3,545 | 204 | 3,106 |
| SITTWAY | 109,256 | 9,124 | 5,554 | 14,013 | 3,497 | 71,757 | 703 | 2,229 | 1,565 | 117 | 697 |
| Sittway | 29,036 | 8,277 | 5,366 | 7,045 | 539 | 5,701 | 3 | 2 | 1,551 | 117 | 435 |
| Ponnagyun | 25,335 | 308 | 20 | 1,536 | 1,300 | 21,010 | 474 | 532 | 6 | - | 149 |
| Pauktaw | 30,544 | 266 | 126 | 1,602 | 823 | 25,920 | 165 | 1,596 | 5 | - | 41 |
| Yathedaung | 24,341 | 273 | 42 | 3,830 | 835 | 19,126 | 61 | 99 | 3 | - | 72 |
| MYAUK U | 145,987 | 5,109 | 885 | 17,399 | 7,202 | 106,468 | 6,112 | 2,615 | 149 | 8 | 40 |
| Myauk U | 41,525 | 1,717 | 525 | 3,285 | 892 | 32,361 | 2,678 | 21 | 11 | 5 | 30 |
| Kyauktaw | 36,495 | 579 | 238 | 1,737 | 2,111 | 28,710 | 2,667 | 426 | 24 | 1 | 2 |
| Minbya | 36,628 | 377 | 104 | 2,233 | 1,820 | 30,384 | 376 | 1,324 | 8 | 1 | 1 |
| Myebon | 31,339 | 2,436 | 18 | 10,144 | 2,379 | 15,013 | 391 | 844 | 106 | 1 | 7 |
| MAUNGTAW | 19,160 | 509 | 3,842 | 3,922 | 1,125 | 4,665 | 3,067 | 1,372 | 572 | 2 | 84 |
| Maungtaw | 7,390 | 353 | 2,416 | 1,753 | 309 | 1,217 | 1,050 | 141 | 127 | 1 | 23 |
| Buthidaung | 11,264 | 154 | 1,277 | 2,073 | 749 | 3,337 | 1,945 | 1,223 | 445 | 1 | 60 |
| Taungpyoletwe(Sub-TSP) | 506 | 2 | 149 | 96 | 67 | 111 | 72 | 8 | - | - | 1 |
| KYAUKPYU | 101,776 | 3,180 | 1,421 | 40,138 | 8,140 | 41,646 | 4,445 | 1,144 | 885 | 3 | 774 |
| Kyaukpyu | 37,264 | 744 | 1,123 | 10,816 | 1,119 | 21,644 | 368 | 377 | 794 | 3 | 276 |
| Mannaung | 14,735 | 6 | 29 | 10,388 | 1,251 | 2,157 | 409 | 1 | 9 | - | 485 |
| Yanbye | 22,418 | 1,098 | 40 | 9,300 | 521 | 11,038 | 407 | 1 | 4 | - | 9 |
| An | 27,359 | 1,332 | 229 | 9,634 | 5,249 | 6,807 | 3,261 | 765 | 78 | - | 4 |

| | | Source of drinking water | | | | | | | | | | | |
|--------------------|--------|--------------------------|------------------------|--------------------------|-------------------------|--------------------|----------------------------|-------------------------|------------------------------------|------------------|-------|--|--|
| | Total | Tap water/ Piped | Tube well, borehole | Protected well/Spring | Unprotected well/Spring | Pool/Pond/ Lake | River/ Stream/ Canal | Waterfall/ Rainwater | Bottled water/Water purifier | Tanker/ Truck | Other | | |
| THANDWE | 83,593 | 4,827 | 4,130 | 55,909 | 5,428 | 6,583 | 3,633 | 1,124 | 374 | 74 | 1,511 | | |
| Thandwe | 31,075 | 3,860 | 1,679 | 21,588 | 946 | 1,272 | 1,036 | 369 | 170 | 74 | 81 | | |
| Taungup | 25,239 | 778 | 1,760 | 16,235 | 1,538 | 2,712 | 1,257 | 648 | 196 | - | 115 | | |
| Gwa | 11,245 | 93 | 112 | 7,987 | 1,776 | 62 | 338 | 76 | 8 | - | 793 | | |
| Maei(Sub-Tsp) | 9,953 | 5 | 534 | 5,483 | 683 | 2,537 | 697 | 14 | - | - | - | | |
| Kyeintali(Sub-Tsp) | 6,081 | 91 | 45 | 4,616 | 485 | - | 305 | 17 | - | - | 522 | | |

Table J-3: Conventional households by source of water for non-drinking use

| | | | | So | urce of no | n-drinking | water | | | | |
|------------------------|---------|---------------------|------------------------|--------------------------|----------------------------|--------------------|----------------------------|--------------------------|------------------------------------|------------------|-------|
| | Total | Tap water/ Piped | Tube well, borehole | Protected well/Spring | Unprotected well/Spring | Pool/Pond/ Lake | River/ Stream/ Canal | Waterfall/ Rain water | Bottled water/Water purifier | Tanker/ Truck | Other |
| RAKHINE | 459,772 | 27,979 | 20,213 | 114,384 | 25,496 | 229,001 | 31,059 | 8,303 | 72 | 156 | 3,109 |
| SITTWAY | 109,256 | 9,371 | 8,254 | 14,248 | 3,507 | 69,986 | 1,117 | 2,209 | 41 | 1 | 522 |
| Sittway | 29,036 | 8,283 | 7,909 | 6,755 | 672 | 4,950 | 9 | 3 | 38 | 1 | 416 |
| Ponnagyun | 25,335 | 523 | 63 | 1,196 | 1,112 | 20,919 | 879 | 643 | - | - | - |
| Pauktaw | 30,544 | 266 | 162 | 1,663 | 805 | 26,015 | 165 | 1,433 | 2 | - | 33 |
| Yathedaung | 24,341 | 299 | 120 | 4,634 | 918 | 18,102 | 64 | 130 | 1 | - | 73 |
| MYAUK U | 145,987 | 6,061 | 921 | 12,926 | 5,651 | 102,169 | 15,929 | 2,293 | 4 | 5 | 28 |
| Myauk U | 41,525 | 1,697 | 564 | 2,361 | 761 | 32,332 | 3,766 | 22 | - | 5 | 17 |
| Kyauktaw | 36,495 | 1,428 | 44 | 504 | 573 | 24,224 | 9,315 | 405 | - | - | 2 |
| Minbya | 36,628 | 554 | 163 | 902 | 1,651 | 29,826 | 2,452 | 1,077 | 1 | - | 2 |
| Myebon | 31,339 | 2,382 | 150 | 9,159 | 2,666 | 15,787 | 396 | 789 | 3 | - | 7 |
| MAUNGTAW | 19,160 | 920 | 4,119 | 2,732 | 944 | 5,080 | 3,861 | 1,306 | 7 | - | 191 |
| Maungtaw | 7,390 | 520 | 2,298 | 1,430 | 368 | 1,416 | 1,188 | 143 | 4 | - | 23 |
| Buthidaung | 11,264 | 399 | 1,678 | 1,213 | 526 | 3,571 | 2,552 | 1,155 | 3 | - | 167 |
| Taungpyoletwe(Sub-TSP) | 506 | 1 | 143 | 89 | 50 | 93 | 121 | 8 | - | - | 1 |
| KYAUKPYU | 101,776 | 3,581 | 2,015 | 35,120 | 8,456 | 44,629 | 6,094 | 1,130 | 10 | 2 | 739 |
| Kyaukpyu | 37,264 | 995 | 1,800 | 10,391 | 1,204 | 21,932 | 349 | 353 | 8 | 1 | 231 |
| Mannaung | 14,735 | 9 | 30 | 9,753 | 1,267 | 2,770 | 412 | 1 | - | - | 493 |
| Yanbye | 22,418 | 980 | 47 | 7,434 | 746 | 12,615 | 585 | 2 | - | - | 9 |
| An | 27,359 | 1,597 | 138 | 7,542 | 5,239 | 7,312 | 4,748 | 774 | 2 | 1 | 6 |

| | | Source of non-drinking water | | | | | | | | | | | |
|--------------------|--------|------------------------------|------------------------|--------------------------|----------------------------|--------------------|----------------------------|--------------------------|------------------------------------|------------------|-------|--|--|
| | Total | Tap water/ Piped | Tube well, borehole | Protected well/Spring | Unprotected well/Spring | Pool/Pond/ Lake | River/ Stream/ Canal | Waterfall/ Rain water | Bottled water/Water purifier | Tanker/ Truck | Other | | |
| THANDWE | 83,593 | 8,046 | 4,904 | 49,358 | 6,938 | 7,137 | 4,058 | 1,365 | 10 | 148 | 1,629 | | |
| Thandwe | 31,075 | 5,330 | 1,960 | 18,604 | 1,635 | 1,460 | 1,360 | 494 | 6 | 139 | 87 | | |
| Taungup | 25,239 | 2,455 | 2,123 | 14,069 | 1,664 | 2,696 | 1,326 | 777 | 4 | 9 | 116 | | |
| Gwa | 11,245 | 153 | 131 | 7,323 | 2,252 | 56 | 345 | 76 | - | - | 909 | | |
| Maei(Sub-Tsp) | 9,953 | 11 | 644 | 4,836 | 815 | 2,924 | 721 | 1 | - | - | 1 | | |
| Kyeintali(Sub-Tsp) | 6,081 | 97 | 46 | 4,526 | 572 | 1 | 306 | 17 | - | - | 516 | | |

Table J-4: Conventional households by main type of cooking fuel

| | | | | Ту | pe of cook | ing fuel | | | | |
|------------------------|---------|-------------|-----|----------|------------|----------|----------|-------|-----------------|-------|
| | Total | Electricity | LPG | Kerosene | BioGas | Firewood | Charcoal | Coal | Straw/ Grass | Other |
| RAKHINE | 459,772 | 6,211 | 84 | 4,661 | 167 | 408,558 | 35,374 | 1,481 | 357 | 2,879 |
| SITTWAY | 109,256 | 1,027 | 47 | 1,854 | 53 | 88,634 | 15,824 | 720 | 111 | 986 |
| Sittway | 29,036 | 881 | 42 | 203 | 28 | 14,016 | 13,125 | 579 | 4 | 158 |
| Ponnagyun | 25,335 | 31 | 1 | 218 | 9 | 24,069 | 761 | 17 | 18 | 211 |
| Pauktaw | 30,544 | 66 | 3 | 997 | 11 | 28,242 | 1,046 | 38 | 17 | 124 |
| Yathedaung | 24,341 | 49 | 1 | 436 | 5 | 22,307 | 892 | 86 | 72 | 493 |
| MYAUK U | 145,987 | 398 | 8 | 1,233 | 56 | 137,935 | 4,268 | 254 | 218 | 1,617 |
| Myauk U | 41,525 | 135 | 2 | 312 | 14 | 39,345 | 846 | 24 | 22 | 825 |
| Kyauktaw | 36,495 | 159 | - | 345 | 17 | 33,953 | 1,044 | 154 | 193 | 630 |
| Minbya | 36,628 | 57 | 5 | 513 | 10 | 34,515 | 1,334 | 56 | 3 | 135 |
| Myebon | 31,339 | 47 | 1 | 63 | 15 | 30,122 | 1,044 | 20 | - | 27 |
| MAUNGTAW | 19,160 | 148 | 6 | 424 | 2 | 16,156 | 2,149 | 183 | 24 | 68 |
| Maungtaw | 7,390 | 60 | 2 | 155 | 1 | 5,787 | 1,235 | 82 | 23 | 45 |
| Buthidaung | 11,264 | 87 | 4 | 247 | 1 | 9,910 | 892 | 100 | 1 | 22 |
| Taungpyoletwe(Sub-TSP) | 506 | 1 | - | 22 | - | 459 | 22 | 1 | - | 1 |
| KYAUKPYU | 101,776 | 4,208 | 11 | 1,033 | 26 | 93,577 | 2,766 | 97 | 1 | 57 |
| Kyaukpyu | 37,264 | 4,094 | 2 | 409 | 8 | 31,807 | 880 | 29 | 1 | 34 |
| Mannaung | 14,735 | 22 | 1 | 107 | 3 | 14,293 | 292 | 8 | - | 9 |
| Yanbye | 22,418 | 25 | 2 | 291 | 7 | 21,884 | 195 | 8 | = | 6 |
| An | 27,359 | 67 | 6 | 226 | 8 | 25,593 | 1,399 | 52 | - | 8 |

| | | | | Ту | pe of cook | ing fuel | | | | |
|--------------------|--------|-------------|-----|----------|------------|----------|----------|------|-----------------|-------|
| | Total | Electricity | LPG | Kerosene | BioGas | Firewood | Charcoal | Coal | Straw/ Grass | Other |
| THANDWE | 83,593 | 430 | 12 | 117 | 30 | 72,256 | 10,367 | 227 | 3 | 151 |
| Thandwe | 31,075 | 244 | 7 | 28 | 16 | 24,946 | 5,647 | 108 | 3 | 76 |
| Taungup | 25,239 | 101 | 3 | 27 | 5 | 21,706 | 3,305 | 55 | - | 37 |
| Gwa | 11,245 | 60 | 1 | 22 | 7 | 10,232 | 872 | 26 | - | 25 |
| Maei(Sub-Tsp) | 9,953 | 10 | - | 12 | 2 | 9,579 | 308 | 32 | - | 10 |
| Kyeintali(Sub-Tsp) | 6,081 | 15 | 1 | 28 | - | 5,793 | 235 | 6 | - | 3 |

Table J-5: Conventional households by availability of communication and related amenities

| | Conventional households | Radio | Television | Landline phone | Mobile phone | Computer | Internet at home | % with none of the items | % with all of the items |
|------------------------|-------------------------|---------|------------|----------------|--------------|----------|------------------|--------------------------|-------------------------|
| RAKHINE | 459,772 | 142,217 | 101,646 | 12,886 | 72,837 | 5,746 | 10,135 | 55.2 | 0.2 |
| SITTWAY | 109,256 | 30,877 | 25,275 | 3,610 | 21,018 | 2,041 | 3,326 | 56.9 | 0.3 |
| Sittway | 29,036 | 9,556 | 13,522 | 1,500 | 12,905 | 1,608 | 2,716 | 36.2 | 0.9 |
| Ponnagyun | 25,335 | 6,581 | 3,673 | 521 | 2,149 | 108 | 153 | 64.9 | - |
| Pauktaw | 30,544 | 7,341 | 4,080 | 595 | 2,285 | 100 | 180 | 67.7 | - |
| Yathedaung | 24,341 | 7,399 | 4,000 | 994 | 3,679 | 225 | 277 | 59.6 | 0.2 |
| MYAUK U | 145,987 | 41,097 | 25,076 | 3,291 | 14,814 | 1,170 | 1,831 | 62.2 | 0.1 |
| Myauk U | 41,525 | 11,303 | 7,258 | 1,004 | 4,070 | 343 | 481 | 62.4 | 0.1 |
| Kyauktaw | 36,495 | 11,255 | 6,813 | 975 | 4,977 | 355 | 584 | 59.4 | 0.2 |
| Minbya | 36,628 | 8,927 | 5,709 | 743 | 3,271 | 253 | 408 | 66.9 | 0.1 |
| Myebon | 31,339 | 9,612 | 5,296 | 569 | 2,496 | 219 | 358 | 59.5 | 0.1 |
| MAUNGTAW | 19,160 | 5,193 | 4,901 | 535 | 5,115 | 497 | 759 | 54.0 | 0.2 |
| Maungtaw | 7,390 | 2,038 | 2,180 | 269 | 2,508 | 294 | 356 | 50.4 | 0.4 |
| Buthidaung | 11,264 | 3,097 | 2,655 | 259 | 2,578 | 199 | 398 | 55.3 | 0.1 |
| Taungpyoletwe(Sub-TSP) | 506 | 58 | 66 | 7 | 29 | 4 | 5 | 78.9 | - |
| KYAUKPYU | 101,776 | 28,686 | 19,618 | 2,370 | 14,258 | 923 | 891 | 58.1 | 0.1 |
| Kyaukpyu | 37,264 | 9,487 | 9,301 | 930 | 5,937 | 466 | 392 | 56.9 | 0.1 |
| Mannaung | 14,735 | 5,446 | 2,868 | 331 | 2,405 | 117 | 127 | 50.3 | - |
| Yanbye | 22,418 | 6,745 | 1,705 | 233 | 1,979 | 108 | 173 | 64.3 | - |
| An | 27,359 | 7,008 | 5,744 | 876 | 3,937 | 232 | 199 | 58.6 | 0.1 |

| | Conventional households | Radio | Television | Landline phone | Mobile phone | Computer | Internet at home | % with none of the items | % with all of the items |
|--------------------|-------------------------|--------|------------|----------------|-----------------|----------|------------------|--------------------------|-------------------------|
| THANDWE | 83,593 | 36,364 | 26,776 | 3,080 | 17,632 | 1,115 | 3,328 | 37.4 | 0.2 |
| Thandwe | 31,075 | 14,890 | 11,746 | 1,223 | 8,705 | 544 | 1,910 | 30.7 | 0.2 |
| Taungup | 25,239 | 10,021 | 7,600 | 916 | 5,768 | 329 | 835 | 39.5 | 0.2 |
| Gwa | 11,245 | 4,656 | 3,527 | 302 | 1,885 | 129 | 325 | 39.8 | 0.1 |
| Maei(Sub-Tsp) | 9,953 | 3,696 | 2,144 | 321 | 333 | 38 | 16 | 51.4 | - |
| Kyeintali(Sub-Tsp) | 6,081 | 3,101 | 1,759 | 318 | 941 | 75 | 242 | 35.9 | 0.4 |

Table J-6: Conventional households by availability of transportation items

| | Conventional households | Car/Truck/ Van | Motorcycle/ Moped | Bicycle | 4-Wheel tractor | Canoe/ Boat | Motor boat | Cart (bullock) |
|------------------------|-------------------------|-------------------|----------------------|---------|-----------------|----------------|---------------|----------------|
| RAKHINE | 459,772 | 2,415 | 54,507 | 68,373 | 2,825 | 17,180 | 25,083 | 74,563 |
| SITTWAY | 109,256 | 605 | 10,088 | 14,324 | 395 | 4,611 | 4,195 | 12,334 |
| Sittway | 29,036 | 544 | 8,162 | 11,218 | 181 | 505 | 400 | 1,371 |
| Ponnagyun | 25,335 | 17 | 768 | 1,286 | 96 | 1,304 | 719 | 2,603 |
| Pauktaw | 30,544 | 20 | 343 | 505 | 34 | 1,649 | 2,380 | 4,129 |
| Yathedaung | 24,341 | 24 | 815 | 1,315 | 84 | 1,153 | 696 | 4,231 |
| MYAUK U | 145,987 | 344 | 9,728 | 15,321 | 1,079 | 6,534 | 9,593 | 18,474 |
| Myauk U | 41,525 | 119 | 3,470 | 5,407 | 338 | 2,202 | 2,750 | 5,291 |
| Kyauktaw | 36,495 | 106 | 3,123 | 5,374 | 560 | 688 | 714 | 7,312 |
| Minbya | 36,628 | 86 | 1,832 | 2,876 | 90 | 1,303 | 1,639 | 3,453 |
| Myebon | 31,339 | 33 | 1,303 | 1,664 | 91 | 2,341 | 4,490 | 2,418 |
| MAUNGTAW | 19,160 | 158 | 2,596 | 2,927 | 84 | 149 | 145 | 1,552 |
| Maungtaw | 7,390 | 106 | 1,472 | 1,405 | 56 | 40 | 17 | 517 |
| Buthidaung | 11,264 | 50 | 1,089 | 1,500 | 26 | 105 | 128 | 999 |
| Taungpyoletwe(Sub-TSP) | 506 | 2 | 35 | 22 | 2 | 4 | - | 36 |
| KYAUKPYU | 101,776 | 505 | 13,456 | 9,813 | 668 | 2,870 | 5,687 | 19,787 |
| Kyaukpyu | 37,264 | 211 | 4,671 | 4,471 | 306 | 1,341 | 2,393 | 6,817 |
| Mannaung | 14,735 | 76 | 2,856 | 2,225 | 143 | 49 | 462 | 3,482 |
| Yanbye | 22,418 | 63 | 2,080 | 1,736 | 89 | 648 | 1,151 | 4,030 |
| An | 27,359 | 155 | 3,849 | 1,381 | 130 | 832 | 1,681 | 5,458 |

| | Conventional households | Car/Truck/ Van | Motorcycle/ Moped | Bicycle | 4-Wheel tractor | Canoe/ Boat | Motor boat | Cart (bullock) |
|--------------------|-------------------------|-------------------|----------------------|---------|-----------------|----------------|---------------|----------------|
| THANDWE | 83,593 | 803 | 18,639 | 25,988 | 599 | 3,016 | 5,463 | 22,416 |
| Thandwe | 31,075 | 433 | 8,522 | 11,492 | 207 | 681 | 1,415 | 8,444 |
| Taungup | 25,239 | 215 | 4,762 | 7,459 | 162 | 1,138 | 2,106 | 6,679 |
| Gwa | 11,245 | 96 | 2,875 | 3,894 | 136 | 470 | 715 | 2,308 |
| Maei(Sub-Tsp) | 9,953 | 19 | 1,026 | 1,055 | 26 | 533 | 999 | 2,685 |
| Kyeintali(Sub-Tsp) | 6,081 | 40 | 1,454 | 2,088 | 68 | 194 | 228 | 2,300 |

Annex 1: Questionnaire

| | THE REI OBEIO OF THE | Questionnaire number of for this household |
|------------|--|---|
| | UNION OF MYANMAR | HOUSEHOLD IDENTIFICATION |
| | MINISTRY OF IMMIGRATION AND POPULATION | State/Region District Township/SubTownship Ward/Village Tract Urban or Rural (Block No.) Household No. |
| • | 2014 POPULATION AND HOUSING CENSUS | 0 0 0 0 0 0 0 0 0 0 0 0 0 0 0 0 0 0 0 |
| | Main Questionnaire INSTRUCTIONS FOR COMPLETION | |
| ı | USE 2B BLACK PENCIL ONLY. Write then shade like this: | 2 2 2 2 2 2 2 2 2 2 2 2 2 2 2 2 2 2 2 |
| | | 3 3 3 5 3 5 3 5 3 5 3 5 3 5 3 5 3 5 3 5 3 6 3 7 3 8 4 8 4 8 5 8 5 8 5 8 5 8 6 8 7 8 8 8 </th |
| | | |
| | Write numbers like this: | $ \begin{array}{ c c c c c c c c c c c c c c c c c c c$ |
| | 1234567890 | |
| | | OR ALL MEMBERS OF THE HOUSEHOLD |
| | March 2014 in this household. Make sure to | 9. Does (Name) have any difficulty? 98, write 1. Seeing, even if wearing glasses Codes |
| | Do Definition between the persons, disabled persons and visitors) Nonty Persons MHO SPENT THE CENSUS NIGHT IN THIS HOUSEHOLD Sponse S | ## Nears ## Nears ## Nears ## Near |
| | 0 2 3 4 5 6 7 8 2 0 11 0 2 | |
| | 2 123335278200 12 | |
| | 3 0 2 3 4 5 6 7 8 9 0 0 0 0 2 | 023350000000000000000000000000000000000 |
| 0 | 3 3 3 3 3 5 5 7 8 9 10 10 3 2 | |
| DBC Dat | S 0 2 3 4 5 6 7 8 2 D D 0 2 2 | |
| Convicos | 3 3 3 3 5 5 7 8 2 10 10 3 2 | |
| · I imitod | 2 12345678900 12 | |
| 2013/JO03 | 8 1 2 3 3 5 6 7 8 2 10 10 1 2 | |

CONFIDENTIALITY:

We assure that the personal information collected in this interview is confidential and will not be disclosed in any way.



12345678(90)



12345678(90)

| vices | | | 505 | | TELEBOR OF THE | | - LIOL D | | | | | 40554 | ND ABOVE | 1.05 40 400 40005 |
|-----------------------|---------------|---|------------------------|----------------|-----------------------------|----------------|----------------------|--|-----------------------------|----------------|------------------|--|---|---|
| Limited | | IDENTITY CARD | FUR | ALL IV | MEMBERS OF THE | | EHOLD GRATION | | | | | | ND ABOVE CATION | AGE 10 AND ABOVE LABOUR FORCE |
| d [20 | | 10. Type of identity card | Place of Birth | h | Place of Usual Resid | | 15. Duration in | 16 Reason for | Place of Previous U | cual | 19. Can | | 21. What is the highest | Activity Status |
| [2013]/O03130813/IFQO | | io. Type of tuority out u | | 12. | 13. Township | 14. | place of usual | movement to this | Residence | Suai | (Name) read | currently | education grade/level (Name) | 22. What was (Name's) activity |
| 031: | | | | Urban | If here write "000", if not | Urban | residence (in years) | township (usual residence) | 17. Township | 18. | and write in | | completed? | status during the last 12 months? |
| 3081 | | | if not write Township | or | write Township code | or | If less than 1 | residence) | If here write "000", if not | Urban | any language? | ously attended or never | | (April 2013 - March 2014) If options 6 to 11 skip to Q25 |
| 3/IF(| | e) rd, | code | Rural | | Rural | vear write "00" | | write Township code | or | languago. | attended | None - 00 | If options 6 to 11 skip to U25 |
| ŏ | | (plu d (g) d ca | | | | | ĺ | aut | | Rural | | school/ | Grade - 01-11 | |
| ı | | Card (Card)) | | | | | | yme | | | | college? | College - 12 | _ |
| 1 | | olink) olip (ship three of (w fFR(| | | | | | oldu | | | | | Vocational training - 13 | elso |
| 1 1 | | ens) ilizen ard (r wo car car abo | | | | | | or er | | | | | Undergraduate diploma - 14 Graduate - 15 | iy pe |
| 1 1 | | / Ca Citiz On No Citiz No Citi No Citii No Citi No Citii No Citii No Citii No Citii No Citii No Citii | | | | | | ch f | | | | _ | Postgraduate diploma - 16 | Org. |
| | | utiny tiny rutin ratio ratio ort cum yea | | | | | | seal | | | | ding | Masters Degree - 17 | ernr ernr oorke ork nit k k |
| | Jper | Scru Scru Scru 1 Scru 1 Scru Bejss Sard Reç egist Responente | | | | | | nt/in mily ve | | | | atter | PhD - 18 | (Gov (Gov Sk we wor retir |
| | M | aship ate illsec al Ro n rary n Re oelov | | | | | | /mel jon ye ed fa ed fa | | | | tly a usly atter | Other - 19 | yee yee yer ccountin t worl t see te st nold nold |
| | Serial Number | Citizenship Scrutiny Card (pink) Associate Scrutiny Clizanship Card (bl Naturalised Scrutiny Citizenship Card (National Registration Card (three fold or green for men, plink for women) Religious Card Temporary Registration Card (white) Foreign Registration Card (FRC) Foreign Passport None of the documents above Child below 10 years | | Urban Rural | | Urban Rural | | Employment/in search for employment Education Marriage Followed family Conflict Did not move Other | | Urban Rural | ν . | Currently attending Previously attended Never attended | | Employee (Government) Employee (Private, Org) Employer Own account worke Sought work Did not seek work Full time student lime student Household work Pensioner, retired, elderiy III, disabled |
| 1 | S | Citizenship Scrutiny Card (pink) Associale Scrutiny Citizenship Card (plue) Naturalised Scrutiny Citizenship Card (green) National Registration Card (three fold card, green for men, pink for women) Religious Card Temporay Registration Card (white) Foreign Registration Card (FRC) Foreign Passport None of the documents above Child below 10 years | Enter code from manual | 그전 | Enter code from manual | 크전 | | Q Q Q Q Q Q Q | Enter code from manual | 그전 | Yes | 3 £ ž | | Employee (Government) Employee (Private, Org) Employer Own account worker Own account worker Contributing family worker Sought work Did not seek work Full time student Household work Pensioner, retired, elderly person III, disabled |
| 1 | 1 | 1234 5678210 | | 1 2 | | 1 2 | | 1 2 3 4 5 6 7 | | 1 2 | 1 2 | 123 | | 1 2 3 4 5 6 7 8 2 10 11 12 |
| 1 | | | | | | | | | | | | | | |
| 1 | | | | | | | | | | | | | | |
| 1 | 2 | 1234 5678910 | | 1 2 | | 1 2 | | 1 2 3 4 5 6 7 | | 1 2 | 12 | 1 2 3 | | 1 2 3 4 5 6 7 8 9 10 11 12 |
| 1 1 | | | | | | | | | | | | | | |
| 1 1 | | | | | | | | | | | | | | |
| | 3 | 1234 5678210 | | 1 2 | | 1 2 | | 1 2 3 4 5 6 7 | | 1 2 | 12 | 1 2 3 | | 1 2 3 4 5 6 7 8 2 10 11 12 |
| 1 1 | | | | | | | | | | | | | | |
| l . I | | | | | | | | | | | | | | |
| ! | 4 | 1 2 3 4 5 6 7 8 9 10 | | 1 2 | | 1 2 | | 1 2 3 4 5 6 7 | | 1 2 | 1 2 | 1 2 3 | | 1 2 3 4 5 6 7 8 9 10 11 12 |
| ' | | | | | | | | | | | | | | |
| | | | | | | | | | | п п | | | | |
| l . I | 5 | 1234 5678210 | | 1 2 | | 1 2 | | 1 2 3 4 5 6 7 | | 1 2 | 1 2 | 1 2 3 | | 1 2 3 4 5 6 7 8 9 10 17 12 |
| ' | | | | | | | | | | | | | | |
| 1 1 | - | | | | | | | | | | | | | |
| 1 1 | 6 | 1 2 3 4 5 6 7 8 9 10 | | 1 2 | | 1 2 | | 1 2 3 4 5 6 7 | | 1 2 | 1 2 | 1 2 3 | | 1 2 3 4 5 6 7 8 9 10 11 12 |
| ١. ا | | | | | | | | | | | | | | |
| : | - | | | 2.2 | | 2.2 | | | | 0.0 | 9.0 | 2 2 2 | | |
| • | 2 | 1234 5678910 | | 1 2 | | 1 2 | | 1 2 3 4 5 6 7 | | 1 2 | 12 | 1 2 3 | | 1 2 3 4 5 6 7 8 2 10 11 12 |
| | | | | | | | | | | | | | | |
| | | | | 7.7 | | 2.2 | | 2 2 2 2 2 2 2 2 | | 7 7 | 2.2 | 7 7 7 | | 22272722222 |
| | 8 | 1234 5678910 | | 1 2 | | 1 2 | | 1234567 | | 1 2 | 12 | 123 | | 1 2 3 4 5 6 7 8 9 10 11 12 |
| | | | | | | | | | | | | | | |
| ! ! | | | | | | | | | | | | | | |

| LIST OF FO | DRMER HOUSEHOLD MEMBERS LIVING ABRO | AD | SUMMARY COUNT |
|---|---|--|--|
| 40. Number of former household members living abroad | | | MALE FEMALE TOTAL |
| Name of former household member living abroad Section 1. Section | Relationship to head of household (current) Soundandher-in-law (current) Soundandher-in-law (current) Relative Other Kerative (current) Non Relative Other Kerative (current) Non Relative (current) Remale (current) | Vear of Departure Country of residence Department of the property of the pro | [O] [-] [A] [A] [A] [A] [A] [A] [A] [A] [A] [A |
| 3 | 2335678200 32 | 3 2 3 3 3 5 7 8 9 1 2 3 3 3 5 7 8 9 1 2 3 3 5 7 8 9 | ENUMERATOR |
| \$ \$ \$ \$ \$ \$ \$ \$ \$ \$ \$ \$ \$ \$ \$ \$ \$ \$ \$ | 2 3 4 5 6 7 8 2 10 11 | 123338382 | Signature Name Date |
| DEATHS IN | THE HOUSEHOLD DURING THE LAST 12 MON | THS | SUPERVISOR Signature |
| <u> </u> | <u> </u> | FFWW FC AOFD (F 10 | Name Date |
| | deceased Male or If age is unknown, estimate age using | Did the death occur during? pregnancy? delivery? the first 6 weeks after delivery? | IF MORE THAN ONE QUESTIONNAIRE IS |
| 3 3 4 | Male 1 Female 2 Male 1 Female 2 Male 1 Female 2 Male 1 Female 2 | Yes 1 Yes 1 Yes 1 No 2 No 2 No 2 Yes 1 Yes 1 Yes 1 No 2 No 2 No 2 Yes 1 Yes 1 Yes 1 No 2 No 2 No 2 No 2 No 2 No 2 | USED IN THE HOUSEHOLD, THEN SUMMARY COUNTS OF ALL MEMBERS MUST BE FILLED IN ON THE FIRST QUESTIONNAIRE USED |
| | 40. Number of former household members living abroad Name of former household member living abroad Page 1 | Name of former household members living abroad Relationship to head of household Completed age Sex (current) | Name of former household member living abroad Relationship to head of household Completed age (current) Relationship to head of household Completed age Relationship to head of household Completed age Relationship to head of household Relationship to he |

Annex 2: Definitions and Concepts

This section contains definitions of census terms and provides explanations which may be required to understand the census results. Most definitions contained here are based on the questions in the census questionnaires and the methodology applied in the various phases of the census process. The main concepts are detailed below.

Population: The population in this report corresponds to the de-facto population of Myanmar on Census Night (see below).

Census Enumeration: The process of visiting every household and interviewing the head of household or the most responsible member of a household in order to determine the number and characteristics of all persons and households in the country at a given time. The collection of this information is carried out through the completion of questionnaires for every conventional household and every institution.

Census Enumeration Area (EA): A Census Enumeration Area (EA) is a geographic unit down to the ward level in urban areas and the village tract level in rural areas, into which the whole country was divided for census purposes. For each EA an enumerator was deployed to undertake the enumeration within the census period. An EA contained on average 120 households.

Census Night: The night between the 29th and the 30th March 2014. Every person in Myanmar was enumerated where they spent the Census Night.

De-Facto Census: The *de-facto* census method enumerates persons at the place where they spend the Census Night. The census enumeration could also be carried out using a *De jure* approach where people are enumerated in their usual or legal place of residence. Although each approach has its own advantages and disadvantages, the *de facto* approach is easier to implement, it is closer to the reality of daily life and mitigates the possibility of omission and duplication. The 2014 MPHC was conducted based on the *de facto* approach.

Canvasser enumeration methods: There are two main methods of census enumeration, the canvasser and the householder approach. In the canvasser method, information for each individual or household is collected and recorded on the questionnaire by a pre-trained census enumerator. The householder method entails self-enumeration by each individual or household. Although the questionnaires are usually distributed, collected and checked by a census official, they can also be sent directly via mail or internet. The United Nations recommends that the canvasser method is more suitable for developing country populations or population groups who may find it difficult or who are unwilling to complete the census forms themselves. The canvasser method was used in the 2014 MPHC.

Structure: A structure is a building used for the purposes of residential, business, religious or any other activity. Only structures used for residential purposes were included in the 2014 MPHC. A structure can contain one or several housing units.

Housing Unit/Dwelling Unit: A housing unit is a place of abode or a residence occupied by one or more households. A housing unit must have a private entrance. As mentioned above, there can be one or several housing units within a structure.

Conventional Household: A conventional household includes one or more persons who are either related or unrelated and share living quarters (single quarter or compound) and meals. The household members would be eating food prepared from the same cooking pot. In most cases, there would be one person acknowledged by the household members as the head of the household.

Institutional Household: An institutional household is a unit where a group of people are living together but it is not a conventional household. Examples include: old-people's homes, orphanages, hospitals, boarding schools, hotels, hostels and guest houses, institutions for persons with disabilities, prisons, monasteries, convents, military and police barracks, and camps for workers.

Head of household: The head of a conventional household is the household member who makes key decisions and is recognised as head of the household by others. The head of household may be male or female. The person is not necessarily mainly responsible for earning the livelihood for the household. In the 2014 MPHC, if the head of household was not present on Census Night, the next most responsible member was reported as the *de facto* head.

Relationship to the Head of Household: Household members are defined by their relationship to the head of household (e.g. spouse, child, sister, brother).

Population Density: The population density relates to the number of persons in a given administrative area to the surface of the area, expressed in square kilometres (Km²). Areas covered by water are excluded from the calculation.

Rural area: Areas classified by the Department of General Administration (GAD) as village tracts. Generally these are areas with low population density and a land use which is predominantly agricultural.

Urban area: Areas classified by the GAD as wards. Generally these areas have an increased density of building structures, population and better infrastructural development.

Age: Number of years a person has lived at their last birthday in reference to the Census Night. When the age was not known, interviewers were trained to use other ways of establishing the age of the respondent, including calendars of events, conversion tables, etc. The interpretation of age information is given below:

- a. The 0 (less than 1) year olds are those whose age is less than one year.
- b. The 1 year olds are those aged 1 year or more but less than 2 years.
- c. The 0-4 year age group are those aged less than 5 years.
- d. The 5-9 year age group are those aged 5 years and more but less than 10 years.
- e. The group 90+ included those aged 90 years or older.

Marital Status: Status of the enumerated person in relation to the institution of marriage. The marital status was described by five categories: Single/never married, married, widowed, divorced/separated and renounced.

Disability: Disability is a situation where a person is at a greater risk than the general population of experiencing restrictions in performing routine activities (including activities of daily living) or participating in roles (such as work) if no supportive measures are offered. The difficulties covered in the 2014 census included:

- **a. Walking difficulty** (wheel chairs, crutches, limping, problems climbing steps);
- **b. Seeing difficulty** (low vision, blind);
- c. Hearing difficulty (partially or completely deaf);
- **d. Mental/Intellectual difficulty** (slow learning development making it hard to compete with their counterparts at school, other mental conditions).

Identity card: An identity card is a document used to verify aspects of a person's personal identity. There are several types of identity cards issued by the Government of Myanmar, and national passports in the case of foreigners.

Place of birth: This is the administrative township which was the usual place of residence of the mother at the time of the person's birth. In the case of a person born outside Myanmar, the place of birth is the country where the person was born.

Place of usual residence: This is the administrative township where a person has lived for more than 6 months in the last 12 months or where she/he intends to live for more than 6 of the next 12 months.

Place of previous residence: This is the administrative township where a person usually lived before moving to the current place of usual residence. In cases where a person has not moved, the place of current usual residence and previous usual residence are the same.

Duration of residence: The number of completed years a person has lived in the township where he/she has his/her place of usual residence. This is the number of years a person has been continuously in this place without migrating to other places for long periods.

Education

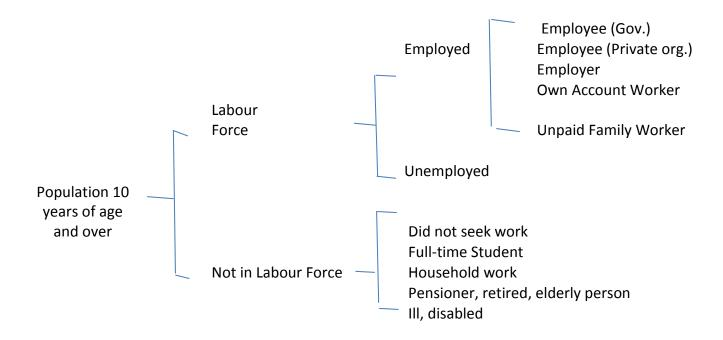
Education is the process by which people learn through instruction and teaching. The 2014 MPHC placed an emphasis on literacy skills, school attendance and educational attainment. The other categorisations used under education were:

Literacy: The ability to read and write in any language with reasonable understanding.

School attendance: The attendance at any regular educational institution or systematic instruction at any level of education during the last 12 months. This included schooling at pre-primary, primary, middle, high school and tertiary institutions of higher learning. The options were: (a) Currently attending; (b) Attended previously; (c) Never attended.

Educational Attainment: The highest grade/standard/diploma/degree completed within the most advanced level attended in the education system of the country where the education was received. It covered both public and private institutions accredited by government.

Labour Force Status: According to the type of usual economic activities during the 12 months before Census Night, all persons 10 years of age and over were classified as follows:



Labour Force: The Labour force is a general term covering "employed" and "unemployed" persons in the population.

Employed: "Employed" persons refer to those who did any work during the time of the week before the census date, or worked for more than 6 months in the 12 months before the census date for pay or profit, such as a wage, salary, allowance, business profit, etc. Also included in this category were persons working in family businesses, on a farm, in a store, in a private hospital etc., even though they were not paid any wages.

Unemployed: "Unemployed" persons refer to those who had no work but were able to work and actually seeking a job during the reference period, or at the time of the census enumeration.

Not in labour force: This category comprised persons who had no work and did not make any positive efforts to find a job during the 6 months before the census date or were unable to work. This included full time students, household work, elderly people, etc.

Employment Status: All employed persons were classified according to the economic activity status in the place where they worked during the last 12 months or if they worked in more than one place, where they worked most of the time. There were five employment categories:

- [1] Employee (Government): those employed and working for government including in state organisation institutions.
- [2] Employee (Private organisation): those employed and working for private employers or private organisations. All people in private companies, NGOs, international organisations, retail and wholesale enterprises fell under this category.
- [3] Employer: persons who during the reference period worked in their own business, which also employed one or more other persons.

- [4] Own account worker: self-employed persons who worked in their own business or worked in their own/family business for family gain and did not have any employees.
- [5] Unpaid family worker: persons who worked in a business, farm, trade or professional enterprise operated by a member of the household/family and received no pay.

Labour force participation rate: The labour force participation rate is the ratio between the labour force and the overall size of the total population of the same age range. This is an important indicator as it portrays the proportion of the population that is economically active.

Unemployment rate: The percentage of the total labour force that is unemployed but actively seeking employment and willing to work. These are people who are without work, looking for jobs and available for work.

Employment to population ratio: A statistical ratio that measures the proportion of the country's working-age population (ages 15 to 64) that is employed. The International Labour Organization (ILO) states that a person is considered employed if they have worked at least 1 hour in "gainful" employment in the most recent week.

Fertility: Fertility measures the average number of live births per women, according to their age and marital status. In the 2014 MPHC all ever married women aged 15 years and over were asked for information relating to all their live births.

Live Birth: A live birth is one where the infant shows one or more of the following signs of life immediately after birth: crying or similar sounds, movement of the limbs or any other parts of the body and/or any other tangible signs of life. The census was concerned only with children born alive. Also collected was information on the last live birth of ever married female respondents.

Sex ratio: The number of males for every 100 females in a population.

Total fertility rate (TFR): The average number of children that a woman would give birth to if all women lived to the end of their childbearing years and bore children according to the current schedule of agespecific fertility rates.

Age specific fertility rate (ASFR): The age-specific fertility rate measures the annual number of births to women of a specified age or age group per 1,000 women in that age group. Unless otherwise specified, the reference period for the age-specific fertility rates is the calendar year.

Dependency ratio: The total dependency ratio is the ratio of dependents (people younger than 15 years and older than 64) to the population of working-age (age 15-64). Data are shown as the proportion of dependents per 100 working-age population. Three different measures can be calculated: total dependency ratio, child dependency ratio and old age dependency ratio.

References

- 1. Provisional Results; Census Report Volume (1): 2014 Myanmar Population and Housing Census: Ministry of Immigration and Population, Union of Myanmar, August 2014
- 2. *The 1983 Population Census Report, Burma*: Immigration and Manpower Department. The Socialist Republic of the Union of Burma, Ministry of Home and Religious Affairs
- 3. The 1973 Population Census Report (Union) Myanmar version: Immigration and Manpower Department. The Socialist Republic of the Union of Burma, Ministry of Home and Religious Affairs
- 4. Overview of the Results of the 2010 Population Census; Population and Households of Japan, 2010: Statistics Bureau, Ministry of Internal Affairs and Communications, July 2013
- 5. Principles and Recommendations for Population and Housing Censuses, Series M No 67/Rev. 2; United Nations (2008)
- 6. Population, An Introduction to Concepts and Issues, Tenth Edition, San Diego State University; John R. Weeks (2008)
- 7. The Methods and Materials of Demography, Condensed Edition; Shyrock Henry S (1976).
- 8. Manual for the development of Statistical Information for Disability Programmes and Policies. Statistics Population Groups, No. 8. Sales No. E. 96.XVII.4, United Nations (1996)
- 9. Country Report on 2007 Fertility and Reproductive Health Survey, Department of Population, Ministry of Immigration and Population, Union of Myanmar
- 10. Step-by-Step Guide to the Estimation of Child Mortality; Department of International Economic and Social Affairs, Population Studies No. 107; United Nations New York 1990

The Main Results can be downloaded at:

www.dop.gov.mm or

http://myanmar.unfpa.org/census

